Exhibit 4

Current General Permit

Rev 0: 2023 SWMP Rev Date: 05/08/23 Rev By: EPW This Exhibit contains a copy of the current SPDES General Permit No. GP-0-20-001, as well as a copy of GP-0-15-003, which is included for reference.



NEW YORK STATE DEPARTMENT OF ENVIRONMENTAL CONSERVATION

SPDES GENERAL PERMIT FOR STORMWATER DISCHARGES

From

CONSTRUCTION ACTIVITY

Permit No. GP- 0-20-001

Issued Pursuant to Article 17, Titles 7, 8 and Article 70

of the Environmental Conservation Law

Effective Date: January 29, 2020 Expiration Date: January 28, 2025

John J. Ferguson

Chief Permit Administrator

Authorized Signature

Date

Address:

NYS DEC

Division of Environmental Permits

625 Broadway, 4th Floor Albany, N.Y. 12233-1750

PREFACE

Pursuant to Section 402 of the Clean Water Act ("CWA"), stormwater *discharges* from certain *construction activities* are unlawful unless they are authorized by a *National Pollutant Discharge Elimination System* ("NPDES") permit or by a state permit program. New York administers the approved State Pollutant Discharge Elimination System (SPDES) program with permits issued in accordance with the New York State Environmental Conservation Law (ECL) Article 17, Titles 7, 8 and Article 70.

An owner or operator of a construction activity that is eligible for coverage under this permit must obtain coverage prior to the commencement of construction activity. Activities that fit the definition of "construction activity", as defined under 40 CFR 122.26(b)(14)(x), (15)(i), and (15)(ii), constitute construction of a point source and therefore, pursuant to ECL section 17-0505 and 17-0701, the owner or operator must have coverage under a SPDES permit prior to commencing construction activity. The owner or operator cannot wait until there is an actual discharge from the construction site to obtain permit coverage.

*Note: The italicized words/phrases within this permit are defined in Appendix A.

NEW YORK STATE DEPARTMENT OF ENVIRONMENTAL CONSERVATION SPDES GENERAL PERMIT FOR STORMWATER DISCHARGES FROM CONSTRUCTION ACTIVITIES

Table of Contents

Part 1. I	PERMIT COVERAGE AND LIMITATIONS	1
A.	Permit Application	
B.	Effluent Limitations Applicable to Discharges from Construction Activities	1
C.	Post-construction Stormwater Management Practice Requirements	
D.	Maintaining Water Quality	8
E.	Eligibility Under This General Permit	9
F.	Activities Which Are Ineligible for Coverage Under This General Permit	9
Part II. I	PERMIT COVERAGE	12
A.	How to Obtain Coverage	12
B.	Notice of Intent (NOI) Submittal	13
C.	Permit Authorization	13
D.	General Requirements For Owners or Operators With Permit Coverage	15
E.	Permit Coverage for Discharges Authorized Under GP-0-15-002	17
F.	Change of Owner or Operator	
Part III.	STORMWATER POLLUTION PREVENTION PLAN (SWPPP)	18
A.	General SWPPP Requirements	18
B.	Required SWPPP Contents	20
C.	Required SWPPP Components by Project Type	24
Part IV.	INSPECTION AND MAINTENANCE REQUIREMENTS	
A.	General Construction Site Inspection and Maintenance Requirements	24
B.	Contractor Maintenance Inspection Requirements	
C.	Qualified Inspector Inspection Requirements	
Part V.	TERMINATION OF PERMIT COVERAGE	
A.	Termination of Permit Coverage	29
Part VI.	REPORTING AND RETENTION RECORDS	
A.	Record Retention	
B.	Addresses	
Part VII	. STANDARD PERMIT CONDITIONS	
A.	Duty to Comply	
B.	Continuation of the Expired General Permit	
C.	Enforcement	32
D.	Need to Halt or Reduce Activity Not a Defense	
E.	Duty to Mitigate	33
F.	Duty to Provide Information	33
G.	Other Information	
H.	Signatory Requirements	
l.	Property Rights	
J.	Severability	35

	K.	Requirement to Obtain Coverage Under an Alternative Permit	35
	L.	Proper Operation and Maintenance	
	M.	Inspection and Entry	
	N.	Permit Actions	
	Ο.	Definitions	37
	P.	Re-Opener Clause	37
	Q.	Penalties for Falsification of Forms and Reports	37
	R.	Other Permits	
APPENDIX A – Acronyms and Definitions			39
	Acro	nyms	39
	Defi	nitions	40
	APPENDIX B – Required SWPPP Components by Project Type		
		e 1	
	Table 2		
	APPE	NDIX C – Watersheds Requiring Enhanced Phosphorus Removal	52
		NDIX D – Watersheds with Lower Disturbance Threshold	
	APPE	NDIX E – 303(d) Segments Impaired by Construction Related Pollutant(s)	59
		NDIX F – List of NYS DEC Regional Offices	
		<u> </u>	

Part 1. PERMIT COVERAGE AND LIMITATIONS

A. Permit Application

This permit authorizes stormwater *discharges* to *surface waters of the State* from the following *construction activities* identified within 40 CFR Parts 122.26(b)(14)(x), 122.26(b)(15)(i) and 122.26(b)(15)(ii), provided all of the eligibility provisions of this permit are met:

- Construction activities involving soil disturbances of one (1) or more acres; including disturbances of less than one acre that are part of a larger common plan of development or sale that will ultimately disturb one or more acres of land; excluding routine maintenance activity that is performed to maintain the original line and grade, hydraulic capacity or original purpose of a facility;
- Construction activities involving soil disturbances of less than one (1) acre
 where the Department has determined that a SPDES permit is required for
 stormwater discharges based on the potential for contribution to a violation of a
 water quality standard or for significant contribution of pollutants to surface
 waters of the State.
- 3. Construction activities located in the watershed(s) identified in Appendix D that involve soil disturbances between five thousand (5,000) square feet and one (1) acre of land.

B. Effluent Limitations Applicable to Discharges from Construction Activities

Discharges authorized by this permit must achieve, at a minimum, the effluent limitations in Part I.B.1. (a) - (f) of this permit. These limitations represent the degree of effluent reduction attainable by the application of best practicable technology currently available.

1. Erosion and Sediment Control Requirements - The *owner or operator* must select, design, install, implement and maintain control measures to *minimize* the *discharge* of *pollutants* and prevent a violation of the *water quality standards*. The selection, design, installation, implementation, and maintenance of these control measures must meet the non-numeric effluent limitations in Part I.B.1.(a) – (f) of this permit and be in accordance with the New York State Standards and Specifications for Erosion and Sediment Control, dated November 2016, using sound engineering judgment. Where control measures are not designed in conformance with the design criteria included in the technical standard, the *owner or operator* must include in the *Stormwater Pollution Prevention Plan* ("SWPPP") the reason(s) for the

deviation or alternative design and provide information which demonstrates that the deviation or alternative design is *equivalent* to the technical standard.

- a. **Erosion and Sediment Controls.** Design, install and maintain effective erosion and sediment controls to *minimize* the *discharge* of *pollutants* and prevent a violation of the *water quality standards*. At a minimum, such controls must be designed, installed and maintained to:
 - (i) *Minimize* soil erosion through application of runoff control and soil stabilization control measure to *minimize pollutant discharges*;
 - (ii) Control stormwater *discharges*, including both peak flowrates and total stormwater volume, to *minimize* channel and *streambank* erosion and scour in the immediate vicinity of the *discharge* points;
 - (iii) Minimize the amount of soil exposed during construction activity;
 - (iv) Minimize the disturbance of steep slopes;
 - (v) *Minimize* sediment *discharges* from the site;
 - (vi) Provide and maintain *natural buffers* around surface waters, direct stormwater to vegetated areas and maximize stormwater infiltration to reduce *pollutant discharges*, unless *infeasible*;
 - (vii) Minimize soil compaction. Minimizing soil compaction is not required where the intended function of a specific area of the site dictates that it be compacted;
 - (viii) Unless *infeasible*, preserve a sufficient amount of topsoil to complete soil restoration and establish a uniform, dense vegetative cover; and
 - (ix) *Minimize* dust. On areas of exposed soil, *minimize* dust through the appropriate application of water or other dust suppression techniques to control the generation of pollutants that could be discharged from the site.
- b. **Soil Stabilization**. In areas where soil disturbance activity has temporarily or permanently ceased, the application of soil stabilization measures must be initiated by the end of the next business day and completed within fourteen (14) days from the date the current soil disturbance activity ceased. For construction sites that *directly discharge* to one of the 303(d) segments

listed in Appendix E or is located in one of the watersheds listed in Appendix C, the application of soil stabilization measures must be initiated by the end of the next business day and completed within seven (7) days from the date the current soil disturbance activity ceased. See Appendix A for definition of *Temporarily Ceased*.

- c. **Dewatering**. *Discharges* from *dewatering* activities, including *discharges* from *dewatering* of trenches and excavations, must be managed by appropriate control measures.
- d. Pollution Prevention Measures. Design, install, implement, and maintain effective pollution prevention measures to *minimize* the *discharge* of pollutants and prevent a violation of the water quality standards. At a minimum, such measures must be designed, installed, implemented and maintained to:
 - (i) Minimize the discharge of pollutants from equipment and vehicle washing, wheel wash water, and other wash waters. This applies to washing operations that use clean water only. Soaps, detergents and solvents cannot be used:
 - (ii) Minimize the exposure of building materials, building products, construction wastes, trash, landscape materials, fertilizers, pesticides, herbicides, detergents, sanitary waste, hazardous and toxic waste, and other materials present on the site to precipitation and to stormwater. Minimization of exposure is not required in cases where the exposure to precipitation and to stormwater will not result in a discharge of pollutants, or where exposure of a specific material or product poses little risk of stormwater contamination (such as final products and materials intended for outdoor use); and
 - (iii) Prevent the *discharge* of *pollutants* from spills and leaks and implement chemical spill and leak prevention and response procedures.
- e. **Prohibited** *Discharges*. The following *discharges* are prohibited:
 - (i) Wastewater from washout of concrete;
 - (ii) Wastewater from washout and cleanout of stucco, paint, form release oils, curing compounds and other construction materials;

- (iii) Fuels, oils, or other *pollutants* used in vehicle and equipment operation and maintenance;
- (iv) Soaps or solvents used in vehicle and equipment washing; and
- (v) Toxic or hazardous substances from a spill or other release.
- f. Surface Outlets. When discharging from basins and impoundments, the outlets shall be designed, constructed and maintained in such a manner that sediment does not leave the basin or impoundment and that erosion at or below the outlet does not occur.

C. Post-construction Stormwater Management Practice Requirements

- 1. The owner or operator of a construction activity that requires post-construction stormwater management practices pursuant to Part III.C. of this permit must select, design, install, and maintain the practices to meet the performance criteria in the New York State Stormwater Management Design Manual ("Design Manual"), dated January 2015, using sound engineering judgment. Where post-construction stormwater management practices ("SMPs") are not designed in conformance with the performance criteria in the Design Manual, the owner or operator must include in the SWPPP the reason(s) for the deviation or alternative design and provide information which demonstrates that the deviation or alternative design is equivalent to the technical standard.
- 2. The *owner or operator* of a *construction activity* that requires post-construction stormwater management practices pursuant to Part III.C. of this permit must design the practices to meet the applicable *sizing criteria* in Part I.C.2.a., b., c. or d. of this permit.

a. Sizing Criteria for New Development

- (i) Runoff Reduction Volume ("RRv"): Reduce the total Water Quality Volume ("WQv") by application of RR techniques and standard SMPs with RRv capacity. The total WQv shall be calculated in accordance with the criteria in Section 4.2 of the Design Manual.
- (ii) Minimum RRv and Treatment of Remaining Total WQv: Construction activities that cannot meet the criteria in Part I.C.2.a.(i) of this permit due to site limitations shall direct runoff from all newly constructed impervious areas to a RR technique or standard SMP with RRv capacity unless infeasible. The specific site limitations that prevent the reduction of 100% of the WQv shall be documented in the SWPPP.

For each impervious area that is not directed to a RR technique or standard SMP with RRv capacity, the SWPPP must include documentation which demonstrates that all options were considered and for each option explains why it is considered infeasible.

In no case shall the runoff reduction achieved from the newly constructed impervious areas be less than the Minimum RRv as calculated using the criteria in Section 4.3 of the Design Manual. The remaining portion of the total WQv that cannot be reduced shall be treated by application of standard SMPs.

- (iii) Channel Protection Volume ("Cpv"): Provide 24 hour extended detention of the post-developed 1-year, 24-hour storm event; remaining after runoff reduction. The Cpv requirement does not apply when:
 - (1) Reduction of the entire Cpv is achieved by application of runoff reduction techniques or infiltration systems, or
 - (2) The site discharges directly to tidal waters, or fifth order or larger streams.
- (iv) Overbank Flood Control Criteria ("Qp"): Requires storage to attenuate the post-development 10-year, 24-hour peak discharge rate (Qp) to predevelopment rates. The Qp requirement does not apply when:
 - (1) the site discharges directly to tidal waters or fifth order or larger streams, or
 - (2) A downstream analysis reveals that *overbank* control is not required.
- (v) Extreme Flood Control Criteria ("Qf"): Requires storage to attenuate the post-development 100-year, 24-hour peak discharge rate (Qf) to predevelopment rates. The Qf requirement does not apply when:
 - (1) the site discharges directly to tidal waters or fifth order or larger streams, or
 - (2) A downstream analysis reveals that *overbank* control is not required.

b. Sizing Criteria for New Development in Enhanced Phosphorus Removal Watershed

(i) Runoff Reduction Volume (RRv): Reduce the total Water Quality Volume (WQv) by application of RR techniques and standard SMPs with RRv capacity. The total WQv is the runoff volume from the 1-year, 24 hour design storm over the post-developed watershed and shall be

calculated in accordance with the criteria in Section 10.3 of the Design Manual.

(ii) Minimum RRv and Treatment of Remaining Total WQv: Construction activities that cannot meet the criteria in Part I.C.2.b.(i) of this permit due to site limitations shall direct runoff from all newly constructed impervious areas to a RR technique or standard SMP with RRv capacity unless infeasible. The specific site limitations that prevent the reduction of 100% of the WQv shall be documented in the SWPPP. For each impervious area that is not directed to a RR technique or standard SMP with RRv capacity, the SWPPP must include documentation which demonstrates that all options were considered and for each option explains why it is considered infeasible.

In no case shall the runoff reduction achieved from the newly constructed *impervious areas* be less than the Minimum RRv as calculated using the criteria in Section 10.3 of the Design Manual. The remaining portion of the total WQv that cannot be reduced shall be treated by application of standard SMPs.

- (iii) Channel Protection Volume (Cpv): Provide 24 hour extended detention of the post-developed 1-year, 24-hour storm event; remaining after runoff reduction. The Cpv requirement does not apply when:
 - (1) Reduction of the entire Cpv is achieved by application of runoff reduction techniques or infiltration systems, or
 - (2) The site *discharge*s directly to tidal waters, or fifth order or larger streams.
- (iv) Overbank Flood Control Criteria (Qp): Requires storage to attenuate the post-development 10-year, 24-hour peak discharge rate (Qp) to predevelopment rates. The Qp requirement does not apply when:
 - (1) the site *discharges* directly to tidal waters or fifth order or larger streams, or
 - (2) A downstream analysis reveals that *overbank* control is not required.
- (v) Extreme Flood Control Criteria (Qf): Requires storage to attenuate the post-development 100-year, 24-hour peak *discharge* rate (Qf) to predevelopment rates. The Qf requirement does not apply when:
 - (1) the site *discharges* directly to tidal waters or fifth order or larger streams, or
 - (2) A downstream analysis reveals that *overbank* control is not required.

c. Sizing Criteria for Redevelopment Activity

- (i) Water Quality Volume (WQv): The WQv treatment objective for redevelopment activity shall be addressed by one of the following options. Redevelopment activities located in an Enhanced Phosphorus Removal Watershed (see Part III.B.3. and Appendix C of this permit) shall calculate the WQv in accordance with Section 10.3 of the Design Manual. All other redevelopment activities shall calculate the WQv in accordance with Section 4.2 of the Design Manual.
 - (1) Reduce the existing *impervious cover* by a minimum of 25% of the total disturbed, *impervious area*. The Soil Restoration criteria in Section 5.1.6 of the Design Manual must be applied to all newly created pervious areas, or
 - (2) Capture and treat a minimum of 25% of the WQv from the disturbed, *impervious area* by the application of standard SMPs; or reduce 25% of the WQv from the disturbed, *impervious area* by the application of RR techniques or standard SMPs with RRv capacity., or
 - (3) Capture and treat a minimum of 75% of the WQv from the disturbed, *impervious area* as well as any additional runoff from tributary areas by application of the alternative practices discussed in Sections 9.3 and 9.4 of the Design Manual., or
 - (4) Application of a combination of 1, 2 and 3 above that provide a weighted average of at least two of the above methods. Application of this method shall be in accordance with the criteria in Section 9.2.1(B) (IV) of the Design Manual.

If there is an existing post-construction stormwater management practice located on the site that captures and treats runoff from the *impervious area* that is being disturbed, the WQv treatment option selected must, at a minimum, provide treatment equal to the treatment that was being provided by the existing practice(s) if that treatment is greater than the treatment required by options 1-4 above.

- (ii) Channel Protection Volume (Cpv): Not required if there are no changes to hydrology that increase the discharge rate from the project site.
- (iii) Overbank Flood Control Criteria (Qp): Not required if there are no changes to hydrology that increase the discharge rate from the project site.
- (iv) Extreme Flood Control Criteria (Qf): Not required if there are no changes to hydrology that increase the *discharge* rate from the project site

d. Sizing Criteria for Combination of Redevelopment Activity and New Development

Construction projects that include both New Development and Redevelopment Activity shall provide post-construction stormwater management controls that meet the sizing criteria calculated as an aggregate of the Sizing Criteria in Part I.C.2.a. or b. of this permit for the New Development portion of the project and Part I.C.2.c of this permit for Redevelopment Activity portion of the project.

D. Maintaining Water Quality

The Department expects that compliance with the conditions of this permit will control discharges necessary to meet applicable water quality standards. It shall be a violation of the ECL for any discharge to either cause or contribute to a violation of water quality standards as contained in Parts 700 through 705 of Title 6 of the Official Compilation of Codes, Rules and Regulations of the State of New York, such as:

- 1. There shall be no increase in turbidity that will cause a substantial visible contrast to natural conditions;
- 2. There shall be no increase in suspended, colloidal or settleable solids that will cause deposition or impair the waters for their best usages; and
- 3. There shall be no residue from oil and floating substances, nor visible oil film, nor globules of grease.

If there is evidence indicating that the stormwater *discharge*s authorized by this permit are causing, have the reasonable potential to cause, or are contributing to a violation of the *water quality standards*; the *owner or operator* must take appropriate corrective action in accordance with Part IV.C.5. of this general permit and document in accordance with Part IV.C.4. of this general permit. To address the *water quality standard* violation the *owner or operator* may need to provide additional information, include and implement appropriate controls in the SWPPP to correct the problem, or obtain an individual SPDES permit.

If there is evidence indicating that despite compliance with the terms and conditions of this general permit it is demonstrated that the stormwater *discharges* authorized by this permit are causing or contributing to a violation of *water quality standards*, or if the Department determines that a modification of the permit is necessary to prevent a violation of *water quality standards*, the authorized *discharges* will no longer be eligible for coverage under this permit. The Department may require the *owner or operator* to obtain an individual SPDES permit to continue discharging.

E. Eligibility Under This General Permit

- 1. This permit may authorize all *discharges* of stormwater from *construction* activity to surface waters of the State and groundwaters except for ineligible discharges identified under subparagraph F. of this Part.
- 2. Except for non-stormwater *discharges* explicitly listed in the next paragraph, this permit only authorizes stormwater *discharges*; including stormwater runoff, snowmelt runoff, and surface runoff and drainage, from *construction activities*.
- 3. Notwithstanding paragraphs E.1 and E.2 above, the following non-stormwater discharges are authorized by this permit: those listed in 6 NYCRR 750-1.2(a)(29)(vi), with the following exception: "Discharges from firefighting activities are authorized only when the firefighting activities are emergencies/unplanned"; waters to which other components have not been added that are used to control dust in accordance with the SWPPP; and uncontaminated discharges from construction site de-watering operations. All non-stormwater discharges must be identified in the SWPPP. Under all circumstances, the owner or operator must still comply with water quality standards in Part I.D of this permit.
- 4. The *owner or operator* must maintain permit eligibility to *discharge* under this permit. Any *discharges* that are not compliant with the eligibility conditions of this permit are not authorized by the permit and the *owner or operator* must either apply for a separate permit to cover those ineligible *discharges* or take steps necessary to make the *discharge* eligible for coverage.

F. Activities Which Are Ineligible for Coverage Under This General Permit

All of the following are **not** authorized by this permit:

- 1. *Discharge*s after *construction activities* have been completed and the site has undergone *final stabilization*;
- 2. *Discharges* that are mixed with sources of non-stormwater other than those expressly authorized under subsection E.3. of this Part and identified in the SWPPP required by this permit;
- 3. *Discharges* that are required to obtain an individual SPDES permit or another SPDES general permit pursuant to Part VII.K. of this permit;
- 4. Construction activities or discharges from construction activities that may adversely affect an endangered or threatened species unless the owner or

operator has obtained a permit issued pursuant to 6 NYCRR Part 182 for the project or the Department has issued a letter of non-jurisdiction for the project. All documentation necessary to demonstrate eligibility shall be maintained on site in accordance with Part II.D.2 of this permit;

- 5. *Discharges* which either cause or contribute to a violation of *water quality standards* adopted pursuant to the *ECL* and its accompanying regulations;
- 6. Construction activities for residential, commercial and institutional projects:
 - a. Where the *discharge*s from the *construction activities* are tributary to waters of the state classified as AA or AA-s; and
 - b. Which are undertaken on land with no existing impervious cover, and
 - c. Which disturb one (1) or more acres of land designated on the current United States Department of Agriculture ("USDA") Soil Survey as Soil Slope Phase "D", (provided the map unit name is inclusive of slopes greater than 25%), or Soil Slope Phase "E" or "F" (regardless of the map unit name), or a combination of the three designations.
- 7. Construction activities for linear transportation projects and linear utility projects:
 - a. Where the *discharges* from the *construction activities* are tributary to waters of the state classified as AA or AA-s: and
 - b. Which are undertaken on land with no existing *impervious cover*, and
 - c. Which disturb two (2) or more acres of land designated on the current USDA Soil Survey as Soil Slope Phase "D" (provided the map unit name is inclusive of slopes greater than 25%), or Soil Slope Phase "E" or "F" (regardless of the map unit name), or a combination of the three designations.

- 8. Construction activities that have the potential to affect an historic property, unless there is documentation that such impacts have been resolved. The following documentation necessary to demonstrate eligibility with this requirement shall be maintained on site in accordance with Part II.D.2 of this permit and made available to the Department in accordance with Part VII.F of this permit:
 - a. Documentation that the construction activity is not within an archeologically sensitive area indicated on the sensitivity map, and that the construction activity is not located on or immediately adjacent to a property listed or determined to be eligible for listing on the National or State Registers of Historic Places, and that there is no new permanent building on the construction site within the following distances from a building, structure, or object that is more than 50 years old, or if there is such a new permanent building on the construction site within those parameters that NYS Office of Parks, Recreation and Historic Preservation (OPRHP), a Historic Preservation Commission of a Certified Local Government, or a qualified preservation professional has determined that the building, structure, or object more than 50 years old is not historically/archeologically significant.
 - 1-5 acres of disturbance 20 feet
 - 5-20 acres of disturbance 50 feet
 - 20+ acres of disturbance 100 feet, or
 - b. DEC consultation form sent to OPRHP, and copied to the NYS DEC Agency Historic Preservation Officer (APO), and
 - (i) the State Environmental Quality Review (SEQR) Environmental Assessment Form (EAF) with a negative declaration or the Findings Statement, with documentation of OPRHP's agreement with the resolution; or
 - (ii) documentation from OPRHP that the *construction activity* will result in No Impact; or
 - (iii) documentation from OPRHP providing a determination of No Adverse Impact; or
 - (iv) a Letter of Resolution signed by the owner/operator, OPRHP and the DEC APO which allows for this construction activity to be eligible for coverage under the general permit in terms of the State Historic Preservation Act (SHPA); or
 - c. Documentation of satisfactory compliance with Section 106 of the National Historic Preservation Act for a coterminous project area:

- (i) No Affect
- (ii) No Adverse Affect
- (iii) Executed Memorandum of Agreement, or

d. Documentation that:

- (i) SHPA Section 14.09 has been completed by NYS DEC or another state agency.
- 9. *Discharge*s from *construction activities* that are subject to an existing SPDES individual or general permit where a SPDES permit for *construction activity* has been terminated or denied; or where the *owner or operator* has failed to renew an expired individual permit.

Part II. PERMIT COVERAGE

A. How to Obtain Coverage

- An owner or operator of a construction activity that is not subject to the requirements of a regulated, traditional land use control MS4 must first prepare a SWPPP in accordance with all applicable requirements of this permit and then submit a completed Notice of Intent (NOI) to the Department to be authorized to discharge under this permit.
- 2. An owner or operator of a construction activity that is subject to the requirements of a regulated, traditional land use control MS4 must first prepare a SWPPP in accordance with all applicable requirements of this permit and then have the SWPPP reviewed and accepted by the regulated, traditional land use control MS4 prior to submitting the NOI to the Department. The owner or operator shall have the "MS4 SWPPP Acceptance" form signed in accordance with Part VII.H., and then submit that form along with a completed NOI to the Department.
- 3. The requirement for an owner or operator to have its SWPPP reviewed and accepted by the regulated, traditional land use control MS4 prior to submitting the NOI to the Department does not apply to an owner or operator that is obtaining permit coverage in accordance with the requirements in Part II.F. (Change of Owner or Operator) or where the owner or operator of the construction activity is the regulated, traditional land use control MS4. This exemption does not apply to construction activities subject to the New York City Administrative Code.

B. Notice of Intent (NOI) Submittal

 Prior to December 21, 2020, an owner or operator shall use either the electronic (eNOI) or paper version of the NOI that the Department prepared. Both versions of the NOI are located on the Department's website (http://www.dec.ny.gov/). The paper version of the NOI shall be signed in accordance with Part VII.H. of this permit and submitted to the following address:

> NOTICE OF INTENT NYS DEC, Bureau of Water Permits 625 Broadway, 4th Floor Albany, New York 12233-3505

- 2. Beginning December 21, 2020 and in accordance with EPA's 2015 NPDES Electronic Reporting Rule (40 CFR Part 127), the *owner or operator* must submit the NOI electronically using the *Department's* online NOI.
- 3. The *owner or operator* shall have the SWPPP preparer sign the "SWPPP Preparer Certification" statement on the NOI prior to submitting the form to the Department.
- 4. As of the date the NOI is submitted to the Department, the *owner or operator* shall make the NOI and SWPPP available for review and copying in accordance with the requirements in Part VII.F. of this permit.

C. Permit Authorization

- 1. An *owner or operator* shall not *commence construction activity* until their authorization to *discharge* under this permit goes into effect.
- 2. Authorization to *discharge* under this permit will be effective when the *owner or operator* has satisfied all of the following criteria:
 - a. project review pursuant to the State Environmental Quality Review Act ("SEQRA") have been satisfied, when SEQRA is applicable. See the Department's website (http://www.dec.ny.gov/) for more information,
 - b. where required, all necessary Department permits subject to the *Uniform Procedures Act ("UPA")* (see 6 NYCRR Part 621), or the equivalent from another New York State agency, have been obtained, unless otherwise notified by the Department pursuant to 6 NYCRR 621.3(a)(4). *Owners or operators* of *construction activities* that are required to obtain *UPA* permits

must submit a preliminary SWPPP to the appropriate DEC Permit Administrator at the Regional Office listed in Appendix F at the time all other necessary *UPA* permit applications are submitted. The preliminary SWPPP must include sufficient information to demonstrate that the *construction activity* qualifies for authorization under this permit,

- c. the final SWPPP has been prepared, and
- d. a complete NOI has been submitted to the Department in accordance with the requirements of this permit.
- 3. An *owner or operator* that has satisfied the requirements of Part II.C.2 above will be authorized to *discharge* stormwater from their *construction activity* in accordance with the following schedule:
 - a. For *construction activities* that are <u>not</u> subject to the requirements of a *regulated, traditional land use control MS4*:
 - (i) Five (5) business days from the date the Department receives a complete electronic version of the NOI (eNOI) for construction activities with a SWPPP that has been prepared in conformance with the design criteria in the technical standard referenced in Part III.B.1 and the performance criteria in the technical standard referenced in Parts III.B., 2 or 3, for construction activities that require post-construction stormwater management practices pursuant to Part III.C.; or
 - (ii) Sixty (60) business days from the date the Department receives a complete NOI (electronic or paper version) for *construction activities* with a SWPPP that has <u>not</u> been prepared in conformance with the design criteria in technical standard referenced in Part III.B.1. or, for *construction activities* that require post-construction stormwater management practices pursuant to Part III.C., the *performance criteria* in the technical standard referenced in Parts III.B., 2 or 3, or;
 - (iii) Ten (10) business days from the date the Department receives a complete paper version of the NOI for construction activities with a SWPPP that has been prepared in conformance with the design criteria in the technical standard referenced in Part III.B.1 and the performance criteria in the technical standard referenced in Parts III.B., 2 or 3, for construction activities that require post-construction stormwater management practices pursuant to Part III.C.

- b. For *construction activities* that are subject to the requirements of a *regulated, traditional land use control MS4*:
 - (i) Five (5) business days from the date the Department receives both a complete electronic version of the NOI (eNOI) and signed "MS4 SWPPP Acceptance" form, or
 - (ii) Ten (10) business days from the date the Department receives both a complete paper version of the NOI and signed "MS4 SWPPP Acceptance" form.
- 4. Coverage under this permit authorizes stormwater discharges from only those areas of disturbance that are identified in the NOI. If an owner or operator wishes to have stormwater discharges from future or additional areas of disturbance authorized, they must submit a new NOI that addresses that phase of the development, unless otherwise notified by the Department. The owner or operator shall not commence construction activity on the future or additional areas until their authorization to discharge under this permit goes into effect in accordance with Part II.C. of this permit.

D. General Requirements For Owners or Operators With Permit Coverage

- The owner or operator shall ensure that the provisions of the SWPPP are implemented from the commencement of construction activity until all areas of disturbance have achieved final stabilization and the Notice of Termination ("NOT") has been submitted to the Department in accordance with Part V. of this permit. This includes any changes made to the SWPPP pursuant to Part III.A.4. of this permit.
- 2. The owner or operator shall maintain a copy of the General Permit (GP-0-20-001), NOI, NOI Acknowledgment Letter, SWPPP, MS4 SWPPP Acceptance form, inspection reports, responsible contractor's or subcontractor's certification statement (see Part III.A.6.), and all documentation necessary to demonstrate eligibility with this permit at the construction site until all disturbed areas have achieved final stabilization and the NOT has been submitted to the Department. The documents must be maintained in a secure location, such as a job trailer, on-site construction office, or mailbox with lock. The secure location must be accessible during normal business hours to an individual performing a compliance inspection.
- 3. The *owner or operator* of a *construction activity* shall not disturb greater than five (5) acres of soil at any one time without prior written authorization from the Department or, in areas under the jurisdiction of a *regulated*, *traditional land*

use control MS4, the regulated, traditional land use control MS4 (provided the regulated, traditional land use control MS4 is not the owner or operator of the construction activity). At a minimum, the owner or operator must comply with the following requirements in order to be authorized to disturb greater than five (5) acres of soil at any one time:

- a. The owner or operator shall have a qualified inspector conduct at least two (2) site inspections in accordance with Part IV.C. of this permit every seven (7) calendar days, for as long as greater than five (5) acres of soil remain disturbed. The two (2) inspections shall be separated by a minimum of two (2) full calendar days.
- b. In areas where soil disturbance activity has temporarily or permanently ceased, the application of soil stabilization measures must be initiated by the end of the next business day and completed within seven (7) days from the date the current soil disturbance activity ceased. The soil stabilization measures selected shall be in conformance with the technical standard, New York State Standards and Specifications for Erosion and Sediment Control, dated November 2016.
- c. The *owner or operator* shall prepare a phasing plan that defines maximum disturbed area per phase and shows required cuts and fills.
- d. The *owner or operator* shall install any additional site-specific practices needed to protect water quality.
- e. The *owner or operator* shall include the requirements above in their SWPPP.
- 4. In accordance with statute, regulations, and the terms and conditions of this permit, the Department may suspend or revoke an *owner's or operator's* coverage under this permit at any time if the Department determines that the SWPPP does not meet the permit requirements or consistent with Part VII.K..
- 5. Upon a finding of significant non-compliance with the practices described in the SWPPP or violation of this permit, the Department may order an immediate stop to all activity at the site until the non-compliance is remedied. The stop work order shall be in writing, describe the non-compliance in detail, and be sent to the *owner or operator*.
- 6. For construction activities that are subject to the requirements of a regulated, traditional land use control MS4, the owner or operator shall notify the

regulated, traditional land use control MS4 in writing of any planned amendments or modifications to the post-construction stormwater management practice component of the SWPPP required by Part III.A. 4. and 5. of this permit. Unless otherwise notified by the regulated, traditional land use control MS4, the owner or operator shall have the SWPPP amendments or modifications reviewed and accepted by the regulated, traditional land use control MS4 prior to commencing construction of the post-construction stormwater management practice.

E. Permit Coverage for Discharges Authorized Under GP-0-15-002

 Upon renewal of SPDES General Permit for Stormwater Discharges from Construction Activity (Permit No. GP-0-15-002), an owner or operator of a construction activity with coverage under GP-0-15-002, as of the effective date of GP- 0-20-001, shall be authorized to discharge in accordance with GP- 0-20-001, unless otherwise notified by the Department.

An *owner or operator* may continue to implement the technical/design components of the post-construction stormwater management controls provided that such design was done in conformance with the technical standards in place at the time of initial project authorization. However, they must comply with the other, non-design provisions of GP-0-20-001.

F. Change of Owner or Operator

- 1. When property ownership changes or when there is a change in operational control over the construction plans and specifications, the original *owner or operator* must notify the new *owner or operator*, in writing, of the requirement to obtain permit coverage by submitting a NOI with the Department. For *construction activities* subject to the requirements of a *regulated, traditional land use control MS4*, the original *owner or operator* must also notify the MS4, in writing, of the change in ownership at least 30 calendar days prior to the change in ownership.
- 2. Once the new owner or operator obtains permit coverage, the original owner or operator shall then submit a completed NOT with the name and permit identification number of the new owner or operator to the Department at the address in Part II.B.1. of this permit. If the original owner or operator maintains ownership of a portion of the construction activity and will disturb soil, they must maintain their coverage under the permit.
- 3. Permit coverage for the new *owner or operator* will be effective as of the date the Department receives a complete NOI, provided the original *owner or*

operator was not subject to a sixty (60) business day authorization period that has not expired as of the date the Department receives the NOI from the new owner or operator.

Part III. STORMWATER POLLUTION PREVENTION PLAN (SWPPP)

A. General SWPPP Requirements

- 1. A SWPPP shall be prepared and implemented by the owner or operator of each construction activity covered by this permit. The SWPPP must document the selection, design, installation, implementation and maintenance of the control measures and practices that will be used to meet the effluent limitations in Part I.B. of this permit and where applicable, the post-construction stormwater management practice requirements in Part I.C. of this permit. The SWPPP shall be prepared prior to the submittal of the NOI. The NOI shall be submitted to the Department prior to the commencement of construction activity. A copy of the completed, final NOI shall be included in the SWPPP.
- 2. The SWPPP shall describe the erosion and sediment control practices and where required, post-construction stormwater management practices that will be used and/or constructed to reduce the *pollutants* in stormwater *discharges* and to assure compliance with the terms and conditions of this permit. In addition, the SWPPP shall identify potential sources of pollution which may reasonably be expected to affect the quality of stormwater *discharges*.
- 3. All SWPPs that require the post-construction stormwater management practice component shall be prepared by a *qualified professional* that is knowledgeable in the principles and practices of stormwater management and treatment.
- 4. The owner or operator must keep the SWPPP current so that it at all times accurately documents the erosion and sediment controls practices that are being used or will be used during construction, and all post-construction stormwater management practices that will be constructed on the site. At a minimum, the owner or operator shall amend the SWPPP, including construction drawings:
 - a. whenever the current provisions prove to be ineffective in minimizing *pollutants* in stormwater *discharges* from the site;

- b. whenever there is a change in design, construction, or operation at the construction site that has or could have an effect on the discharge of pollutants;
- c. to address issues or deficiencies identified during an inspection by the *qualified inspector,* the Department or other regulatory authority; and
- d. to document the final construction conditions.
- 5. The Department may notify the *owner or operator* at any time that the SWPPP does not meet one or more of the minimum requirements of this permit. The notification shall be in writing and identify the provisions of the SWPPP that require modification. Within fourteen (14) calendar days of such notification, or as otherwise indicated by the Department, the *owner or operator* shall make the required changes to the SWPPP and submit written notification to the Department that the changes have been made. If the *owner or operator* does not respond to the Department's comments in the specified time frame, the Department may suspend the *owner's or operator's* coverage under this permit or require the *owner or operator* to obtain coverage under an individual SPDES permit in accordance with Part II.D.4. of this permit.
- 6. Prior to the commencement of construction activity, the owner or operator must identify the contractor(s) and subcontractor(s) that will be responsible for installing, constructing, repairing, replacing, inspecting and maintaining the erosion and sediment control practices included in the SWPPP; and the contractor(s) and subcontractor(s) that will be responsible for constructing the post-construction stormwater management practices included in the SWPPP. The owner or operator shall have each of the contractors and subcontractors identify at least one person from their company that will be responsible for implementation of the SWPPP. This person shall be known as the trained contractor. The owner or operator shall ensure that at least one trained contractor is on site on a daily basis when soil disturbance activities are being performed.

The *owner or operator* shall have each of the contractors and subcontractors identified above sign a copy of the following certification statement below before they commence any *construction activity*:

"I hereby certify under penalty of law that I understand and agree to comply with the terms and conditions of the SWPPP and agree to implement any corrective actions identified by the *qualified inspector* during a site inspection. I also understand that the *owner or operator* must comply with

the terms and conditions of the most current version of the New York State Pollutant Discharge Elimination System ("SPDES") general permit for stormwater *discharges* from *construction activities* and that it is unlawful for any person to cause or contribute to a violation of *water quality standards*. Furthermore, I am aware that there are significant penalties for submitting false information, that I do not believe to be true, including the possibility of fine and imprisonment for knowing violations"

In addition to providing the certification statement above, the certification page must also identify the specific elements of the SWPPP that each contractor and subcontractor will be responsible for and include the name and title of the person providing the signature; the name and title of the *trained contractor* responsible for SWPPP implementation; the name, address and telephone number of the contracting firm; the address (or other identifying description) of the site; and the date the certification statement is signed. The *owner or operator* shall attach the certification statement(s) to the copy of the SWPPP that is maintained at the *construction site*. If new or additional contractors are hired to implement measures identified in the SWPPP after construction has commenced, they must also sign the certification statement and provide the information listed above.

7. For projects where the Department requests a copy of the SWPPP or inspection reports, the *owner or operator* shall submit the documents in both electronic (PDF only) and paper format within five (5) business days, unless otherwise notified by the Department.

B. Required SWPPP Contents

- 1. Erosion and sediment control component All SWPPPs prepared pursuant to this permit shall include erosion and sediment control practices designed in conformance with the technical standard, New York State Standards and Specifications for Erosion and Sediment Control, dated November 2016. Where erosion and sediment control practices are not designed in conformance with the design criteria included in the technical standard, the *owner or operator* must demonstrate *equivalence* to the technical standard. At a minimum, the erosion and sediment control component of the SWPPP shall include the following:
 - a. Background information about the scope of the project, including the location, type and size of project

- b. A site map/construction drawing(s) for the project, including a general location map. At a minimum, the site map shall show the total site area; all improvements; areas of disturbance; areas that will not be disturbed; existing vegetation; on-site and adjacent off-site surface water(s); floodplain/floodway boundaries; wetlands and drainage patterns that could be affected by the construction activity; existing and final contours; locations of different soil types with boundaries; material, waste, borrow or equipment storage areas located on adjacent properties; and location(s) of the stormwater discharge(s);
- c. A description of the soil(s) present at the site, including an identification of the Hydrologic Soil Group (HSG);
- d. A construction phasing plan and sequence of operations describing the intended order of *construction activities*, including clearing and grubbing, excavation and grading, utility and infrastructure installation and any other activity at the site that results in soil disturbance;
- e. A description of the minimum erosion and sediment control practices to be installed or implemented for each *construction activity* that will result in soil disturbance. Include a schedule that identifies the timing of initial placement or implementation of each erosion and sediment control practice and the minimum time frames that each practice should remain in place or be implemented;
- f. A temporary and permanent soil stabilization plan that meets the requirements of this general permit and the technical standard, New York State Standards and Specifications for Erosion and Sediment Control, dated November 2016, for each stage of the project, including initial land clearing and grubbing to project completion and achievement of *final stabilization*;
- g. A site map/construction drawing(s) showing the specific location(s), size(s), and length(s) of each erosion and sediment control practice;
- h. The dimensions, material specifications, installation details, and operation and maintenance requirements for all erosion and sediment control practices. Include the location and sizing of any temporary sediment basins and structural practices that will be used to divert flows from exposed soils;
- i. A maintenance inspection schedule for the contractor(s) identified in Part III.A.6. of this permit, to ensure continuous and effective operation of the erosion and sediment control practices. The maintenance inspection

schedule shall be in accordance with the requirements in the technical standard, New York State Standards and Specifications for Erosion and Sediment Control, dated November 2016;

- j. A description of the pollution prevention measures that will be used to control litter, construction chemicals and construction debris from becoming a pollutant source in the stormwater discharges;
- k. A description and location of any stormwater discharges associated with industrial activity other than construction at the site, including, but not limited to, stormwater discharges from asphalt plants and concrete plants located on the construction site; and
- I. Identification of any elements of the design that are not in conformance with the design criteria in the technical standard, New York State Standards and Specifications for Erosion and Sediment Control, dated November 2016. Include the reason for the deviation or alternative design and provide information which demonstrates that the deviation or alternative design is equivalent to the technical standard.
- 2. Post-construction stormwater management practice component The owner or operator of any construction project identified in Table 2 of Appendix B as needing post-construction stormwater management practices shall prepare a SWPPP that includes practices designed in conformance with the applicable sizing criteria in Part I.C.2.a., c. or d. of this permit and the performance criteria in the technical standard, New York State Stormwater Management Design Manual dated January 2015

Where post-construction stormwater management practices are not designed in conformance with the *performance criteria* in the technical standard, the *owner or operator* must include in the SWPPP the reason(s) for the deviation or alternative design and provide information which demonstrates that the deviation or alternative design is *equivalent* to the technical standard.

The post-construction stormwater management practice component of the SWPPP shall include the following:

 a. Identification of all post-construction stormwater management practices to be constructed as part of the project. Include the dimensions, material specifications and installation details for each post-construction stormwater management practice;

- A site map/construction drawing(s) showing the specific location and size of each post-construction stormwater management practice;
- c. A Stormwater Modeling and Analysis Report that includes:
 - Map(s) showing pre-development conditions, including watershed/subcatchments boundaries, flow paths/routing, and design points;
 - (ii) Map(s) showing post-development conditions, including watershed/subcatchments boundaries, flow paths/routing, design points and post-construction stormwater management practices;
 - (iii) Results of stormwater modeling (i.e. hydrology and hydraulic analysis) for the required storm events. Include supporting calculations (model runs), methodology, and a summary table that compares pre and post-development runoff rates and volumes for the different storm events;
 - (iv) Summary table, with supporting calculations, which demonstrates that each post-construction stormwater management practice has been designed in conformance with the *sizing criteria* included in the Design Manual;
 - (v) Identification of any *sizing criteria* that is not required based on the requirements included in Part I.C. of this permit; and
 - (vi) Identification of any elements of the design that are not in conformance with the *performance criteria* in the Design Manual. Include the reason(s) for the deviation or alternative design and provide information which demonstrates that the deviation or alternative design is *equivalent* to the Design Manual;
- d. Soil testing results and locations (test pits, borings);
- e. Infiltration test results, when required; and
- f. An operations and maintenance plan that includes inspection and maintenance schedules and actions to ensure continuous and effective operation of each post-construction stormwater management practice. The plan shall identify the entity that will be responsible for the long term operation and maintenance of each practice.

3. Enhanced Phosphorus Removal Standards - All construction projects identified in Table 2 of Appendix B that are located in the watersheds identified in Appendix C shall prepare a SWPPP that includes post-construction stormwater management practices designed in conformance with the applicable *sizing criteria* in Part I.C.2. b., c. or d. of this permit and the *performance criteria*, Enhanced Phosphorus Removal Standards included in the Design Manual. At a minimum, the post-construction stormwater management practice component of the SWPPP shall include items 2.a - 2.f. above.

C. Required SWPPP Components by Project Type

Unless otherwise notified by the Department, *owners or operators* of *construction activities* identified in Table 1 of Appendix B are required to prepare a SWPPP that only includes erosion and sediment control practices designed in conformance with Part III.B.1 of this permit. *Owners or operators* of the *construction activities* identified in Table 2 of Appendix B shall prepare a SWPPP that also includes post-construction stormwater management practices designed in conformance with Part III.B.2 or 3 of this permit.

Part IV. INSPECTION AND MAINTENANCE REQUIREMENTS

A. General Construction Site Inspection and Maintenance Requirements

- 1. The *owner or operator* must ensure that all erosion and sediment control practices (including pollution prevention measures) and all post-construction stormwater management practices identified in the SWPPP are inspected and maintained in accordance with Part IV.B. and C. of this permit.
- 2. The terms of this permit shall not be construed to prohibit the State of New York from exercising any authority pursuant to the ECL, common law or federal law, or prohibit New York State from taking any measures, whether civil or criminal, to prevent violations of the laws of the State of New York or protect the public health and safety and/or the environment.

B. Contractor Maintenance Inspection Requirements

1. The owner or operator of each construction activity identified in Tables 1 and 2 of Appendix B shall have a trained contractor inspect the erosion and sediment control practices and pollution prevention measures being implemented within the active work area daily to ensure that they are being maintained in effective operating condition at all times. If deficiencies are identified, the contractor shall

begin implementing corrective actions within one business day and shall complete the corrective actions in a reasonable time frame.

- 2. For construction sites where soil disturbance activities have been temporarily suspended (e.g. winter shutdown) and temporary stabilization measures have been applied to all disturbed areas, the trained contractor can stop conducting the maintenance inspections. The trained contractor shall begin conducting the maintenance inspections in accordance with Part IV.B.1. of this permit as soon as soil disturbance activities resume.
- 3. For construction sites where soil disturbance activities have been shut down with partial project completion, the *trained contractor* can stop conducting the maintenance inspections if all areas disturbed as of the project shutdown date have achieved *final stabilization* and all post-construction stormwater management practices required for the completed portion of the project have been constructed in conformance with the SWPPP and are operational.

C. Qualified Inspector Inspection Requirements

The *owner or operator* shall have a *qualified inspector* conduct site inspections in conformance with the following requirements:

[Note: The *trained contractor* identified in Part III.A.6. and IV.B. of this permit **cannot** conduct the *qualified inspector* site inspections unless they meet the *qualified inspector* qualifications included in Appendix A. In order to perform these inspections, the *trained contractor* would have to be a:

- licensed Professional Engineer,
- Certified Professional in Erosion and Sediment Control (CPESC),
- New York State Erosion and Sediment Control Certificate Program holder
- Registered Landscape Architect, or
- someone working under the direct supervision of, and at the same company as, the licensed Professional Engineer or Registered Landscape Architect, provided they have received four (4) hours of Department endorsed training in proper erosion and sediment control principles from a Soil and Water Conservation District, or other Department endorsed entity].
- 1. A *qualified inspector* shall conduct site inspections for all *construction activities* identified in Tables 1 and 2 of Appendix B, <u>with the exception of</u>:
 - a. the construction of a single family residential subdivision with 25% or less impervious cover at total site build-out that involves a soil disturbance of one (1) or more acres of land but less than five (5) acres and is not located

- in one of the watersheds listed in Appendix C and <u>not</u> directly discharging to one of the 303(d) segments listed in Appendix E;
- the construction of a single family home that involves a soil disturbance of one (1) or more acres of land but less than five (5) acres and is <u>not</u> located in one of the watersheds listed in Appendix C and <u>not</u> directly discharging to one of the 303(d) segments listed in Appendix E;
- c. construction on agricultural property that involves a soil disturbance of one (1) or more acres of land but less than five (5) acres; and
- d. construction activities located in the watersheds identified in Appendix D that involve soil disturbances between five thousand (5,000) square feet and one (1) acre of land.
- 2. Unless otherwise notified by the Department, the *qualified inspector* shall conduct site inspections in accordance with the following timetable:
 - a. For construction sites where soil disturbance activities are on-going, the *qualified inspector* shall conduct a site inspection at least once every seven (7) calendar days.
 - b. For construction sites where soil disturbance activities are on-going and the owner or operator has received authorization in accordance with Part II.D.3 to disturb greater than five (5) acres of soil at any one time, the qualified inspector shall conduct at least two (2) site inspections every seven (7) calendar days. The two (2) inspections shall be separated by a minimum of two (2) full calendar days.
 - c. For construction sites where soil disturbance activities have been temporarily suspended (e.g. winter shutdown) and temporary stabilization measures have been applied to all disturbed areas, the qualified inspector shall conduct a site inspection at least once every thirty (30) calendar days. The owner or operator shall notify the DOW Water (SPDES) Program contact at the Regional Office (see contact information in Appendix F) or, in areas under the jurisdiction of a regulated, traditional land use control MS4, the regulated, traditional land use control MS4 (provided the regulated, traditional land use control MS4 is not the owner or operator of the construction activity) in writing prior to reducing the frequency of inspections.

- d. For construction sites where soil disturbance activities have been shut down with partial project completion, the qualified inspector can stop conducting inspections if all areas disturbed as of the project shutdown date have achieved *final stabilization* and all post-construction stormwater management practices required for the completed portion of the project have been constructed in conformance with the SWPPP and are operational. The owner or operator shall notify the DOW Water (SPDES) Program contact at the Regional Office (see contact information in Appendix F) or, in areas under the jurisdiction of a regulated, traditional land use control MS4, the regulated, traditional land use control MS4 (provided the regulated, traditional land use control MS4 is not the owner or operator of the construction activity) in writing prior to the shutdown. If soil disturbance activities are not resumed within 2 years from the date of shutdown, the owner or operator shall have the qualified inspector perform a final inspection and certify that all disturbed areas have achieved *final* stabilization, and all temporary, structural erosion and sediment control measures have been removed; and that all post-construction stormwater management practices have been constructed in conformance with the SWPPP by signing the "Final Stabilization" and "Post-Construction" Stormwater Management Practice" certification statements on the NOT. The owner or operator shall then submit the completed NOT form to the address in Part II.B.1 of this permit.
- e. For construction sites that directly *discharge* to one of the 303(d) segments listed in Appendix E or is located in one of the watersheds listed in Appendix C, the *qualified inspector* shall conduct at least two (2) site inspections every seven (7) calendar days. The two (2) inspections shall be separated by a minimum of two (2) full calendar days.
- 3. At a minimum, the *qualified inspector* shall inspect all erosion and sediment control practices and pollution prevention measures to ensure integrity and effectiveness, all post-construction stormwater management practices under construction to ensure that they are constructed in conformance with the SWPPP, all areas of disturbance that have not achieved *final stabilization*, all points of *discharge* to natural surface waterbodies located within, or immediately adjacent to, the property boundaries of the *construction site*, and all points of *discharge* from the *construction site*.
- 4. The *qualified inspector* shall prepare an inspection report subsequent to each and every inspection. At a minimum, the inspection report shall include and/or address the following:

- a. Date and time of inspection;
- b. Name and title of person(s) performing inspection;
- c. A description of the weather and soil conditions (e.g. dry, wet, saturated) at the time of the inspection;
- d. A description of the condition of the runoff at all points of *discharge* from the *construction site*. This shall include identification of any *discharges* of sediment from the *construction site*. Include *discharges* from conveyance systems (i.e. pipes, culverts, ditches, etc.) and overland flow;
- e. A description of the condition of all natural surface waterbodies located within, or immediately adjacent to, the property boundaries of the construction site which receive runoff from disturbed areas. This shall include identification of any discharges of sediment to the surface waterbody;
- f. Identification of all erosion and sediment control practices and pollution prevention measures that need repair or maintenance;
- g. Identification of all erosion and sediment control practices and pollution prevention measures that were not installed properly or are not functioning as designed and need to be reinstalled or replaced;
- Description and sketch of areas with active soil disturbance activity, areas that have been disturbed but are inactive at the time of the inspection, and areas that have been stabilized (temporary and/or final) since the last inspection;
- Current phase of construction of all post-construction stormwater management practices and identification of all construction that is not in conformance with the SWPPP and technical standards;
- j. Corrective action(s) that must be taken to install, repair, replace or maintain erosion and sediment control practices and pollution prevention measures; and to correct deficiencies identified with the construction of the postconstruction stormwater management practice(s);
- Identification and status of all corrective actions that were required by previous inspection; and

- I. Digital photographs, with date stamp, that clearly show the condition of all practices that have been identified as needing corrective actions. The qualified inspector shall attach paper color copies of the digital photographs to the inspection report being maintained onsite within seven (7) calendar days of the date of the inspection. The qualified inspector shall also take digital photographs, with date stamp, that clearly show the condition of the practice(s) after the corrective action has been completed. The qualified inspector shall attach paper color copies of the digital photographs to the inspection report that documents the completion of the corrective action work within seven (7) calendar days of that inspection.
- 5. Within one business day of the completion of an inspection, the *qualified inspector* shall notify the *owner or operator* and appropriate contractor or subcontractor identified in Part III.A.6. of this permit of any corrective actions that need to be taken. The contractor or subcontractor shall begin implementing the corrective actions within one business day of this notification and shall complete the corrective actions in a reasonable time frame.
- 6. All inspection reports shall be signed by the *qualified inspector*. Pursuant to Part II.D.2. of this permit, the inspection reports shall be maintained on site with the SWPPP.

Part V. TERMINATION OF PERMIT COVERAGE

A. Termination of Permit Coverage

- An owner or operator that is eligible to terminate coverage under this permit
 must submit a completed NOT form to the address in Part II.B.1 of this permit.
 The NOT form shall be one which is associated with this permit, signed in
 accordance with Part VII.H of this permit.
- 2. An *owner or operator* may terminate coverage when one or more the following conditions have been met:
 - a. Total project completion All construction activity identified in the SWPPP has been completed; <u>and</u> all areas of disturbance have achieved *final* stabilization; <u>and</u> all temporary, structural erosion and sediment control measures have been removed; <u>and</u> all post-construction stormwater management practices have been constructed in conformance with the SWPPP and are operational;

- b. Planned shutdown with partial project completion All soil disturbance activities have ceased; <u>and</u> all areas disturbed as of the project shutdown date have achieved *final stabilization*; <u>and</u> all temporary, structural erosion and sediment control measures have been removed; <u>and</u> all post-construction stormwater management practices required for the completed portion of the project have been constructed in conformance with the SWPPP and are operational;
- c. A new *owner or operator* has obtained coverage under this permit in accordance with Part II.F. of this permit.
- d. The *owner or operator* obtains coverage under an alternative SPDES general permit or an individual SPDES permit.
- 3. For *construction activities* meeting subdivision 2a. or 2b. of this Part, the *owner or operator* shall have the *qualified inspector* perform a final site inspection prior to submitting the NOT. The *qualified inspector* shall, by signing the "*Final Stabilization*" and "Post-Construction Stormwater Management Practice certification statements on the NOT, certify that all the requirements in Part V.A.2.a. or b. of this permit have been achieved.
- 4. For construction activities that are subject to the requirements of a regulated, traditional land use control MS4 and meet subdivision 2a. or 2b. of this Part, the owner or operator shall have the regulated, traditional land use control MS4 sign the "MS4 Acceptance" statement on the NOT in accordance with the requirements in Part VII.H. of this permit. The regulated, traditional land use control MS4 official, by signing this statement, has determined that it is acceptable for the owner or operator to submit the NOT in accordance with the requirements of this Part. The regulated, traditional land use control MS4 can make this determination by performing a final site inspection themselves or by accepting the qualified inspector's final site inspection certification(s) required in Part V.A.3. of this permit.
- 5. For *construction activities* that require post-construction stormwater management practices and meet subdivision 2a. of this Part, the *owner or operator* must, prior to submitting the NOT, ensure one of the following:
 - a. the post-construction stormwater management practice(s) and any right-ofway(s) needed to maintain such practice(s) have been deeded to the municipality in which the practice(s) is located,

- b. an executed maintenance agreement is in place with the municipality that will maintain the post-construction stormwater management practice(s),
- c. for post-construction stormwater management practices that are privately owned, the *owner or operator* has a mechanism in place that requires operation and maintenance of the practice(s) in accordance with the operation and maintenance plan, such as a deed covenant in the *owner or operator*'s deed of record,
- d. for post-construction stormwater management practices that are owned by a public or private institution (e.g. school, university, hospital), government agency or authority, or public utility; the *owner or operator* has policy and procedures in place that ensures operation and maintenance of the practices in accordance with the operation and maintenance plan.

Part VI. REPORTING AND RETENTION RECORDS

A. Record Retention

The *owner or operator* shall retain a copy of the NOI, NOI Acknowledgment Letter, SWPPP, MS4 SWPPP Acceptance form and any inspection reports that were prepared in conjunction with this permit for a period of at least five (5) years from the date that the Department receives a complete NOT submitted in accordance with Part V. of this general permit.

B. Addresses

With the exception of the NOI, NOT, and MS4 SWPPP Acceptance form (which must be submitted to the address referenced in Part II.B.1 of this permit), all written correspondence requested by the Department, including individual permit applications, shall be sent to the address of the appropriate DOW Water (SPDES) Program contact at the Regional Office listed in Appendix F.

Part VII. STANDARD PERMIT CONDITIONS

A. Duty to Comply

The *owner or operator* must comply with all conditions of this permit. All contractors and subcontractors associated with the project must comply with the terms of the SWPPP. Any non-compliance with this permit constitutes a violation of the Clean Water

Act (CWA) and the ECL and is grounds for an enforcement action against the *owner or operator* and/or the contractor/subcontractor; permit revocation, suspension or modification; or denial of a permit renewal application. Upon a finding of significant non-compliance with this permit or the applicable SWPPP, the Department may order an immediate stop to all *construction activity* at the site until the non-compliance is remedied. The stop work order shall be in writing, shall describe the non-compliance in detail, and shall be sent to the *owner or operator*.

If any human remains or archaeological remains are encountered during excavation, the *owner or operator* must immediately cease, or cause to cease, all *construction activity* in the area of the remains and notify the appropriate Regional Water Engineer (RWE). *Construction activity* shall not resume until written permission to do so has been received from the RWE.

B. Continuation of the Expired General Permit

This permit expires five (5) years from the effective date. If a new general permit is not issued prior to the expiration of this general permit, an *owner or operator* with coverage under this permit may continue to operate and *discharge* in accordance with the terms and conditions of this general permit, if it is extended pursuant to the State Administrative Procedure Act and 6 NYCRR Part 621, until a new general permit is issued.

C. Enforcement

Failure of the *owner or operator*, its contractors, subcontractors, agents and/or assigns to strictly adhere to any of the permit requirements contained herein shall constitute a violation of this permit. There are substantial criminal, civil, and administrative penalties associated with violating the provisions of this permit. Fines of up to \$37,500 per day for each violation and imprisonment for up to fifteen (15) years may be assessed depending upon the nature and degree of the offense.

D. Need to Halt or Reduce Activity Not a Defense

It shall not be a defense for an *owner or operator* in an enforcement action that it would have been necessary to halt or reduce the *construction activity* in order to maintain compliance with the conditions of this permit.

E. Duty to Mitigate

The *owner or operator* and its contractors and subcontractors shall take all reasonable steps to *minimize* or prevent any *discharge* in violation of this permit which has a reasonable likelihood of adversely affecting human health or the environment.

F. Duty to Provide Information

The *owner or operator* shall furnish to the Department, within a reasonable specified time period of a written request, all documentation necessary to demonstrate eligibility and any information to determine compliance with this permit or to determine whether cause exists for modifying or revoking this permit, or suspending or denying coverage under this permit, in accordance with the terms and conditions of this permit. The NOI, SWPPP and inspection reports required by this permit are public documents that the *owner or operator* must make available for review and copying by any person within five (5) business days of the *owner or operator* receiving a written request by any such person to review these documents. Copying of documents will be done at the requester's expense.

G. Other Information

When the *owner or operator* becomes aware that they failed to submit any relevant facts, or submitted incorrect information in the NOI or in any of the documents required by this permit, or have made substantive revisions to the SWPPP (e.g. the scope of the project changes significantly, the type of post-construction stormwater management practice(s) changes, there is a reduction in the sizing of the post-construction stormwater management practice, or there is an increase in the disturbance area or *impervious area*), which were not reflected in the original NOI submitted to the Department, they shall promptly submit such facts or information to the Department using the contact information in Part II.A. of this permit. Failure of the *owner or operator* to correct or supplement any relevant facts within five (5) business days of becoming aware of the deficiency shall constitute a violation of this permit.

H. Signatory Requirements

- 1. All NOIs and NOTs shall be signed as follows:
 - a. For a corporation these forms shall be signed by a responsible corporate officer. For the purpose of this section, a responsible corporate officer means:

- a president, secretary, treasurer, or vice-president of the corporation in charge of a principal business function, or any other person who performs similar policy or decision-making functions for the corporation; or
- (ii) the manager of one or more manufacturing, production or operating facilities, provided the manager is authorized to make management decisions which govern the operation of the regulated facility including having the explicit or implicit duty of making major capital investment recommendations, and initiating and directing other comprehensive measures to assure long term environmental compliance with environmental laws and regulations; the manager can ensure that the necessary systems are established or actions taken to gather complete and accurate information for permit application requirements; and where authority to sign documents has been assigned or delegated to the manager in accordance with corporate procedures;
- b. For a partnership or sole proprietorship these forms shall be signed by a general partner or the proprietor, respectively; or
- c. For a municipality, State, Federal, or other public agency these forms shall be signed by either a principal executive officer or ranking elected official. For purposes of this section, a principal executive officer of a Federal agency includes:
 - (i) the chief executive officer of the agency, or
 - (ii) a senior executive officer having responsibility for the overall operations of a principal geographic unit of the agency (e.g., Regional Administrators of EPA).
- 2. The SWPPP and other information requested by the Department shall be signed by a person described in Part VII.H.1. of this permit or by a duly authorized representative of that person. A person is a duly authorized representative only if:
 - a. The authorization is made in writing by a person described in Part VII.H.1. of this permit;
 - b. The authorization specifies either an individual or a position having responsibility for the overall operation of the regulated facility or activity, such as the position of plant manager, operator of a well or a well field,

superintendent, position of *equivalent* responsibility, or an individual or position having overall responsibility for environmental matters for the company. (A duly authorized representative may thus be either a named individual or any individual occupying a named position) and,

- c. The written authorization shall include the name, title and signature of the authorized representative and be attached to the SWPPP.
- 3. All inspection reports shall be signed by the *qualified inspector* that performs the inspection.
- 4. The MS4 SWPPP Acceptance form shall be signed by the principal executive officer or ranking elected official from the *regulated, traditional land use control MS4,* or by a duly authorized representative of that person.

It shall constitute a permit violation if an incorrect and/or improper signatory authorizes any required forms, SWPPP and/or inspection reports.

I. Property Rights

The issuance of this permit does not convey any property rights of any sort, nor any exclusive privileges, nor does it authorize any injury to private property nor any invasion of personal rights, nor any infringement of Federal, State or local laws or regulations. *Owners or operators* must obtain any applicable conveyances, easements, licenses and/or access to real property prior to *commencing construction activity*.

J. Severability

The provisions of this permit are severable, and if any provision of this permit, or the application of any provision of this permit to any circumstance, is held invalid, the application of such provision to other circumstances, and the remainder of this permit shall not be affected thereby.

K. Requirement to Obtain Coverage Under an Alternative Permit

1. The Department may require any owner or operator authorized by this permit to apply for and/or obtain either an individual SPDES permit or another SPDES general permit. When the Department requires any discharger authorized by a general permit to apply for an individual SPDES permit, it shall notify the discharger in writing that a permit application is required. This notice shall

include a brief statement of the reasons for this decision, an application form, a statement setting a time frame for the owner or operator to file the application for an individual SPDES permit, and a deadline, not sooner than 180 days from owner or operator receipt of the notification letter, whereby the authorization to discharge under this general permit shall be terminated. Applications must be submitted to the appropriate Permit Administrator at the Regional Office. The Department may grant additional time upon demonstration, to the satisfaction of the Department, that additional time to apply for an alternative authorization is necessary or where the Department has not provided a permit determination in accordance with Part 621 of this Title.

2. When an individual SPDES permit is issued to a discharger authorized to discharge under a general SPDES permit for the same discharge(s), the general permit authorization for outfalls authorized under the individual SPDES permit is automatically terminated on the effective date of the individual permit unless termination is earlier in accordance with 6 NYCRR Part 750.

L. Proper Operation and Maintenance

The *owner or operator* shall at all times properly operate and maintain all facilities and systems of treatment and control (and related appurtenances) which are installed or used by the *owner or operator* to achieve compliance with the conditions of this permit and with the requirements of the SWPPP.

M. Inspection and Entry

The *owner or operator* shall allow an authorized representative of the Department, EPA, applicable county health department, or, in the case of a *construction site* which *discharges* through an *MS4*, an authorized representative of the *MS4* receiving the discharge, upon the presentation of credentials and other documents as may be required by law, to:

- Enter upon the owner's or operator's premises where a regulated facility or activity is located or conducted or where records must be kept under the conditions of this permit;
- 2. Have access to and copy at reasonable times, any records that must be kept under the conditions of this permit; and

- Inspect at reasonable times any facilities or equipment (including monitoring and control equipment), practices or operations regulated or required by this permit.
- 4. Sample or monitor at reasonable times, for purposes of assuring permit compliance or as otherwise authorized by the Act or ECL, any substances or parameters at any location.

N. Permit Actions

This permit may, at any time, be modified, suspended, revoked, or renewed by the Department in accordance with 6 NYCRR Part 621. The filing of a request by the *owner or operator* for a permit modification, revocation and reissuance, termination, a notification of planned changes or anticipated noncompliance does not limit, diminish and/or stay compliance with any terms of this permit.

O. Definitions

Definitions of key terms are included in Appendix A of this permit.

P. Re-Opener Clause

- 1. If there is evidence indicating potential or realized impacts on water quality due to any stormwater discharge associated with construction activity covered by this permit, the owner or operator of such discharge may be required to obtain an individual permit or alternative general permit in accordance with Part VII.K. of this permit or the permit may be modified to include different limitations and/or requirements.
- Any Department initiated permit modification, suspension or revocation will be conducted in accordance with 6 NYCRR Part 621, 6 NYCRR 750-1.18, and 6 NYCRR 750-1.20.

Q. Penalties for Falsification of Forms and Reports

In accordance with 6NYCRR Part 750-2.4 and 750-2.5, any person who knowingly makes any false material statement, representation, or certification in any application, record, report or other document filed or required to be maintained under this permit, including reports of compliance or noncompliance shall, upon conviction, be punished in accordance with ECL §71-1933 and or Articles 175 and 210 of the New York State Penal Law.

R. Other Permits

Nothing in this permit relieves the *owner or operator* from a requirement to obtain any other permits required by law.

APPENDIX A – Acronyms and Definitions

Acronyms

APO – Agency Preservation Officer

BMP - Best Management Practice

CPESC - Certified Professional in Erosion and Sediment Control

Cpv – Channel Protection Volume

CWA – Clean Water Act (or the Federal Water Pollution Control Act, 33 U.S.C. §1251 et seq)

DOW - Division of Water

EAF – Environmental Assessment Form

ECL - Environmental Conservation Law

EPA – U. S. Environmental Protection Agency

HSG – Hydrologic Soil Group

MS4 – Municipal Separate Storm Sewer System

NOI – Notice of Intent

NOT – Notice of Termination

NPDES - National Pollutant Discharge Elimination System

OPRHP – Office of Parks, Recreation and Historic Places

Qf – Extreme Flood

Qp - Overbank Flood

RRv - Runoff Reduction Volume

RWE – Regional Water Engineer

SEQR - State Environmental Quality Review

SEQRA - State Environmental Quality Review Act

SHPA – State Historic Preservation Act

SPDES – State Pollutant Discharge Elimination System

SWPPP – Stormwater Pollution Prevention Plan

TMDL - Total Maximum Daily Load

UPA – Uniform Procedures Act

USDA - United States Department of Agriculture

WQv - Water Quality Volume

Definitions

All definitions in this section are solely for the purposes of this permit.

Agricultural Building – a structure designed and constructed to house farm implements, hay, grain, poultry, livestock or other horticultural products; excluding any structure designed, constructed or used, in whole or in part, for human habitation, as a place of employment where agricultural products are processed, treated or packaged, or as a place used by the public.

Agricultural Property –means the land for construction of a barn, *agricultural building*, silo, stockyard, pen or other structural practices identified in Table II in the "Agricultural Management Practices Catalog for Nonpoint Source Pollution in New York State" prepared by the Department in cooperation with agencies of New York Nonpoint Source Coordinating Committee (dated June 2007).

Alter Hydrology from Pre to Post-Development Conditions - means the post-development peak flow rate(s) has increased by more than 5% of the pre-developed condition for the design storm of interest (e.g. 10 yr and 100 yr).

Combined Sewer - means a sewer that is designed to collect and convey both "sewage" and "stormwater".

Commence (Commencement of) Construction Activities - means the initial disturbance of soils associated with clearing, grading or excavation activities; or other construction related activities that disturb or expose soils such as demolition, stockpiling of fill material, and the initial installation of erosion and sediment control practices required in the SWPPP. See definition for "Construction Activity(ies)" also.

Construction Activity(ies) - means any clearing, grading, excavation, filling, demolition or stockpiling activities that result in soil disturbance. Clearing activities can include, but are not limited to, logging equipment operation, the cutting and skidding of trees, stump removal and/or brush root removal. Construction activity does not include routine maintenance that is performed to maintain the original line and grade, hydraulic capacity, or original purpose of a facility.

Construction Site – means the land area where *construction activity(ies)* will occur. See definition for "*Commence (Commencement of) Construction Activities*" and "*Larger Common Plan of Development or Sale*" also.

Dewatering – means the act of draining rainwater and/or groundwater from building foundations, vaults or excavations/trenches.

Direct Discharge (to a specific surface waterbody) - means that runoff flows from a construction site by overland flow and the first point of discharge is the specific surface waterbody, or runoff flows from a construction site to a separate storm sewer system

and the first point of discharge from the separate storm sewer system is the specific surface waterbody.

Discharge(s) - means any addition of any pollutant to waters of the State through an outlet or *point source*.

Embankment –means an earthen or rock slope that supports a road/highway.

Endangered or Threatened Species – see 6 NYCRR Part 182 of the Department's rules and regulations for definition of terms and requirements.

Environmental Conservation Law (ECL) - means chapter 43-B of the Consolidated Laws of the State of New York, entitled the Environmental Conservation Law.

Equivalent (Equivalence) – means that the practice or measure meets all the performance, longevity, maintenance, and safety objectives of the technical standard and will provide an equal or greater degree of water quality protection.

Final Stabilization - means that all soil disturbance activities have ceased and a uniform, perennial vegetative cover with a density of eighty (80) percent over the entire pervious surface has been established; or other equivalent stabilization measures, such as permanent landscape mulches, rock rip-rap or washed/crushed stone have been applied on all disturbed areas that are not covered by permanent structures, concrete or pavement.

General SPDES permit - means a SPDES permit issued pursuant to 6 NYCRR Part 750-1.21 and Section 70-0117 of the ECL authorizing a category of discharges.

Groundwater(s) - means waters in the saturated zone. The saturated zone is a subsurface zone in which all the interstices are filled with water under pressure greater than that of the atmosphere. Although the zone may contain gas-filled interstices or interstices filled with fluids other than water, it is still considered saturated.

Historic Property – means any building, structure, site, object or district that is listed on the State or National Registers of Historic Places or is determined to be eligible for listing on the State or National Registers of Historic Places.

Impervious Area (Cover) - means all impermeable surfaces that cannot effectively infiltrate rainfall. This includes paved, concrete and gravel surfaces (i.e. parking lots, driveways, roads, runways and sidewalks); building rooftops and miscellaneous impermeable structures such as patios, pools, and sheds.

Infeasible – means not technologically possible, or not economically practicable and achievable in light of best industry practices.

Larger Common Plan of Development or Sale - means a contiguous area where multiple separate and distinct *construction activities* are occurring, or will occur, under one plan. The term "plan" in "larger common plan of development or sale" is broadly defined as any announcement or piece of documentation (including a sign, public notice or hearing, marketing plan, advertisement, drawing, permit application, State Environmental Quality Review Act (SEQRA) environmental assessment form or other documents, zoning request, computer design, etc.) or physical demarcation (including boundary signs, lot stakes, surveyor markings, etc.) indicating that *construction activities* may occur on a specific plot.

For discrete construction projects that are located within a larger common plan of development or sale that are at least 1/4 mile apart, each project can be treated as a separate plan of development or sale provided any interconnecting road, pipeline or utility project that is part of the same "common plan" is not concurrently being disturbed.

Minimize – means reduce and/or eliminate to the extent achievable using control measures (including best management practices) that are technologically available and economically practicable and achievable in light of best industry practices.

Municipal Separate Storm Sewer (MS4) - a conveyance or system of conveyances (including roads with drainage systems, municipal streets, catch basins, curbs, gutters, ditches, man-made channels, or storm drains):

- (i) Owned or operated by a State, city, town, borough, county, parish, district, association, or other public body (created by or pursuant to State law) having jurisdiction over disposal of sewage, industrial wastes, stormwater, or other wastes, including special districts under State law such as a sewer district, flood control district or drainage district, or similar entity, or an Indian tribe or an authorized Indian tribal organization, or a designated and approved management agency under section 208 of the CWA that discharges to surface waters of the State;
- (ii) Designed or used for collecting or conveying stormwater;
- (iii) Which is not a combined sewer, and
- (iv) Which is not part of a Publicly Owned Treatment Works (POTW) as defined at 40 CFR 122.2.

National Pollutant Discharge Elimination System (NPDES) - means the national system for the issuance of wastewater and stormwater permits under the Federal Water Pollution Control Act (Clean Water Act).

Natural Buffer –means an undisturbed area with natural cover running along a surface water (e.g. wetland, stream, river, lake, etc.).

New Development – means any land disturbance that does not meet the definition of Redevelopment Activity included in this appendix.

New York State Erosion and Sediment Control Certificate Program – a certificate program that establishes and maintains a process to identify and recognize individuals who are capable of developing, designing, inspecting and maintaining erosion and sediment control plans on projects that disturb soils in New York State. The certificate program is administered by the New York State Conservation District Employees Association.

NOI Acknowledgment Letter - means the letter that the Department sends to an owner or operator to acknowledge the Department's receipt and acceptance of a complete Notice of Intent. This letter documents the owner's or operator's authorization to discharge in accordance with the general permit for stormwater discharges from *construction activity*.

Nonpoint Source - means any source of water pollution or pollutants which is not a discrete conveyance or *point source* permitted pursuant to Title 7 or 8 of Article 17 of the Environmental Conservation Law (see ECL Section 17-1403).

Overbank –means flow events that exceed the capacity of the stream channel and spill out into the adjacent floodplain.

Owner or Operator - means the person, persons or legal entity which owns or leases the property on which the *construction activity* is occurring; an entity that has operational control over the construction plans and specifications, including the ability to make modifications to the plans and specifications; and/or an entity that has day-to-day operational control of those activities at a project that are necessary to ensure compliance with the permit conditions.

Performance Criteria – means the design criteria listed under the "Required Elements" sections in Chapters 5, 6 and 10 of the technical standard, New York State Stormwater Management Design Manual, dated January 2015. It does not include the Sizing Criteria (i.e. WQv, RRv, Cpv, Qp and Qf) in Part I.C.2. of the permit.

Point Source - means any discernible, confined and discrete conveyance, including but not limited to any pipe, ditch, channel, tunnel, conduit, well, discrete fissure, container, rolling stock, concentrated animal feeding operation, vessel or other floating craft, or landfill leachate collection system from which *pollutants* are or may be discharged.

Pollutant - means dredged spoil, filter backwash, solid waste, incinerator residue, sewage, garbage, sewage sludge, munitions, chemical wastes, biological materials, radioactive materials, heat, wrecked or discarded equipment, rock, sand and industrial, municipal, agricultural waste and ballast discharged into water; which may cause or might reasonably be expected to cause pollution of the waters of the state in contravention of the standards or guidance values adopted as provided in 6 NYCRR Parts 700 et seq.

Qualified Inspector - means a person that is knowledgeable in the principles and practices of erosion and sediment control, such as a licensed Professional Engineer, Certified Professional in Erosion and Sediment Control (CPESC), Registered Landscape Architect, New York State Erosion and Sediment Control Certificate Program holder or other Department endorsed individual(s).

It can also mean someone working under the direct supervision of, and at the same company as, the licensed Professional Engineer or Registered Landscape Architect, provided that person has training in the principles and practices of erosion and sediment control. Training in the principles and practices of erosion and sediment control means that the individual working under the direct supervision of the licensed Professional Engineer or Registered Landscape Architect has received four (4) hours of Department endorsed training in proper erosion and sediment control principles from a Soil and Water Conservation District, or other Department endorsed entity. After receiving the initial training, the individual working under the direct supervision of the licensed Professional Engineer or Registered Landscape Architect shall receive four (4) hours of training every three (3) years.

It can also mean a person that meets the *Qualified Professional* qualifications in addition to the *Qualified Inspector* qualifications.

Note: Inspections of any post-construction stormwater management practices that include structural components, such as a dam for an impoundment, shall be performed by a licensed Professional Engineer.

Qualified Professional - means a person that is knowledgeable in the principles and practices of stormwater management and treatment, such as a licensed Professional Engineer, Registered Landscape Architect or other Department endorsed individual(s). Individuals preparing SWPPPs that require the post-construction stormwater management practice component must have an understanding of the principles of hydrology, water quality management practice design, water quantity control design, and, in many cases, the principles of hydraulics. All components of the SWPPP that involve the practice of engineering, as defined by the NYS Education Law (see Article 145), shall be prepared by, or under the direct supervision of, a professional engineer licensed to practice in the State of New York.

Redevelopment Activity(ies) – means the disturbance and reconstruction of existing impervious area, including impervious areas that were removed from a project site within five (5) years of preliminary project plan submission to the local government (i.e. site plan, subdivision, etc.).

Regulated, Traditional Land Use Control MS4 - means a city, town or village with land use control authority that is authorized to discharge under New York State DEC's

SPDES General Permit For Stormwater Discharges from Municipal Separate Stormwater Sewer Systems (MS4s) or the City of New York's Individual SPDES Permit for their Municipal Separate Storm Sewer Systems (NY-0287890).

Routine Maintenance Activity - means *construction activity* that is performed to maintain the original line and grade, hydraulic capacity, or original purpose of a facility, including, but not limited to:

- Re-grading of gravel roads or parking lots,
- Cleaning and shaping of existing roadside ditches and culverts that maintains the approximate original line and grade, and hydraulic capacity of the ditch,
- Cleaning and shaping of existing roadside ditches that does not maintain the approximate original grade, hydraulic capacity and purpose of the ditch if the changes to the line and grade, hydraulic capacity or purpose of the ditch are installed to improve water quality and quantity controls (e.g. installing grass lined ditch),
- Placement of aggregate shoulder backing that stabilizes the transition between the road shoulder and the ditch or *embankment*,
- Full depth milling and filling of existing asphalt pavements, replacement of concrete pavement slabs, and similar work that does not expose soil or disturb the bottom six (6) inches of subbase material.
- Long-term use of equipment storage areas at or near highway maintenance facilities.
- Removal of sediment from the edge of the highway to restore a previously existing sheet-flow drainage connection from the highway surface to the highway ditch or *embankment*,
- Existing use of Canal Corp owned upland disposal sites for the canal, and
- Replacement of curbs, gutters, sidewalks and guide rail posts.

Site limitations – means site conditions that prevent the use of an infiltration technique and or infiltration of the total WQv. Typical site limitations include: seasonal high groundwater, shallow depth to bedrock, and soils with an infiltration rate less than 0.5 inches/hour. The existence of site limitations shall be confirmed and documented using actual field testing (i.e. test pits, soil borings, and infiltration test) or using information from the most current United States Department of Agriculture (USDA) Soil Survey for the County where the project is located.

Sizing Criteria – means the criteria included in Part I.C.2 of the permit that are used to size post-construction stormwater management control practices. The criteria include; Water Quality Volume (WQv), Runoff Reduction Volume (RRv), Channel Protection Volume (Cpv), *Overbank* Flood (Qp), and Extreme Flood (Qf).

State Pollutant Discharge Elimination System (SPDES) - means the system established pursuant to Article 17 of the ECL and 6 NYCRR Part 750 for issuance of permits authorizing discharges to the waters of the state.

Steep Slope – means land area designated on the current United States Department of Agriculture ("USDA") Soil Survey as Soil Slope Phase "D", (provided the map unit name is inclusive of slopes greater than 25%), or Soil Slope Phase E or F, (regardless of the map unit name), or a combination of the three designations.

Streambank – as used in this permit, means the terrain alongside the bed of a creek or stream. The bank consists of the sides of the channel, between which the flow is confined.

Stormwater Pollution Prevention Plan (SWPPP) – means a project specific report, including construction drawings, that among other things: describes the construction activity(ies), identifies the potential sources of pollution at the *construction site*; describes and shows the stormwater controls that will be used to control the pollutants (i.e. erosion and sediment controls; for many projects, includes post-construction stormwater management controls); and identifies procedures the *owner or operator* will implement to comply with the terms and conditions of the permit. See Part III of the permit for a complete description of the information that must be included in the SWPPP.

Surface Waters of the State - shall be construed to include lakes, bays, sounds, ponds, impounding reservoirs, springs, rivers, streams, creeks, estuaries, marshes, inlets, canals, the Atlantic ocean within the territorial seas of the state of New York and all other bodies of surface water, natural or artificial, inland or coastal, fresh or salt, public or private (except those private waters that do not combine or effect a junction with natural surface waters), which are wholly or partially within or bordering the state or within its jurisdiction. Waters of the state are further defined in 6 NYCRR Parts 800 to 941.

Temporarily Ceased – means that an existing disturbed area will not be disturbed again within 14 calendar days of the previous soil disturbance.

Temporary Stabilization - means that exposed soil has been covered with material(s) as set forth in the technical standard, New York Standards and Specifications for Erosion and Sediment Control, to prevent the exposed soil from eroding. The materials can include, but are not limited to, mulch, seed and mulch, and erosion control mats (e.g. jute twisted yarn, excelsior wood fiber mats).

Total Maximum Daily Loads (TMDLs) - A TMDL is the sum of the allowable loads of a single pollutant from all contributing point and *nonpoint sources*. It is a calculation of the maximum amount of a pollutant that a waterbody can receive on a daily basis and still meet *water quality standards*, and an allocation of that amount to the pollutant's sources. A TMDL stipulates wasteload allocations (WLAs) for *point source* discharges, load allocations (LAs) for *nonpoint sources*, and a margin of safety (MOS).

Trained Contractor - means an employee from the contracting (construction) company, identified in Part III.A.6., that has received four (4) hours of Department endorsed

training in proper erosion and sediment control principles from a Soil and Water Conservation District, or other Department endorsed entity. After receiving the initial training, the *trained contractor* shall receive four (4) hours of training every three (3) years.

It can also mean an employee from the contracting (construction) company, identified in Part III.A.6., that meets the *qualified inspector* qualifications (e.g. licensed Professional Engineer, Certified Professional in Erosion and Sediment Control (CPESC), Registered Landscape Architect, New York State Erosion and Sediment Control Certificate Program holder, or someone working under the direct supervision of, and at the same company as, the licensed Professional Engineer or Registered Landscape Architect, provided they have received four (4) hours of Department endorsed training in proper erosion and sediment control principles from a Soil and Water Conservation District, or other Department endorsed entity).

The *trained contractor* is responsible for the day to day implementation of the SWPPP.

Uniform Procedures Act (UPA) Permit - means a permit required under 6 NYCRR Part 621 of the Environmental Conservation Law (ECL), Article 70.

Water Quality Standard - means such measures of purity or quality for any waters in relation to their reasonable and necessary use as promulgated in 6 NYCRR Part 700 et seq.

APPENDIX B – Required SWPPP Components by Project Type

Table 1 Construction Activities that Require the Preparation of a SWPPP That Only Includes Erosion and Sediment Controls

The following construction activities that involve soil disturbances of one (1) or more acres of land, but less than five (5) acres:

- Single family home <u>not</u> located in one of the watersheds listed in Appendix C or <u>not</u> directly discharging to one of the 303(d) segments listed in Appendix E
- Single family residential subdivisions with 25% or less impervious cover at total site build-out and <u>not located in one of the watersheds listed in Appendix C and not directly discharging to one of the 303(d) segments listed in Appendix E</u>
- Construction of a barn or other agricultural building, silo, stock yard or pen.

The following construction activities that involve soil disturbances between five thousand (5000) square feet and one (1) acre of land:

All construction activities located in the watersheds identified in Appendix D that involve soil disturbances between five thousand (5,000) square feet and one (1) acre of land.

- Installation of underground, linear utilities; such as gas lines, fiber-optic cable, cable TV, electric, telephone, sewer mains, and water mains
- Environmental enhancement projects, such as wetland mitigation projects, stormwater retrofits and stream restoration projects
- · Pond construction
- Linear bike paths running through areas with vegetative cover, including bike paths surfaced with an impervious cover
- · Cross-country ski trails and walking/hiking trails
- Sidewalk, bike path or walking path projects, surfaced with an impervious cover, that are not part of residential, commercial or institutional development;
- Sidewalk, bike path or walking path projects, surfaced with an impervious cover, that include incidental shoulder or curb work along an existing highway to support construction of the sidewalk, bike path or walking path.
- · Slope stabilization projects
- Slope flattening that changes the grade of the site, but does not significantly change the runoff characteristics

Table 1 (Continued) Construction Activities that Require the Preparation of a SWPPP

THAT ONLY INCLUDES EROSION AND SEDIMENT CONTROLS

- · Spoil areas that will be covered with vegetation
- Vegetated open space projects (i.e. recreational parks, lawns, meadows, fields, downhill ski trails) excluding projects that alter hydrology from pre to post development conditions,
- Athletic fields (natural grass) that do not include the construction or reconstruction of *impervious* area and do not alter hydrology from pre to post development conditions
- Demolition project where vegetation will be established, and no redevelopment is planned
- Overhead electric transmission line project that does not include the construction of permanent access roads or parking areas surfaced with *impervious cover*
- Structural practices as identified in Table II in the "Agricultural Management Practices Catalog for Nonpoint Source Pollution in New York State", excluding projects that involve soil disturbances of greater than five acres and construction activities that include the construction or reconstruction of impervious area
- Temporary access roads, median crossovers, detour roads, lanes, or other temporary impervious areas that will be restored to pre-construction conditions once the construction activity is complete

Table 2

CONSTRUCTION ACTIVITIES THAT REQUIRE THE PREPARATION OF A SWPPP THAT INCLUDES POST-CONSTRUCTION STORMWATER MANAGEMENT PRACTICES

- Single family home located in one of the watersheds listed in Appendix C or *directly discharging* to one of the 303(d) segments listed in Appendix E
- · Single family home that disturbs five (5) or more acres of land
- Single family residential subdivisions located in one of the watersheds listed in Appendix C or directly discharging to one of the 303(d) segments listed in Appendix E
- Single family residential subdivisions that involve soil disturbances of between one (1) and five (5) acres of land with greater than 25% impervious cover at total site build-out
- Single family residential subdivisions that involve soil disturbances of five (5) or more acres of land, and single family residential subdivisions that involve soil disturbances of less than five (5) acres that are part of a larger common plan of development or sale that will ultimately disturb five or more acres of land
- Multi-family residential developments; includes duplexes, townhomes, condominiums, senior housing complexes, apartment complexes, and mobile home parks
- Airports
- · Amusement parks
- · Breweries, cideries, and wineries, including establishments constructed on agricultural land
- Campgrounds
- Cemeteries that include the construction or reconstruction of impervious area (>5% of disturbed area) or alter the hydrology from pre to post development conditions
- · Commercial developments
- Churches and other places of worship
- Construction of a barn or other agricultural building (e.g. silo) and structural practices as identified in Table II in the "Agricultural Management Practices Catalog for Nonpoint Source Pollution in New York State" that include the construction or reconstruction of *impervious area*, excluding projects that involve soil disturbances of less than five acres.
- Golf courses
- · Institutional development; includes hospitals, prisons, schools and colleges
- Industrial facilities; includes industrial parks
- Landfills
- Municipal facilities; includes highway garages, transfer stations, office buildings, POTW's, water treatment plants, and water storage tanks
- Office complexes
- · Playgrounds that include the construction or reconstruction of impervious area
- · Sports complexes
- Racetracks; includes racetracks with earthen (dirt) surface
- Road construction or reconstruction, including roads constructed as part of the construction activities listed in Table 1

Table 2 (Continued)

CONSTRUCTION ACTIVITIES THAT REQUIRE THE PREPARATION OF A SWPPP THAT INCLUDES POST-CONSTRUCTION STORMWATER MANAGEMENT PRACTICES

- Parking lot construction or reconstruction, including parking lots constructed as part of the construction activities listed in Table 1
- Athletic fields (natural grass) that include the construction or reconstruction of impervious area (>5% of disturbed area) or *alter the hydrology from pre to post development* conditions
- Athletic fields with artificial turf
- Permanent access roads, parking areas, substations, compressor stations and well drilling pads, surfaced with *impervious cover*, and constructed as part of an over-head electric transmission line project, wind-power project, cell tower project, oil or gas well drilling project, sewer or water main project or other linear utility project
- Sidewalk, bike path or walking path projects, surfaced with an impervious cover, that are part of a residential, commercial or institutional development
- Sidewalk, bike path or walking path projects, surfaced with an impervious cover, that are part of a highway construction or reconstruction project
- All other construction activities that include the construction or reconstruction of *impervious area* or alter the hydrology from pre to post development conditions, and are not listed in Table 1

APPENDIX C – Watersheds Requiring Enhanced Phosphorus Removal

Watersheds where *owners or operators* of construction activities identified in Table 2 of Appendix B must prepare a SWPPP that includes post-construction stormwater management practices designed in conformance with the Enhanced Phosphorus Removal Standards included in the technical standard, New York State Stormwater Management Design Manual ("Design Manual").

- Entire New York City Watershed located east of the Hudson River Figure 1
- Onondaga Lake Watershed Figure 2
- Greenwood Lake Watershed -Figure 3
- Oscawana Lake Watershed Figure 4
- Kinderhook Lake Watershed Figure 5

Figure 1 - New York City Watershed East of the Hudson

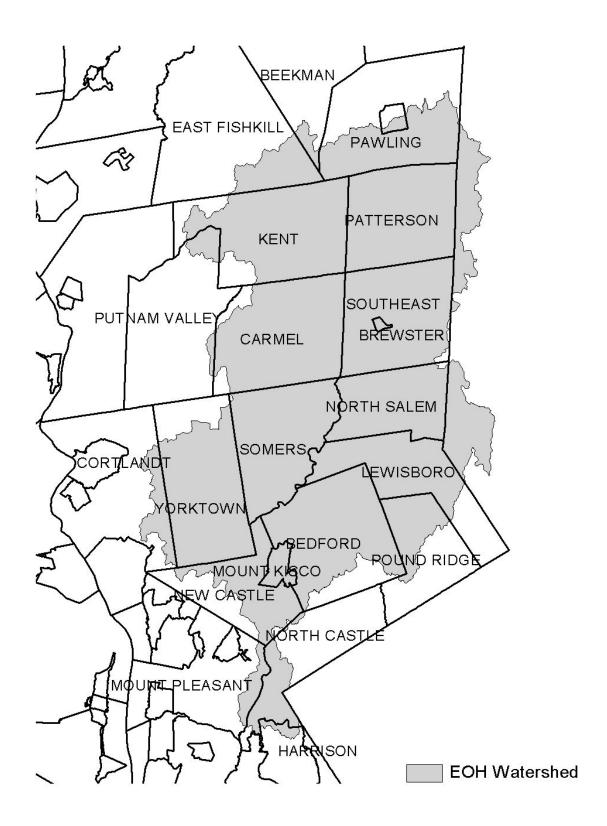


Figure 2 - Onondaga Lake Watershed



Figure 3 - Greenwood Lake Watershed

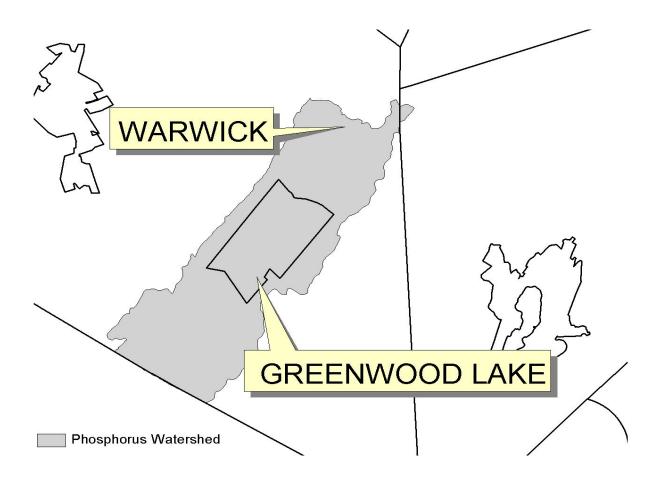


Figure 4 - Oscawana Lake Watershed

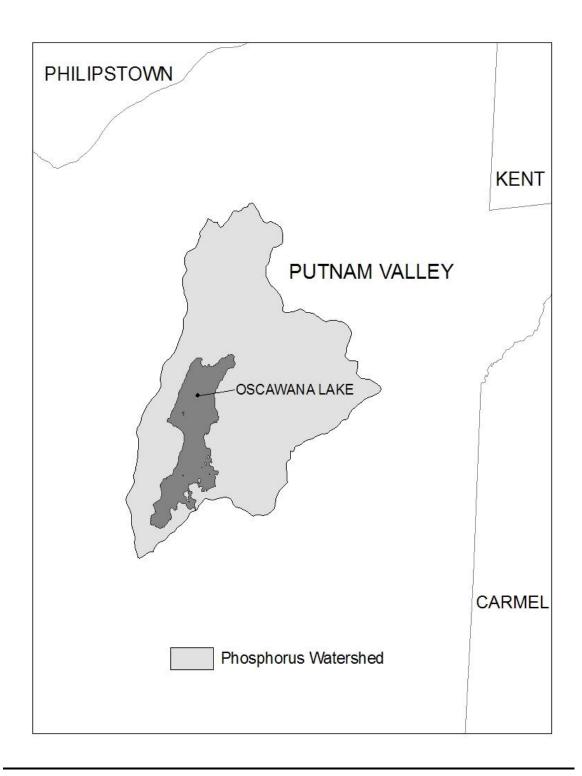
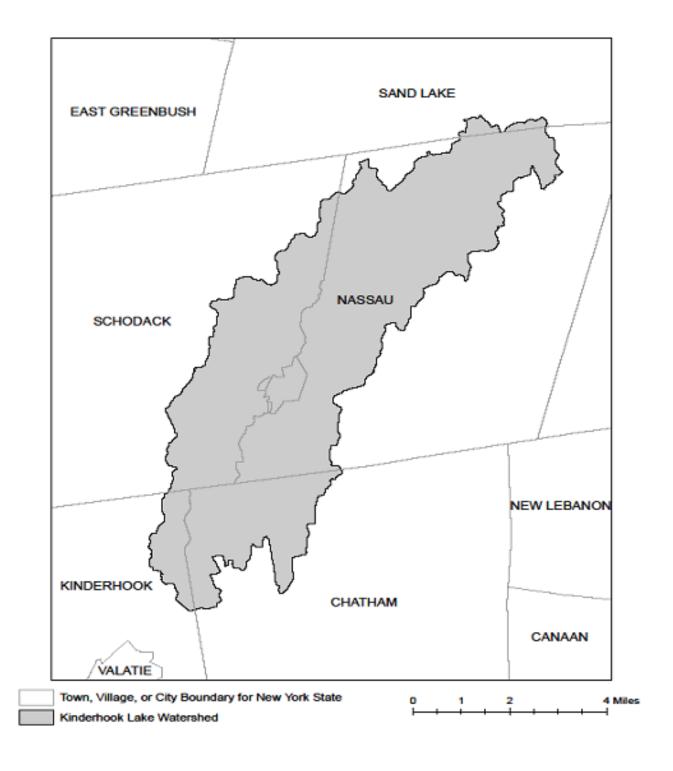


Figure 5 - Kinderhook Lake Watershed



APPENDIX D - Watersheds with Lower Disturbance Threshold

Watersheds where *owners or operators* of construction activities that involve soil disturbances between five thousand (5000) square feet and one (1) acre of land must obtain coverage under this permit.

Entire New York City Watershed that is located east of the Hudson River - See Figure 1 in Appendix C

APPENDIX E – 303(d) Segments Impaired by Construction Related Pollutant(s)

List of 303(d) segments impaired by pollutants related to *construction activity* (e.g. silt, sediment or nutrients). The list was developed using "The Final New York State 2016 Section 303(d) List of Impaired Waters Requiring a TMDL/Other Strategy" dated November 2016. *Owners or operators* of single family home and single family residential subdivisions with 25% or less total impervious cover at total site build-out that involve soil disturbances of one or more acres of land, but less than 5 acres, and *directly discharge* to one of the listed segments below shall prepare a SWPPP that includes post-construction stormwater management practices designed in conformance with the New York State Stormwater Management Design Manual ("Design Manual"), dated January 2015.

COUNTY	WATERBODY	POLLUTANT	
Albany	Ann Lee (Shakers) Pond, Stump Pond	Nutrients	
Albany	Basic Creek Reservoir	Nutrients	
Allegany	Amity Lake, Saunders Pond	Nutrients	
Bronx	Long Island Sound, Bronx	Nutrients	
Bronx	Van Cortlandt Lake	Nutrients	
Broome	Fly Pond, Deer Lake, Sky Lake	Nutrients	
Broome	Minor Tribs to Lower Susquehanna (north)	Nutrients	
Broome	Whitney Point Lake/Reservoir	Nutrients	
Cattaraugus	Allegheny River/Reservoir	Nutrients	
Cattaraugus	Beaver (Alma) Lake	Nutrients	
Cattaraugus	Case Lake	Nutrients	
Cattaraugus	Linlyco/Club Pond	Nutrients	
Cayuga	Duck Lake	Nutrients	
Cayuga	Little Sodus Bay	Nutrients	
Chautauqua	Bear Lake	Nutrients	
Chautauqua	Chadakoin River and tribs	Nutrients	
Chautauqua	Chautauqua Lake, North	Nutrients	
Chautauqua	Chautauqua Lake, South	Nutrients	
Chautauqua	Findley Lake	Nutrients	
Chautauqua	Hulburt/Clymer Pond	Nutrients	
Clinton	Great Chazy River, Lower, Main Stem	Silt/Sediment	
Clinton	Lake Champlain, Main Lake, Middle	Nutrients	
Clinton	Lake Champlain, Main Lake, North	Nutrients	
Columbia	Kinderhook Lake	Nutrients	
Columbia	Robinson Pond	Nutrients	
Cortland	Dean Pond	Nutrients	

Dutchess	Fall Kill and tribs	Nutrients
Dutchess	Hillside Lake	Nutrients
Dutchess	Wappingers Lake	Nutrients
Dutchess	Wappingers Lake	Silt/Sediment
Erie	Beeman Creek and tribs	Nutrients
Erie	Ellicott Creek, Lower, and tribs	Silt/Sediment
Erie	Ellicott Creek, Lower, and tribs	Nutrients
Erie	Green Lake	Nutrients
Erie	Little Sister Creek, Lower, and tribs	Nutrients
Erie	Murder Creek, Lower, and tribs	Nutrients
Erie	Rush Creek and tribs	Nutrients
Erie	Scajaquada Creek, Lower, and tribs	Nutrients
Erie	Scajaquada Creek, Middle, and tribs	Nutrients
Erie	Scajaquada Creek, Upper, and tribs	Nutrients
Erie	South Branch Smoke Cr, Lower, and tribs	Silt/Sediment
Erie	South Branch Smoke Cr, Lower, and tribs	Nutrients
Essex	Lake Champlain, Main Lake, South	Nutrients
Essex	Lake Champlain, South Lake	Nutrients
Essex	Willsboro Bay	Nutrients
Genesee	Bigelow Creek and tribs	Nutrients
Genesee	Black Creek, Middle, and minor tribs	Nutrients
Genesee	Black Creek, Upper, and minor tribs	Nutrients
Genesee	Bowen Brook and tribs	Nutrients
Genesee	LeRoy Reservoir	Nutrients
Genesee	Oak Orchard Cr, Upper, and tribs	Nutrients
Genesee	Tonawanda Creek, Middle, Main Stem	Nutrients
Greene	Schoharie Reservoir	Silt/Sediment
Greene	Sleepy Hollow Lake	Silt/Sediment
Herkimer	Steele Creek tribs	Silt/Sediment
Herkimer	Steele Creek tribs	Nutrients
Jefferson	Moon Lake	Nutrients
Kings	Hendrix Creek	Nutrients
Kings	Prospect Park Lake	Nutrients
Lewis	Mill Creek/South Branch, and tribs	Nutrients
Livingston	Christie Creek and tribs	Nutrients
Livingston	Conesus Lake	Nutrients
Livingston	Mill Creek and minor tribs	Silt/Sediment
Monroe	Black Creek, Lower, and minor tribs	Nutrients
Monroe	Buck Pond	Nutrients
Monroe	Cranberry Pond Nutrients	

Monroe	Lake Ontario Shoreline, Western	Nutrients
Monroe	Long Pond	Nutrients
Monroe	Mill Creek and tribs	Nutrients
Monroe	Mill Creek/Blue Pond Outlet and tribs	Nutrients
Monroe	Minor Tribs to Irondequoit Bay	Nutrients
Monroe	Rochester Embayment - East	Nutrients
Monroe	Rochester Embayment - West	Nutrients
Monroe	Shipbuilders Creek and tribs	Nutrients
Monroe	Thomas Creek/White Brook and tribs	Nutrients
Nassau	Beaver Lake	Nutrients
Nassau	Camaans Pond	Nutrients
Nassau	East Meadow Brook, Upper, and tribs	Silt/Sediment
Nassau	East Rockaway Channel	Nutrients
Nassau	Grant Park Pond	Nutrients
Nassau	Hempstead Bay	Nutrients
Nassau	Hempstead Lake	Nutrients
Nassau	Hewlett Bay	Nutrients
Nassau	Hog Island Channel	Nutrients
Nassau	Long Island Sound, Nassau County Waters	Nutrients
Nassau	Massapequa Creek and tribs	Nutrients
Nassau	Milburn/Parsonage Creeks, Upp, and tribs	Nutrients
Nassau	Reynolds Channel, west	Nutrients
Nassau	Tidal Tribs to Hempstead Bay	Nutrients
Nassau	Tribs (fresh) to East Bay	Nutrients
Nassau	Tribs (fresh) to East Bay	Silt/Sediment
Nassau	Tribs to Smith/Halls Ponds	Nutrients
Nassau	Woodmere Channel	Nutrients
New York	Harlem Meer	Nutrients
New York	The Lake in Central Park	Nutrients
Niagara	Bergholtz Creek and tribs	Nutrients
Niagara	Hyde Park Lake	Nutrients
Niagara	Lake Ontario Shoreline, Western	Nutrients
Niagara	Lake Ontario Shoreline, Western	Nutrients
Oneida	Ballou, Nail Creeks and tribs	Nutrients
Onondaga	Harbor Brook, Lower, and tribs	Nutrients
Onondaga	Ley Creek and tribs	Nutrients
Onondaga	Minor Tribs to Onondaga Lake	Nutrients
Onondaga	Ninemile Creek, Lower, and tribs	Nutrients
Onondaga	Onondaga Creek, Lower, and tribs	Nutrients
Onondaga	Onondaga Creek, Middle, and tribs Nutrients	

Onondaga	Onondaga Lake, northern end	Nutrients
Onondaga	Onondaga Lake, southern end	Nutrients
Ontario	Great Brook and minor tribs	Silt/Sediment
Ontario	Great Brook and minor tribs	Nutrients
Ontario	Hemlock Lake Outlet and minor tribs	Nutrients
Ontario	Honeoye Lake	Nutrients
Orange	Greenwood Lake	Nutrients
Orange	Monhagen Brook and tribs	Nutrients
Orange	Orange Lake	Nutrients
Orleans	Lake Ontario Shoreline, Western	Nutrients
Orleans	Lake Ontario Shoreline, Western	Nutrients
Oswego	Lake Neatahwanta	Nutrients
Oswego	Pleasant Lake	Nutrients
Putnam	Bog Brook Reservoir	Nutrients
Putnam	Boyd Corners Reservoir	Nutrients
Putnam	Croton Falls Reservoir	Nutrients
Putnam	Diverting Reservoir	Nutrients
Putnam	East Branch Reservoir	Nutrients
Putnam	Lake Carmel	Nutrients
Putnam	Middle Branch Reservoir	Nutrients
Putnam	Oscawana Lake	Nutrients
Putnam	Palmer Lake	Nutrients
Putnam	West Branch Reservoir	Nutrients
Queens	Bergen Basin	Nutrients
Queens	Flushing Creek/Bay	Nutrients
Queens	Jamaica Bay, Eastern, and tribs (Queens)	Nutrients
Queens	Kissena Lake	Nutrients
Queens	Meadow Lake	Nutrients
Queens	Willow Lake	Nutrients
Rensselaer	Nassau Lake	Nutrients
Rensselaer	Snyders Lake	Nutrients
Richmond	Grasmere Lake/Bradys Pond	Nutrients
Rockland	Congers Lake, Swartout Lake	Nutrients
Rockland	Rockland Lake	Nutrients
Saratoga	Ballston Lake	Nutrients
Saratoga	Dwaas Kill and tribs	Silt/Sediment
Saratoga	Dwaas Kill and tribs	Nutrients
Saratoga	Lake Lonely	Nutrients
Saratoga	Round Lake	Nutrients
Saratoga	Tribs to Lake Lonely Nutrients	

Schenectady	Collins Lake	Nutrients
Schenectady	Duane Lake	Nutrients
Schenectady	Mariaville Lake	Nutrients
Schoharie	Engleville Pond	Nutrients
Schoharie	Summit Lake	Nutrients
Seneca	Reeder Creek and tribs	Nutrients
St.Lawrence	Black Lake Outlet/Black Lake	Nutrients
St.Lawrence	Fish Creek and minor tribs	Nutrients
Steuben	Smith Pond	Nutrients
Suffolk	Agawam Lake	Nutrients
Suffolk	Big/Little Fresh Ponds	Nutrients
Suffolk	Canaan Lake	Silt/Sediment
Suffolk	Canaan Lake	Nutrients
Suffolk	Flanders Bay, West/Lower Sawmill Creek	Nutrients
Suffolk	Fresh Pond	Nutrients
Suffolk	Great South Bay, East	Nutrients
Suffolk	Great South Bay, Middle	Nutrients
Suffolk	Great South Bay, West	Nutrients
Suffolk	Lake Ronkonkoma	Nutrients
Suffolk	Long Island Sound, Suffolk County, West	Nutrients
Suffolk	Mattituck (Marratooka) Pond	Nutrients
Suffolk	Meetinghouse/Terrys Creeks and tribs	Nutrients
Suffolk	Mill and Seven Ponds	Nutrients
Suffolk	Millers Pond	Nutrients
Suffolk	Moriches Bay, East	Nutrients
Suffolk	Moriches Bay, West	Nutrients
Suffolk	Peconic River, Lower, and tidal tribs	Nutrients
Suffolk	Quantuck Bay	Nutrients
Suffolk	Shinnecock Bay and Inlet	Nutrients
Suffolk	Tidal tribs to West Moriches Bay	Nutrients
Sullivan	Bodine, Montgomery Lakes	Nutrients
Sullivan	Davies Lake	Nutrients
Sullivan	Evens Lake	Nutrients
Sullivan	Pleasure Lake	Nutrients
Tompkins	Cayuga Lake, Southern End Nutrients	
Tompkins	Cayuga Lake, Southern End Silt/Sediment	
Tompkins	Owasco Inlet, Upper, and tribs Nutrients	
Ulster	Ashokan Reservoir Silt/Sediment	
Ulster	Esopus Creek, Upper, and minor tribs Silt/Sediment	
Warren	Hague Brook and tribs Silt/Sediment	

Warren	Huddle/Finkle Brooks and tribs	Silt/Sediment
Warren	Indian Brook and tribs	Silt/Sediment
Warren	Lake George	Silt/Sediment
Warren	Tribs to L.George, Village of L George	Silt/Sediment
Washington	Cossayuna Lake	Nutrients
Washington	Lake Champlain, South Bay	Nutrients
Washington	Tribs to L.George, East Shore	Silt/Sediment
Washington	Wood Cr/Champlain Canal and minor tribs	Nutrients
Wayne	Port Bay	Nutrients
Westchester	Amawalk Reservoir	Nutrients
Westchester	Blind Brook, Upper, and tribs	Silt/Sediment
Westchester	Cross River Reservoir	Nutrients
Westchester	Lake Katonah	Nutrients
Westchester	Lake Lincolndale	Nutrients
Westchester	Lake Meahagh	Nutrients
Westchester	Lake Mohegan	Nutrients
Westchester	Lake Shenorock	Nutrients
Westchester	Long Island Sound, Westchester (East)	Nutrients
Westchester	Mamaroneck River, Lower	Silt/Sediment
Westchester	Mamaroneck River, Upper, and minor tribs	Silt/Sediment
Westchester	Muscoot/Upper New Croton Reservoir	Nutrients
Westchester	New Croton Reservoir	Nutrients
Westchester	Peach Lake	Nutrients
Westchester	Reservoir No.1 (Lake Isle)	Nutrients
Westchester	Saw Mill River, Lower, and tribs	Nutrients
Westchester	Saw Mill River, Middle, and tribs	Nutrients
Westchester	Sheldrake River and tribs	Silt/Sediment
Westchester	Sheldrake River and tribs	Nutrients
Westchester	Silver Lake	Nutrients
Westchester	Teatown Lake	Nutrients
Westchester	Titicus Reservoir	Nutrients
Westchester	Truesdale Lake Nutrients	
Westchester	Wallace Pond Nutrients	
Wyoming	Java Lake Nutrients	
Wyoming	Silver Lake Nutrients	

APPENDIX F – List of NYS DEC Regional Offices

<u>Region</u>	COVERING THE FOLLOWING COUNTIES:	DIVISION OF ENVIRONMENTAL PERMITS (DEP) PERMIT ADMINISTRATORS	DIVISION OF WATER (DOW) WATER (SPDES) PROGRAM
1	NASSAU AND SUFFOLK	50 CIRCLE ROAD STONY BROOK, NY 11790 Tel. (631) 444-0365	50 CIRCLE ROAD STONY BROOK, NY 11790-3409 Tel. (631) 444-0405
2	BRONX, KINGS, NEW YORK, QUEENS AND RICHMOND	1 HUNTERS POINT PLAZA, 47-40 21ST ST. LONG ISLAND CITY, NY 11101-5407 TEL. (718) 482-4997	1 HUNTERS POINT PLAZA, 47-40 21ST ST. LONG ISLAND CITY, NY 11101-5407 TEL. (718) 482-4933
3	DUTCHESS, ORANGE, PUTNAM, ROCKLAND, SULLIVAN, ULSTER AND WESTCHESTER	21 SOUTH PUTT CORNERS ROAD NEW PALTZ, NY 12561-1696 TEL. (845) 256-3059	100 HILLSIDE AVENUE, SUITE 1W WHITE PLAINS, NY 10603 TEL. (914) 428 - 2505
4	ALBANY, COLUMBIA, DELAWARE, GREENE, MONTGOMERY, OTSEGO, RENSSELAER, SCHENECTADY AND SCHOHARIE	1150 NORTH WESTCOTT ROAD SCHENECTADY, NY 12306-2014 Tel. (518) 357-2069	1130 NORTH WESTCOTT ROAD SCHENECTADY, NY 12306-2014 Tel. (518) 357-2045
5	CLINTON, ESSEX, FRANKLIN, FULTON, HAMILTON, SARATOGA, WARREN AND WASHINGTON	1115 STATE ROUTE 86, Po Box 296 Ray Brook, Ny 12977-0296 Tel. (518) 897-1234	232 GOLF COURSE ROAD WARRENSBURG, NY 12885-1172 TEL. (518) 623-1200
6	HERKIMER, JEFFERSON, LEWIS, ONEIDA AND ST. LAWRENCE	STATE OFFICE BUILDING 317 WASHINGTON STREET WATERTOWN, NY 13601-3787 TEL. (315) 785-2245	STATE OFFICE BUILDING 207 GENESEE STREET UTICA, NY 13501-2885 TEL. (315) 793-2554
7	BROOME, CAYUGA, CHENANGO, CORTLAND, MADISON, ONONDAGA, OSWEGO, TIOGA AND TOMPKINS	615 ERIE BLVD. WEST SYRACUSE, NY 13204-2400 TEL. (315) 426-7438	615 ERIE BLVD. WEST SYRACUSE, NY 13204-2400 TEL. (315) 426-7500
8	CHEMUNG, GENESEE, LIVINGSTON, MONROE, ONTARIO, ORLEANS, SCHUYLER, SENECA, STEUBEN, WAYNE AND YATES	6274 EAST AVON-LIMA ROADAVON, NY 14414-9519 TEL. (585) 226-2466	6274 EAST AVON-LIMA RD. AVON, NY 14414-9519 TEL. (585) 226-2466
9	ALLEGANY, CATTARAUGUS, CHAUTAUQUA, ERIE, NIAGARA AND WYOMING	270 MICHIGAN AVENUE BUFFALO, NY 14203-2999 TEL. (716) 851-7165	270 MICHIGAN AVENUE BUFFALO, NY 14203-2999 TEL. (716) 851-7070



NEW YORK STATE DEPARTMENT OF ENVIRONMENTAL CONSERVATION SPDES GENERAL PERMIT FOR STORMWATER DISCHARGES

From

MUNICIPAL SEPARATE STORM SEWER SYSTEMS (MS4s)

Permit No. GP-0-15-003

Issued Pursuant to Article 17, Titles 7, 8 and Article 70 of the Environmental Conservation Law

Effective Date: May 1, 2015 Expiration Date: April 30, 2017

Modification Dates

July 15, 2015 - Correction of Table IX.C and Appendix 2 to reflect GP-0-10-002 October 2011 Modification

January 13, 2016 - Additional reporting for covered entities in the watersheds listed in Part IX

Stu Fox

Deputy Chief Permit Administrator

Authorized Signature

1 / 12 / 16

Date

Address: NYS DEC

Division of Environmental Permits

625 Broadway, 4th Floor Albany, N.Y. 12233-17

PREFACE

Pursuant to Section 402 of the Clean Water Act ("CWA"), operators of *small municipal separate* storm sewer systems ("small MS4s"), located in *urbanized areas* ("UA") and those additionally designated by New York State are unlawful unless they are authorized by a *National Pollutant* Discharge Elimination System ("NPDES") permit or by a state permit program. New York's State Pollutant Discharge Elimination System ("SPDES") is an NPDES-approved program with permits issued in accordance with the Environmental Conservation Law ("ECL").

Only those *small MS4 operators* who *develop* and *implement* a *stormwater management program* (SWMP) and obtain permit coverage in accordance with Part II of this *SPDES general permit* are authorized to *discharge stormwater* from their *small MS4* under this *SPDES general permit*.

A covered entity authorized under GP-0-10-002 as of the effective date of GP-0-15-003, shall be permitted to discharge in accordance with the renewed permit, GP-0-15-003, upon the submission of their Annual Report, unless otherwise notified by the *Department*.

An *operator* not authorized under GP-0-15-003 may¹ obtain coverage under this *SPDES general permit* by submitting a Notice of Intent (NOI) to the address provided on the NOI form. For newly regulated MS4s, authorization under this *SPDES general permit* is effective upon written notification from the *Department* of the receipt of a complete NOI. Copies of this *SPDES general permit* and the NOI for New York are available by calling (518) 402 - 8109 or at any Department of Environmental Conservation (*Department*) regional office (Appendix A). They are also available on the *Department*'s website:

http://www.dec.ny.gov/permits/6045.html

Submitting an NOI is an affirmation that an initial SWMP has been developed and will be implemented in accordance with the terms of this SPDES general permit.

* Note: all italicized words within this SPDES general permit are defined in Part X. Acronyms and Definitions.

¹ The term "may is used to recognize that there are circumstances under which the *operator* is ineligible for coverage under this *g SPDES general permit* because of exclusionary provisions of this permit. *Operators* that are excluded from coverage under this *SPDES general permit* as provided for in Part I, for example, are not authorized to *discharge* under this permit. This clarification also applies to situations in which an NOI has been submitted; submission of an NOI by an entity excluded from *SPDES general permit* coverage does not authorize the *small MS4* to *discharge stormwater* runoff under the authority of this *SPDES general permit*.

NEW YORK STATE DEPARTMENT OF ENVIRONMENTAL CONSERVATION SPDES GENERAL PERMIT FOR DISCHARGES FROM SMALL MUNICIPAL SEPARATE STORM SEWER SYSTEMS (MS4s)

Table of Contents

Part I.	PERMIT COVERAGE AND LIMITATIONS	7
A.	Permit Application	7
B.	Limitations on Coverage	8
C.	Exemption Criteria	8
Part II.	OBTAINING PERMIT COVERAGE	9
A.	Permit coverage is obtained by submission of a complete and accurate Notice of In 9	ntent.
B.	Permit coverage is public noticed by the Department	9
C. (Co	Continuance of Permit Coverage for Covered Entities Authorized by GP-0-10-002 ntinuing Covered Entities)	
D. MS	Permit Coverage for Covered Entities Newly Designated Under GP-0-15-003 (Sm 4s not Previously Authorized by GP-0-10-002)	
E	Small MS4s Not Required to Gain Coverage	10
F.	Extension of Permit Coverage to Covered Entity's Full Jurisdiction	10
G.	Single Entity to Cover the MS4	11
Part III	I. SPECIAL CONDITIONS	11
A.	Discharge Compliance with Water Quality Standards	11
B.	Impaired Waters	12
Part IV	/. Stormwater Management Program (SWMP) Requirements	15
A.	SWMP Background	15
B.	Cooperation Between Covered Entities Encouraged	15
C.	SWMP Coverage Area	16
D. 002	SWMP Development and Implementation for Covered entities Authorized by GP-(Continuing Covered entities)	
E. MS	SWMP Development and Implementation for Newly Regulated Covered entities (4s not Previously Authorized by GP-0-10-002)	
F.	Minimum Control Measures	17
G.	Reliance Upon Third Parties	18
	. PROGRAM ASSESSMENT, RECORD KEEPING, REPORTING AND CERTIFICATION REMENTS	19

A.	Assessment	19
B.	Recordkeeping	19
C.	Annual Reporting	19
D.	Interim Progress Reporting	22
E.	Annual Report Certification	22
Part VI.	. STANDARD PERMIT CONDITIONS	24
A.	General Authority to Enforce	24
B.	Duty To Comply	24
C.	Enforcement	24
D.	Continuation of the Expired SPDES General Permit	24
E.	Technology Standards	24
F.	Need To Halt or Reduce Activity Not a Defense	25
G.	Duty to Mitigate	25
H.	Duty to Provide Information	25
I.	Other Information	25
J.	Signatory Requirements	25
K.	Penalties for Falsification of Reports	27
L.	Oil and Hazardous Substance Liability	27
M.	Property Rights	27
N.	Severability	27
O.	Requiring an Individual Permit or an Alternative General Permit	27
P.	Other State Environmental Laws	28
Q.	Proper Operation and Maintenance	28
R.	Inspection and Entry	29
S.	Permit Actions	29
T.	Anticipated noncompliance	29
U.	Permit Transfers	29
Part VII	I. MINIMUM CONTROL MEASURES - TRADITIONAL LAND USE CONTROL	30
A.	Traditional Land-Use Control MS4 Minimum Control Measures (MCMs)	30
	III. MINIMUM CONTROL MEASURES - TRADITIONAL NON-LAND USE CONTROL AND	
TRADIT	TONAL MS4s	51
A. Mea	Traditional Non-Land Use Control and Non-traditional MS4 Minimum Control sures (MCMs)	51
ivica	butes (141C141s)	51

Part IX	. WATERSHED IMPROVEMENT STRATEGY REQUIREMENTS	70
A.	New York City East of Hudson Watershed MS4s - (Mapped in Appendix 3)	71
B.	Other Phosphorus Watershed MS4s (Mapped in Appendices 4, 5, and 10)	77
C.	Pathogen Impaired Watershed MS4s (Mapped in Appendix 6, 7 and 9)	80
D.	Nitrogen Watershed MS4s (Mapped in Appendix 8)	86
Part X.	ACRONYMS AND DEFINITIONS	89
A. A	Acronym List	89
B. D	Definitions	89
Part XI	. RE-OPENER CLAUSE	100
APPEN	IDICES	101
APP	PENDIX 1. LIST OF NYS DEC REGIONAL OFFICES	101
APP	PENDIX 2. IMPAIRED SEGMENTS AND PRIMARY POLLUTANTS OF CONCE 102	ERN
	PENDIX 3. NEW YORK CITY WATERSHED EAST OF THE HUDSON RIVER TERSHED MAP	109
APP	PENDIX 4. ONONDAGA LAKE WATERSHED MAP	110
APP	PENDIX 5. GREENWOOD LAKE WATERSHED MAP	111
APP	PENDIX 6. OYSTER BAY WATERSHED MAP	112
APP	PENDIX 7. PECONIC ESTUARY PATHOGEN WATERSHED MAP	113
APP	PENDIX 8. PECONIC ESTUARY NITROGEN WATERSHED MAP	113
APP	PENDIX 9. THE 27 LONG ISLAND SHELLFISHING IMAPIRED EMBAYMENT 115	MAP
APP	PENDIX 10. LAKE OSCAWANA WATERSHED MAP	116

Part I. PERMIT COVERAGE AND LIMITATIONS

A. Permit Application

- 1. This SPDES general permit authorizes discharges of stormwater from small municipal separate storm sewer systems ("MS4"s) as defined in 40 CFR 122.26(b)(16), provided all of the eligibility provisions of this SPDES general permit are met.
- 2. Exempt Non-Stormwater Discharges. The following non-stormwater discharges are exempt from the need for SPDES general permit coverage unless the Department has determined them to be substantial contributors of pollutants to a particular small MS4 applying for coverage under this SPDES general permit. If the Department determines that one or more of the discharges listed below is a substantial contributor of pollutants to a small MS4, the identified discharges will be considered illicit. In that event, the covered entity must eliminate such discharges by following the illicit discharge minimum control measure ("MCM") requirements (See Part VII.A.3 or VIII.A.3, and Part IX.A.3, B.3, C.3, and D.3 where applicable).
 - a. water line flushing
 - b. landscape irrigation
 - c. diverted stream flows
 - d. rising ground waters
 - e. uncontaminated ground water infiltration (as defined at 40 CFR 35.2005(20))
 - f. uncontaminated ground water
 - g. discharges from potable water sources
 - h. foundation drains
 - i. air conditioning condensate
 - j. irrigation water
 - k. springs
 - I. water from crawl space and basement sump pumps
 - m. footing drains
 - n. lawn and landscape watering runoff provided that all pesticides and fertilizers have been applied in accordance with the manufacturer's product label;
 - o. water from individual residential car washing
 - p. flows from riparian habitats and wetlands
 - q. dechlorinated swimming pool discharges
 - r. residual street wash water
 - s. discharges or flows from firefighting activities

(Part I.A.2.)

- t. dechlorinated water reservoir discharges
- u. any SPDES permitted discharge.

Even if the non-stormwater discharges are determined not to be substantial contributors of pollutants, the *Department* recommends that the *covered entity's stormwater management program* ("SWMP") include public education and outreach activities directed at reducing pollution from these discharges.

B. Limitations on Coverage

The following are not authorized by this SPDES general permit:

- 1. Stormwater discharges whose unmitigated, direct, indirect, interrelated, interconnected, or interdependent impacts would jeopardize a listed endangered or threatened species or adversely modify designated critical habitat;
- 2. Stormwater discharges or implementation of a covered entity's SWMP, which adversely affect properties listed or eligible for listing in the National Register of Historic Places, unless the covered entity is in compliance with requirements of the National Historic Preservation Act and has coordinated with the appropriate State Historic Preservation Office any activities necessary to avoid or minimize impacts;
- 3. Stormwater discharges to territorial seas not of the State of New York, the contiguous zone, and the oceans unless such discharges are in compliance with the ocean discharge criteria of 40 CFR 125 subpart M;
- 4. *Stormwater discharges*, the permitting of which is prohibited under 40 CFR 122.4 and/ or the *ECL*;

C. Exemption Criteria

For stormwater discharges from a designated small MS4 that are mixed with non-stormwater or stormwater associated with industrial activity, the Department may determine them to be exempt from the requirements of this SPDES general permit if the discharges are:

- 1. Effectively addressed by and in compliance with a different SPDES general permit or an individual SPDES permit; or
- 2. Identified by and in compliance with Part I.A.2 of this SPDES general permit.

Part II. OBTAINING PERMIT COVERAGE

A. Permit coverage is obtained by submission of a complete and accurate Notice of Intent.

B. Permit coverage is public noticed by the Department.

NOIs will be public noticed and an opportunity for public comment provided on the contents of submitted NOIs.

- a. NOIs and the location of the SWMPs and Annual Reports for existing MS4s will be posted in the Environmental Notice Bulletin (ENB).
- b. A deadline of 28 calendar days from the posting in the ENB will be provided for receiving comments.
- c. After the public comment period has expired, the *Department* may extend the public comment period, require submission of an application for an individual SPDES permit or alternative *SPDES general permit*, or accept the NOI or SWMP as complete.

C. Continuance of Permit Coverage for Covered Entities Authorized by GP-0-10-002 (Continuing Covered Entities)

As of May 1, 2015, entities with coverage under GP-0-10-002 will continue to have authorization to discharge on an interim basis for up to 180 days from the effective date of this *SPDES general permit*. Covered entities may gain coverage under this *SPDES general permit* by submission of their 2014 Annual Report due in June 2015. For public participation purposes, the updated Annual Report will be considered equivalent to submission of an NOI.

When the operator changes, a new operator is added, or the individual responsible for the SWMP changes, these changes must be indicated on the MCC form submitted in accordance with Part V.D. It is not necessary to submit a revised Notice of Intent (NOI).

D. Permit Coverage for Covered Entities Newly Designated Under GP-0-15-003 (Small MS4s not Previously Authorized by GP-0-10-002)

Certain *small MS4s* designated by 40CFR Section 122.32(a)(1) were not authorized by GP-0-10-002, but are now required to gain coverage under this *SPDES general permit*. The *small MS4s* were not previously authorized because they were either:

- required to gain coverage under GP-0-10-002, but were granted a waiver from that requirement;
- were not required to gain coverage under GP-0-10-002 based on the designation criteria, but they are now within an Additionally Designated Area; or

(Part II.D.)

- were otherwise not permitted under GP-0-10-002.
- 1. In order for *stormwater discharges* from *small MS4s* to be newly authorized under this *SPDES general permit*, an *operator* must:
 - a. within 180 days of receiving written notification from the *Department* that a permit for discharges from MS4s is required, prepare an NOI using the form provided by the *Department* (or a photocopy thereof); and
 - b. submit the NOI, signed in accordance with Part VI.J of this SPDES general permit, to:

NOTICE OF INTENT NYS DEC, Bureau of Water Permits 625 Broadway, 4th Floor Albany, NY 12233-3505

2. Operators who submit a complete NOI in accordance with the requirements of this SPDES general permit are authorized to discharge stormwater from small MS4s, under the terms and conditions of this SPDES general permit, upon written notification from the Department that a complete NOI has been received.

E Small MS4s Not Required to Gain Coverage

Operators of unregulated *small MS4s* may apply for coverage under this *SPDES general* permit at any time, per Part II.B.

F. Extension of Permit Coverage to Covered Entity's Full Jurisdiction

Operators of traditional land use control MS4s must extend the implementation of minimum control measures (MCMs) 4 and 5 in accordance with *Criterion 3* of the Designation Criteria or apply for a waiver, if eligible.

Operators of all regulated small MS4s may also extend the implementation of any of the six MCMs to areas under their control, but outside of the existing area covered by this SPDES general permit. This may be done by describing the program components (MCMs) being extended and the geographic extent to which they are being extended in the annual report (Part V.C.) and indicating in the Municipal Compliance Certification (MCC) form (Part V.D.) that the program was extended to the covered entity's full jurisdiction.

(Part II.)

G. Single Entity to Cover the MS4

A single entity may gain coverage for, and on behalf of, one or more regulated MS4s to implement a part of an MCM, one, or all the MCMs. A single entity shall be defined by watershed, municipal boundaries, special district boundaries, or other specifically defined boundaries. The single entity must demonstrate to the *Department* that it was formed in accordance with applicable state and/or local legislation, and that it has the legal authority and capacity (financial, resources, etc.) to meet the requirements of this *SPDES general permit*. Depending on the MCM(s) implemented, the single entity shall demonstrate that it has the following capacities, as applicable for each MCM that the single entity is seeking coverage under this SPDES general permit:

- 1. Initiate and administer appropriate enforcement procedures,
- 2. Collect, finance, bond or otherwise borrow money for capital projects,
- 3. Control the management and operation of the storm sewer system,
- 4. Implement best management practices at all municipal facilities discharging to the MS4, and
- 5. Obtain access to property that may be necessary for siting stormwater management facilities and/or practices.

The single entity must submit a complete NOI form to the *Department*, detailing which of the regulated MS4s it will gain coverage for and which of the MCMs, or parts of MCMs, it will implement for each particular regulated MS4. A copy of the document forming the single entity, and detailing the legal authority and capacity of the single entity, must be attached to the NOI. Prior to the single entity gaining coverage under this SPDES general permit, each regulated MS4, for which the single entity will implementing one or more MCM must submit a complete notice of termination (NOT). This notice shall specify which of the minimum control measures the single entity will implement for the MS4 and which of the minimum control measures the MS4 will implement.

Part III. SPECIAL CONDITIONS

A. Discharge Compliance with Water Quality Standards

Where a discharge is already authorized under this SPDES general permit and is later determined to directly or indirectly cause or have the reasonable potential to cause or contribute to the violation of an applicable water quality standard, the Department will notify the covered entity of such violation(s) and may take enforcement actions for such violations. The covered entity must take all necessary actions to ensure future discharges do not directly or indirectly cause or contribute to the violation of a water quality standard, and the covered entity must document these actions in the SWMP.

(Part III.A.)

Compliance with this requirement does not preclude, limit, or eliminate any enforcement activity as provided by the Federal and / or State law for the underlying violation. Additionally, if violations of applicable water quality standards occur, then coverage under this *SPDES general permit* may be terminated by the *Department* in accordance with 750-1.21(e), and the Department may require an application for an alternative *SPDES general permit* or *individual SPDES permit* may be issued.

B. Impaired Waters

Impaired Waters Without Watershed Improvement Strategies or Future TMDLs If a small MS4 discharges a stormwater pollutant of concern (POC) to an impaired water listed in Appendix 2, the covered entity must ensure no net increase in its discharge of the listed POC to that water.

By January 8, 2013, covered entities must assess potential sources of discharge of stormwater *POC*(s), identify potential stormwater pollutant reduction measures, and evaluate their progress in addressing the POC(S). Newly authorized covered entities must perform the above tasks within 5 years after gaining coverage under this SPDES general permit. Covered entities must evaluate their *SWMP* with respect to the MS4's effectiveness in ensuring there is no net increase discharge of stormwater *POC*(s) to the impaired waters for *storm sewersheds* that have undergone nonnegligible changes such as changes to land use and impervious cover greater than one acre, or stormwater management practices during the time the MS4 has been covered by this *SPDES general permit*. This assessment shall be conducted for the portions of the *small MS4 storm sewershed* that *discharge* to the listed waters (see Appendix 2). The assessment shall be done using *Department* supported modeling of pollutant loading.

If the modeling shows increases in loading of the POC, the SWMP must be modified to reduce the loading to meet the no net increase requirement. The subsequent annual reports must contain an assessment of priority stormwater problems, potential management practices that are effective for reduction of stormwater POC(s), and document a gross estimate of the extent and cost of the potential improvements.

2. Watershed Improvement Strategies

The SWMPs for covered entities in the watersheds listed below must be modified to comply with the following requirements and the watershed improvement strategies. Covered entities implementing the pollutant-specific BMPs in addition to the BMPs required of all covered entities will be taking satisfactory steps towards achieving compliance with TMDL requirements. Covered entities under the MS4 SPDES general

(Part III.B.2.)

permit are required to make best efforts to participate in locally based watershed planning efforts that involve the NYSDEC, other covered entities, stakeholders and other interested parties for implementation of load reduction BMPs. Covered entities may form a Regional Stormwater Entity (RSE) to implement stormwater retrofits collectively. The *covered entities* must ensure that discharges of the *POC* to the *TMDL* waterbody are reduced through these or additional changes to the *SWMP* so that the waste load allocation is met.

MS4s are required to meet the reduction of the POC defined by the TMDL program defined in Part IX of this SPDES general permit. By the deadlines defined in Part IX of the general permit, covered entities must assess their progress and evaluate their SWMP to determine the MS4's effectiveness in reducing their discharges of TMDL POC(s) to TMDL water bodies. Newly designated watershed improvement strategy areas must perform the assessment within 5 years from authorization under this SPDES general permit. This assessment shall be conducted for the portions of the small MS4 storm sewershed that are within the TMDL watershed. The assessment shall be done using Department supported modeling of pollutant loading from the storm sewershed. The covered entities or an RSE must prepare and implement, participate in or utilize the results of existing or ongoing ambient water quality monitoring programs to validate the accuracy of models and evaluate the effectiveness of the additional BMPS for watershed improvement strategies.

If the modeling shows that loading of the POC is not being reduced to meet the waste load allocation, the SWMP must be modified to reduce the pollutant loading to meet the waste load allocation.

Each regulated MS4 is responsible for an individual load reduction, which is a fraction of the total required load reduction in the TMDL. If MS4s form an RSE and stormwater retrofits are approached collectively, the *Department* would allow compliance with this condition of the SPDES general permit to be achieved on a regional basis.

In this case the load reduction requirement for each participating MS4 will be aggregated, to create an RSE load reduction, to allow design and installation of retrofits where they are most feasible, without restricting MS4s to site retrofit projects within their municipal boundaries.

Each member of an RSE is in compliance if the aggregate reduction number associated with the retrofit plans is met. If the aggregate number is not met, each of the participating MS4s would be deemed non-compliant until such time as they had met their individual load reduction requirements.

SPDES General Permit for Stormwater Discharge from MS4s, GP-0-15-003

(Part III.B.2.)

a. New York City Watershed East of the Hudson River

Covered entities shall modify their SWMP to meet the additional requirements as set forth in Part IX.A to address phosphorus as the POC for the portion of their storm sewershed in the watershed. A map of the watershed is shown in Appendix 3.

b. Other Phosphorus Watersheds

Covered entities shall modify their SWMP to meet the additional requirements as set forth in Part IX.B to address phosphorus as the POC for the portion of their storm sewershed in the watershed. Maps of the watersheds are shown in Appendices 4, 5, and 10.

c. Pathogen Watersheds

Covered entities shall modify their SWMP to meet the additional requirements as set forth in Part IX.C to address pathogens as the *POC* for the portion of their storm sewershed in any of the watersheds. Maps of the watersheds are shown in Appendices 6, 7, and 9.

d. Nitrogen Watersheds

Covered entities shall modify their SWMP to meet the additional requirements as set forth in Part IX.D to address nitrogen as the POC for the portion of their storm sewershed in the watershed. Maps of the watersheds are shown in Appendix 8.

3. Future TMDL Areas

If a *TMDL* is approved in the future by EPA for any waterbody or watershed into which a *small MS4 discharges*, the *covered entity* must review the applicable *TMDL* to see if it includes requirements for control of *stormwater discharges*. If a *covered entity* is not meeting the *TMDL* wasteload allocations, it must, within 180 days of written notification from the *Department*, modify its *SWMP* to ensure that the reduction of the *POC* specified in the *TMDL* is achieved. It will be the MS4's obligation to meet the waste load allocations specified in the TMDL through modification of its *SWMP plan* according to the schedule of Part IX of this *SPDES general permit*.

Modifications must be considered for each of the six MCMs. Refer to assistance documents or enhanced requirements for specific pollutants in documents on the *Department's* website for modifications specific to the *TMDL*. Revised *SWMPs* must include updated schedules for implementation.

(Part III.B.3.)

Within three years of having modified its SWMP to ensure that reduction of the POC specified in the TMDL is achieved, covered entities in future TMDL areas must assess their progress and evaluate their SWMP to determine the MS4's effectiveness in reducing their discharges of TMDL POC(s) to TMDL water bodies. This assessment shall be conducted for the portions of the small MS4 storm sewershed that are within the TMDL watershed. The assessment shall be done using Department supported modeling of pollutant loading from the storm sewershed.

Part IV. Stormwater Management Program (SWMP) Requirements

A. SWMP Background

Covered entities must develop (for newly authorized MS4s, implement), and enforce a SWMP designed to reduce the discharge of pollutants from small MS4s to the maximum extent practicable ("MEP") in order to protect water quality and to satisfy the appropriate water quality requirements of the ECL and the CWA. The objective of the permit is for MS4s to assure achievement of the applicable water quality standards. Covered entities under GP-0-10-002 must have prepared a SWMP plan documenting modifications to their SWMP. See Part X.B. (Definitions) for more information about the SWMP and SWMP plan.

The SWMP and SWMP plan may be created by an individual covered entity, by a shared effort through a group or coalition of individual covered entities, or by a third party entity. The SWMP plan shall be made readily available to covered entity's staff, to the public and to Department and EPA staff.

B. Cooperation Between Covered Entities Encouraged

The *Department* encourages *covered entities* to cooperate when *developing* and *implementing* their *SWMP*². However, each *covered entity* is responsible for obtaining its own permit coverage and for filing its own NOI. Irrespective of any agreements between *covered entities*, each individual *covered entity* remains legally responsible for satisfying all GP-0-15-003 requirements and for its own *discharges*. If one *covered entity* is relying on another *covered entity* to satisfy one or more of its permit obligations, that fact must be noted on the *covered entity*'s MCC form. The other entity must, in fact,

² For example, villages are encouraged to cooperate with towns, towns with counties, and adjacent counties with each other. In addition, municipal governments are encouraged to coordinate and cooperate with non-traditional MS4s such as DOT, school and fire districts, Federal and State facilities located within and adjacent to their jurisdictions. Sewer boards, water boards, or other non-traditional entities are encouraged to partner with the municipality (municipalities) that they serve.

(Part IV.B.)

implement the MCM(s) and must agree to implement the MCM(s) on the first covered entity's behalf. This agreement between the two or more parties must be documented in writing and signed by both (all) parties. Part IV.G. below may apply if such an agreement is not already in place. The agreement must be included in the SWMP plan, and be retained by the covered entity for the duration of this SPDES general permit, including any administrative extensions of the permit term.

Covered entities that are working together to develop (for newly authorized MS4s) or implement their SWMPs are encouraged to complete shared annual reports. Covered entities may also hold a group meeting to present their annual reports to the public and to receive comments on their annual reports. These options are discussed in more detail in Part V.C.2.

C. SWMP Coverage Area

At a minimum, covered entities are required to develop (for newly authorized MS4s) and implement SWMPs in the automatically designated urbanized areas ("UA") and additionally designated areas (40CFR Section 122.32(a)(1) or 122.32(a)(2)) under their jurisdiction³.

SWMP coverage shall include all UA or additionally designated areas within the covered entity's jurisdiction that drain into their small MS4 and subsequently discharge to surface waters of the State directly or through other small MS4s.

Operators of *small MS4s* whose jurisdiction includes regulated and unregulated areas are encouraged to include their entire jurisdiction in their *SWMP* (refer to Part II.D).

D. SWMP Development and Implementation for Covered entities Authorized by GP-0-10-002(Continuing Covered entities)

Covered entities authorized under GP-0-10-002 shall continue to fully implement their SWMP, unless otherwise stated in this SPDES general permit. A covered entity may modify its SWMP if it determines changes are needed to improve implementation of its SWMP. Any changes to a SWMP shall be reported to the Department in the MS4's

³ The purpose of this section is to minimize conflicts between adjacent *small MS4s*. For the purposes of this *SPDES general permit*, areas under the *covered entity*'s jurisdiction shall mean areas where the legal authority exists for the subject *covered entity* to *develop* and *implement* an *SWMP* including the six MCMs. It is not a permit requirement for *covered entities* to *implement* and enforce any portion of their *SWMP* in any area that is under the jurisdiction of another *covered entity*. For example, if a portion of a town drains directly into a stormwater system owned and operated by the State DOT, and this area of the town is regulated, the DOT will <u>not</u> be required to implement and enforce any portion of a *SWMP* in the area lying outside of its right of way. In this case, the town would be required to implement the program in the subject area in accordance with this *SPDES general permit*, this despite the fact that the subject drainage does not directly enter the town's system.

(Part IV.D)

annual report and Municipal Compliance Certification (MCC) form (See Part V.C and V.D).

E. SWMP Development and Implementation for Newly Regulated Covered entities (Small MS4s not Previously Authorized by GP-0-10-002)

Certain *small MS4s* designated by 40CFR Section 122.32(a)(1) were not authorized by GP-0-10-002, but are now required to gain coverage under this *SPDES general permit*. The *small MS4s* were not previously authorized because they were either:

- required to gain coverage under GP-0-10-002, but were granted a waiver from that requirement;
- were not required to gain coverage under GP-0-10-002 based on the designation criteria, but they now meet the additional designation criteria in NYS DEC "Designation Criteria for Identifying Regulated Municipal Separate Storm Sewer Systems"; or
- were otherwise not permitted under GP-0-10-002.

Operators of small MS4s newly regulated under this SPDES general permit must develop an initial SWMP and provide adequate resources to fully implement the SWMP no later than three years from the date of the individual MS4's authorization.

A newly regulated *covered entity* may modify its *SWMP* to comply with the terms and conditions of this *SPDES general permit* if it determines changes are needed to improve *implementation* of its *SWMP*. Any changes to a *SWMP* shall be documented in the *SWMP plan* and reported to the *Department* in the annual report (See Part V.C).

Covered entities are required to make steady progress toward full *implementation* in the first three years after the date of authorization. Full *implementation* of SWMPs for newly regulated *small MS4s* is expected no later than three years from the date of coverage under this SPDES general permit.

F. Minimum Control Measures

Each covered entity is required to develop (for newly authorized MS4s) and implement a SWMP that satisfies the requirements for each of six required program components, known as minimum control measures (MCMs).

The MCMs for *traditional land use control MS4s* are listed in Part VII. The MCMs for *traditional non-land use control MS4s* and *non-traditional MS4s* are listed in Part VIII. Additional MCMs that *covered entities* in watersheds with improvement strategies must address, referred to in Part III.B.2, are described in Part IX.

(Part IV.)

G. Reliance Upon Third Parties

This section applies when a *covered entity* relies upon any third party entity to *develop* or *implement* any portion of its *SWMP*. Examples of such entities include, but are not

limited to a non-government, commercial entity that receives payment from the covered entity for services provided (for example businesses that create policies or procedures for covered entities, perform illicit discharge identification and track down, maintain roads, remove snow, clean storm sewer system, sweep streets, etc. as contracted by the covered entity).

The covered entity must, through a signed certification statement, contract or agreement provide adequate assurance that the third parties will comply with permit requirements applicable to the work performed by the third party. The certification statement, contract or other agreement must:

- provide adequate assurance that the third party will comply with permit requirements;
- identify the activities that the third party entity will be responsible for and include the name and title of the person providing the signature;
- the name, address and telephone number of the third party entity;
- an identifying description of the location of the work performed; and
- the date the certification statement, contract or other agreement is signed.

Example certification language is provided below:

Contracted Entity Certification Statement:

"I certify under penalty of law that I understand and agree to comply with the terms and conditions of the (covered entity's name) stormwater management program and agree to implement any corrective actions identified by the (covered entity's name) or a representative. I also understand that the (covered entity's name) must comply with the terms and conditions of the New York State Pollutant Discharge Elimination System ("SPDES") general permit for stormwater discharges from the Municipal Separate Storm Sewer Systems ("MS4s") and that it is unlawful for any person to directly or indirectly cause or contribute to a violation of water quality standards. Further, I understand that any non-compliance by (covered entity's name) will not diminish, eliminate, or lessen my own liability."

Part V. PROGRAM ASSESSMENT, RECORD KEEPING, REPORTING AND CERTIFICATION REQUIREMENTS

A. Assessment

Covered entities are required to collect and report information about the development and implementation of their SWMPs. Specific information the small MS4s are required to collect is identified in Parts VII or VIII, depending on the type of small MS4. The small MS4s are encouraged to collect additional information that will help them evaluate their SWMP. Collection of information over time will facilitate the evaluation of the covered entity's SWMP by allowing the examination of trends in the information collected.

The *covered entity* must conduct an annual evaluation of its program compliance, the appropriateness of its identified *BMPs*, meeting new permit requirements, and progress towards achieving its identified *measurable goals*, which must include reducing the *discharge* of pollutants to the *MEP*.

Where the evaluation shows that the SWMP is not reducing discharges to the *MEP*, the SWMP shall be revised to reduce discharges to the *MEP*. Update to the SWMP and the SWMP plan must be completed within a year from the annual evaluation of their SWMP with an implementation schedule no later than 3 years from the annual evaluation.

B. Recordkeeping

The covered entity must keep records required by this SPDES general permit (records that document SWMP, records included in SWMP plan, other records that verify reporting required by the permit, NOI, past annual reports, and comments from the public and the Department, etc.) for at least five (5) years after they are generated. Records must be submitted to the Department within 5 business days of receipt of a Department request for such information. The covered entity shall keep duplicate records (either hard copy or electronic), to have one copy for public observation and a separate working copy where the covered entity's staff, other individuals responsible for the SWMP and regulators, such as Department and EPA staff can access them. Records, including the NOI and the SWMP plan, must be available to the public at reasonable times during regular business hours.

C. Annual Reporting

1. Annual Report Submittal

The annual reporting period ends March 9 of each year. The annual report must be received in the *Department*'s Central Office, electronic or hard copy, no later than June 1 of each reporting year. If electronic, submit in accordance with procedures set forth by the *Department*. If mailed, send to the address below:

(Part V.C.1.)

NYS DEC "MS4 Coordinator" Bureau of Water Permits 625 Broadway, 4th Floor Albany, NY 12233-3505

Failure to submit a complete annual report and a complete MCC form (Part V.D) shall constitute a permit violation.

a. Annual Report Submittal for Newly Regulated Covered entities (Small MS4s not Previously Authorized by GP-0-10-002)

Newly regulated covered entities *developing* their *SWMP* are to submit their Annual Report in a format provided by the *Department*. They will provide, at a minimum, the information on the annual report form and the information required by Parts VII or VIII.

Newly regulated *covered entities* are required to submit their first annual report the year that authorization is granted if authorization is granted on or before December 31 of that reporting year.

b. Annual Report Submittal for Covered entities Authorized by GP-0-10-002 (Continuing Covered entities)

Beginning with annual reports due in 2010 *covered entities* implementing their *SWMP* shall submit, at a minimum, information specified by the *Department* in Part VII or VIII in a format provided by the *Department*.

2. Shared Annual Reporting and Submittal

Covered entities working together to develop (for newly authorized MS4s) and /or implement their SWMPs may complete a shared annual report. The shared annual report is an annual report that outlines and explains group activities, but also includes the tasks performed by individual covered entities (BMPs, measurable goals, schedules of planned activities, etc.). To facilitate the submission of one annual report for the entire group of covered entities, individual covered entity's activities may be incorporated into the report by either:

- providing the details specific to their small MS4(s) to a person(s) who
 incorporates that information into the group report. That one group report is
 submitted to the Department for all participating small MS4s; or
- providing the details specific to their *small MS4*(s) on a separate sheet(s) that will be attached with the one group report.

(Part V.C.2.)

Regardless of the method chosen, each *covered entity* must, by June 1 of the annual reporting year:

- a. Provide their individual MCC form (see Part V.D) to be submitted with the shared annual report. Each covered entity must sign and submit an MCC form to take responsibility for all of the information in the annual report, which includes specific endorsement or acceptance of the shared annual report on behalf of the individual covered entity;
- b. Present their draft annual report at a meeting (see Part VII.A.2.d or Part VIII.A.2.d for more information). For completed shared annual reports, the report may be presented by each participating individual covered entity at an existing municipal meeting or may be made available for comments on the internet. Additionally, covered entities participating in shared annual reporting may combine meetings to have a group or regional meeting. While the group meeting is allowable, each covered entity shall ensure that local public officials and members of the public are informed about the program, activities and progress made; and
- c. Submit a summary of any comments received and (intended) responses on the individual covered entity's information or the shared annual report information, as applicable. This information should be included with the annual report submission. Changes made to the SWMP in response to comments should be described in the annual report.

3. Annual Report Content

The annual report shall summarize the activities performed throughout the reporting period (March 10 to March 9) and must include at a minimum:

- a. The status of compliance with permit conditions, including Watershed Improvement Strategy conditions;
- b. An assessment/evaluation of:
 - i. the appropriateness of the identified BMPs;
 - ii. progress towards achieving the statutory goal of reducing the *discharge* of pollutants to the *MEP*; and
 - iii. the identified *measurable goals* for each of the MCMs.
- c. Results of information collected and analyzed, monitoring data, and an assessment of the *small MS4*'s *SWMP* progress toward the statutory goal of reducing the *discharge* of *pollutants* to the *MEP* during the reporting period. This could include results from required *SWMP* reporting, estimates of pollutant loading (from parameters such as identified illicit discharges, physically interconnected *small MS4*s that may contribute substantially to pollutant

- loadings from the *small MS4*) and pollutant load reductions (such as illicit discharges removed). This assessment may be submitted as an attachment;
- d. When required to be completed, results of assessments of effectiveness in meeting no net increase requirements or TMDL loadings as required by III. B.1 and 2. These results must be submitted in evaluation forms and as an attachment;
- e. A summary of the stormwater activities planned to be undertaken during the next reporting cycle (including an implementation schedule);
- f. Any change in identified *BMPs* or *measurable goals* and justification for those changes;
- g. Notice that a *small MS4* is relying on another entity to satisfy some or all of its permit obligations (if applicable);
- h. A summary of the public comments received on this annual report at the public presentation required in Part VII.A.2. or VIII.A.2. And, as appropriate, how the *small MS4* will respond to comments and modify the program in response to the comments;
- i. A statement that the final report and, beginning in 2009, the SWMP plan are available for public review and the location where they are available; and
- j. The information specified under the reporting requirements for each MCM (Part VII or VIII).

D. Interim Progress Reporting

In accordance with 6 NYCRR Part 750-1.14, covered entities that own or operate MS4s within the watersheds listed in Part IX must submit to the Department interim progress reports no later than December 1 of each year. These interim progress reports will identify the activities that have been performed during the period of March 10 through September 9 of each year, which demonstrates that there is progress being made by the covered entity towards completion of the reduction requirements, prescribed in Part IX. Progress made during the period of September 10 through March 9 shall be reported with the annual report that is due no later than June 1 of each year.

E. Annual Report Certification

A signed original hard copy and a photocopy of the MCC form must be submitted to the *Department* no later than June 1 of each reporting year. If the annual report is mailed (Part V.C. above), the MCC form must be submitted with the annual report.

The MCC form, provided by the *Department*, certifies that all applicable conditions of Parts IV, VII, VIII and IX of this *SPDES general permit* are being *developed*, *implemented* and complied with. It must be signed by an individual as described in Part VI.J.2. The certification provided by the MCC form does not affect, replace or negate the certification required under Part VI.J.2 (d). If compliance with any requirement cannot be certified to on the MCC form, a complete explanation with a description of corrective measures must be included as requested on the MCC form.

Failure to submit a complete annual report (Part V.C.) and a complete MCC form shall constitute a permit violation.

Part VI. STANDARD PERMIT CONDITIONS

A. General Authority to Enforce

Three of the MCMs (illicit discharge detection and elimination, construction site *stormwater* runoff control and post-construction *stormwater* management) require local laws, ordinances or other regulatory mechanisms to ensure successful implementation of the MCMs. Some *covered entities*, however, are not enabled by state law to adopt local laws or ordinances. Those *covered entities* (typically non-traditional MS4s and traditional, non-land use control MS4s) are expected to utilize the authority they do possess to create or modify existing regulatory mechanisms, including but not limited to contracts, bid specifications, requests for proposals, etc. to ensure successful implementation.

B. Duty To Comply

A *covered entity* must comply with all conditions of this permit. Any permit noncompliance constitutes a violation of the CWA and the *ECL* and is grounds for enforcement action.

C. Enforcement

Failure of the *covered entity*, its contractors, subcontractors, agents and/or assigns to strictly adhere to any of the *SPDES general permit* requirements contained herein shall constitute a permit violation. There are substantial criminal, civil, and administrative penalties associated with violating the provisions of this permit. Fines of up to \$37,500 per day for each violation and imprisonment for up to fifteen (15) years may be assessed depending upon the nature and degree of the offense.

D. Continuation of the Expired SPDES General Permit

This SPDES general permit expires five years from the effective date of this permit. However, an administratively extended SPDES general permit continues in force and effect until the Department issues a new permit, unless a covered entity receives written notice from the Department to the contrary. Operators of the MS4s authorized under the administratively extended expiring SPDES general permit seeking coverage under the new SPDES general permit must refer to the terms within the new SPDES general permit to continue coverage.

E. Technology Standards

Covered entities, in accordance with written notification by the *Department*, must comply with all applicable technology-based effluent standards or limitations promulgated by EPA pursuant to Sections 301 and 304 of the CWA. If an effluent standard or limitation more stringent than any effluent limitation in the *SPDES general permit* or controlling a pollutant not limited in the permit is promulgated or approved

(Part VI.E.)

after the permit is issued, the *SWMP plan* shall be promptly modified to include that effluent standard or limitation.

F. Need To Halt or Reduce Activity Not a Defense

It shall not be a defense for a *covered entity* in an enforcement action that it would have been necessary to halt or reduce the permitted activity in order to maintain compliance with the conditions of this *SPDES general permit*.

G. Duty to Mitigate

The covered entity shall take all reasonable steps to minimize or prevent any discharge in violation of this SPDES general permit which has a reasonable likelihood of adversely affecting human health or the environment.

H. Duty to Provide Information

The *covered entity* shall, within five (5) business days, make available for inspection and copying or furnish to the *Department* or an authorized representative of the *Department* any information that is requested to determine compliance with this *SPDES general permit*. Failure to provide information requested shall be a violation of the terms of this *SPDES general permit* and applicable regulation.

I. Other Information

Covered entities who become aware of a failure to submit any relevant facts or have submitted incorrect information in the NOI or in any other report to the *Department* must promptly submit such facts or information.

J. Signatory Requirements

All NOIs, reports, certifications or information submitted to the *Department*, or that this *SPDES general permit* requires be maintained by the *covered entity*, shall be signed as follows:

1. Notices of Intent

All NOIs shall be signed by either a principal executive officer or ranking elected official. Principal executive officer includes (1) the chief executive officer of the municipal entity agency, or (2) a senior executive officer having responsibility for the overall operations of a principal geographic unit of the agency.

2. Reports Required and Other Information Requested

All reports required by this *SPDES general permit* and other information requested by the *Department*, including MCC forms (part V.D.), shall be signed by a person

(Part VI.J.2.)

described above or by a duly authorized representative of that person⁴. A person is a duly authorized representative only if:

- a. The authorization is made in writing by a person described in VI.J.1 above and submitted to the *Department*; and
- b. The authorization specifies either an individual or a position having responsibility for the overall operation of the regulated facility or activity, such as the position of plant manager, operator of a well or well field, superintendent, or position of equivalent responsibility, or an individual or position having overall responsibility for environmental matters for the *covered entity* (a duly authorized representative may thus be either a named individual or any individual occupying a named position); and
- c. The written authorization shall include the name, title and signature of the authorized representative and be attached to the MCC form; and
- d. **Changes to authorization.** If an authorization to discharge is no longer accurate because a different *covered entity* has responsibility for the overall operation of another *covered entity*'s program, these changes must be indicated on the MCC form submitted to the *Department* per Part V.D.
- e. **Initial signatory authorization or changes to signatory authorization.** The initial signatory authorization must be submitted to the *Department* with any reports to be signed by a signatory representative. If a signatory authorization under VI.J.2 is no longer accurate because a different individual, or position, has responsibility for the overall operation of the facility, a new signatory authorization satisfying the requirements of VI.J.2 must be submitted to the *Department* with any reports to be signed by an authorized representative.
- f. **Certification.** Any person signing documents under paragraph VI.H shall make the following certification:

"I certify under penalty of law that this document and all attachments were prepared under my direction or supervision in accordance with a system designed to assure that qualified personnel properly gathered and evaluated the

-

⁴Positions that must be duly authorized include, but are not limited to, Environmental Directors, Deputy Supervisors, Safety and Environmental Managers, Assistant Directors, and Chief Health and Safety Officers.

(Part VI.J.2.f.)

information submitted. Based on my inquiry of the person or persons who manage the system, or those persons directly responsible for gathering the information, the information submitted is, to the best of my knowledge and belief, true, accurate, and complete. I am aware that there are significant penalties for submitting false information."

Under Part VI.J. (Signatory Requirements), it shall constitute a permit violation if an incorrect and/or improper signatory authorizes any required forms, and/or reports.

K. Penalties for Falsification of Reports

Article 17 of the *ECL* provides a civil penalty of \$37,500 per day per violation of this permit. Articles 175 and 210 of the New York State Penal Law provide for a criminal penalty of a fine and / or imprisonment for falsifying reports required under this permit..

L. Oil and Hazardous Substance Liability

Nothing in this *SPDES general permit* shall be construed to preclude the institution of any legal action or relieve the *covered entity* from any responsibilities, liabilities, or penalties to which it is or may be subject under section 311 of the CWA or section 106 of the Comprehensive Environmental Response, Compensation and Liability Act of 1980 (CERCLA).

M. Property Rights

The issuance of this *SPDES general permit* does not convey any property rights of any sort, nor any exclusive privileges, nor does it authorize any injury to private property nor any invasion of personal rights, nor any infringement of Federal, State or local laws or regulations, nor does it limit, diminish and / or stay compliance with any terms of this permit.

N. Severability

The provisions of this *SPDES general permit* are severable, and if any provision of this *SPDES general permit*, or the application of any provision of this *SPDES general permit* to any circumstance, is held invalid, the application of such provision to other circumstances, and the remainder of this permit shall not be affected thereby.

O. Requiring an Individual Permit or an Alternative General Permit

1. In its sole discretion, the *Department* may require any person authorized by this *SPDES general permit* to apply for and/or obtain either an *individual SPDES permit* or an alternative *SPDES general permit*. Where the *Department* requires a *covered entity* to apply for an *individual SPDES permit*, the *Department* will notify such

(Part VI.O.1.)

person in writing that a permit application is required. This notification shall include a brief statement of the reasons for this decision, an application form, a statement setting a deadline for filing the application, and a deadline not sooner than 180 days from covered entity's receipt of the notification letter, whereby the authorization to discharge under this general permit shall be terminated. Applications must be submitted to the appropriate Regional Office. The *Department* may grant additional time to submit the application upon request of the applicant.

- 2. Any covered entity authorized by this SPDES general permit may request to be excluded from the coverage of this SPDES general permit by applying for an individual SPDES permit or an alternative SPDES general permit. In such cases, a covered entity must submit an individual application or an application for an alternative SPDES general permit in accordance with the requirements of 40 CFR 122.26(c)(1)(ii), with reasons supporting the request, to the Department at the address for the appropriate Regional Office. The request may be granted by issuance of any individual SPDES permit or an alternative SPDES general permit if the reasons cited by the covered entity are adequate to support the request.
- 3. When an individual SPDES permit is issued to a discharger authorized to discharge under a *SPDES general permit* for the same discharge(s), the general permit authorization for outfalls authorized under the individual permit is automatically terminated on the effective date of the individual permit unless termination is earlier in accordance with 6 NYCRR Part 750.

P. Other State Environmental Laws

- Nothing in this SPDES general permit shall be construed to preclude the institution of any legal action or relieve a covered entity from any responsibilities, liabilities, or penalties established pursuant to any applicable State law or regulation under authority preserved by section 510 of the CWA.
- 2. No condition of this *SPDES general permit* releases the *covered entity* from any responsibility or requirements under other environmental statutes or regulations.

Q. Proper Operation and Maintenance

A covered entity must at all times properly operate and maintain all facilities and systems of treatment and control (and related appurtenances) which are installed or used by the covered entity to achieve compliance with the conditions of this SPDES general permit. Proper operation and maintenance also includes adequate laboratory controls and appropriate quality assurance procedures. Proper operation and maintenance requires the operation of backup or auxiliary facilities or similar systems,

(Part VI.Q.)

installed by a *covered entity* only when necessary to achieve compliance with the conditions of the *SPDES general permit*.

R. Inspection and Entry

The *covered entity* shall allow the Commissioner of NYSDEC, the Regional Administrator of the USEPA, the applicable county health department, or their authorized representatives, upon the presentation of credentials and other documents as may be required by law, to:

- 1. Enter upon the *covered entity's* premises where a regulated facility or activity is located or conducted or where records must be kept under the conditions of this *SPDES general permit*;
- 2. Have access to and copy, at reasonable times, any records that must be kept under the conditions of this permit, including records required to be maintained for purposes of operation and maintenance; and
- 3. Inspect at reasonable times any facilities or equipment (including monitoring and control equipment), practices, or operations regulated or required under the permit.

S. Permit Actions

At the *Department*'s sole discretion, this *SPDES general permit* may be modified, revoked, suspended, or renewed for cause at any time.

T. Anticipated noncompliance

The covered entity shall give advance notice to the *Department* of any planned changes in the permitted facility or activity which may result in noncompliance with permit requirements. Notification of planned changes or anticipated noncompliance does not limit, diminish and / or stay compliance with any terms of this permit.

U. Permit Transfers.

Coverage under this SPDES general permit is not transferable to any person except after notice to the *Department*. The *Department* may require modification or revocation and reissuance of this SPDES general permit to change the responsible party and incorporate such other requirements as may be necessary.

Part VII. MINIMUM CONTROL MEASURES - TRADITIONAL LAND USE CONTROL

A. Traditional Land-Use Control MS4 Minimum Control Measures (MCMs)

These MCMs apply to *traditional land use control MS4s* (cities, towns, villages). The SWMP for these *small MS4s* must be comprised of the 6 MCMs below. It is recommended that covered entities refer to assistance and guidance documents available from the *State* and EPA.

Continuing covered entities were required to develop a SWMP with the MCM requirements below by January 8, 2008 (if authorized by GP-02-02) and within three years of gaining coverage (if authorized by GP-0-10-002). Under this *SPDES general permit*, the continuing *covered entities* are required to implement their SWMP, including the MCM requirements below. Notwithstanding any sooner deadlines contained elsewhere within this permit, newly regulated *covered entities* are required to develop their SWMP, containing the MCM requirements below, within the first 3 years of coverage and then commence implementation.

For each of the elements of the SWMP plan, the *covered entity* must identify (i) the agencies and/or offices that would be responsible for implementing the SWMP plan element and (ii) any protocols for coordination among such agencies and/or offices necessary for the implementation of the plan element.

The covered entity may develop (for newly authorized MS4s) and /or implement their SWMP within their jurisdiction on their own. The covered entity may also develop (for newly authorized MS4s) and / or implement part or all of their SWMP through an intermunicipal program with another covered entity(s) or through other cooperative or contractual agreements with third parties that provide services to the covered entities.

1. Public Education and Outreach - SWMP Development / Implementation At a minimum, all *covered entities* must:

- a. Identify *POCs*, waterbodies of concern, geographic areas of concern, target audiences;
- b. Develop (for newly authorized MS4s) and implement an ongoing public education and outreach program designed to describe to the general public and target audiences:
 - i. the impacts of stormwater discharges on waterbodies;
 - ii. *POC*s and their sources;
 - iii. steps that contributors of these pollutants can take to reduce pollutants in stormwater runoff; and

(Part VII.A.1.b.)

- iv. steps that contributors of non-stormwater discharges can take to reduce pollutants (non-stormwater discharges are listed in Part I.A.2);
- c. Develop (for newly authorized MS4s), record, periodically assess, and modify as needed, measurable goals; and
- d. Select and implement appropriate education and outreach *activities* and *measurable goals* to ensure the reduction of all *POCs* in *stormwater discharges* to the *MEP*.

Required SWMP Reporting

- e. **Program** *implementation* reporting for continuing *covered entities* (MS4s covered for 3 or more years on the *reporting date*). At a minimum, the *covered entity* shall report on the items below:
 - list education / outreach activities performed for the general public and target audiences and provide any results (for example, number of people attended, amount of materials distributed, etc.);
 - ii. covered entities performing the education and outreach activities required by other MCMs (listed below), may report on those activities in MCM 1 and provide the following information applicable to their program:
 - IDDE education *activities* planned or completed for public employees, businesses, and the general public, as required by Part VII.A.3;
 - construction site stormwater control training planned or completed, as required by Part VII.A.4; and
 - employee pollution prevention / good housekeeping training planned or completed, as required by Part VII.A.6; and

To facilitate shared annual reporting, if the education and outreach activities above are implemented by a third party, and the third party is completing the associated portions of the annual report, that third party may report on the education and outreach activities within MCM 1 of the annual report and not within the MCMs that the education and outreach activities are required by,

- iv. maintain records of all training activities.
- f. Reporting for **newly regulated** *covered entities* (MS4s covered for less than 3 years on the *reporting date*). At a minimum, the *covered entity* shall report on the items below:
 - i. program development deadlines and reporting:

(Part VII.A.1.f.i.)

Complete in Year 1 (report changes in Year 2 and 3 as needed):

- list (and describe if necessary) POCs;
- development of education and outreach program and activities for the general public and target or priority audiences that address POCs, geographic areas of concern, and / or discharges to 303(d) / TMDL waterbodies;
- covered entities developing education and outreach programs required by other MCMs (listed below), may report on development (and implementation of those activities, if occurring during the three year development period) in MCM 1 and provide the following information applicable to their program:
 - IDDE education *activities* planned or completed for public employees, businesses, and the general public for IDDE, as required by Part VII.A.3;
 - Construction site stormwater control training planned or completed, as required by Part VII.A.4; and
 - employee pollution prevention / good housekeeping training planned or completed, as required by Part VII.A.6;

To facilitate shared annual reporting, if the education and outreach activities above are developed by a third party, and the third party is completing the associated portions of the annual report, that third party may report on the education and outreach activities within MCM 1 of the annual report and not within the MCMs that the education and outreach activities are required by.

ii. **program** *implementation* **reporting** as set forth in Part VII.A.1(e) above. Commence *implementation* reporting after three year *development* period. *Implementation* reporting may begin earlier if *implementation* begins during *development* period.

2. Public Involvement / Participation - SWMP Development / Implementation At a minimum, all covered entities must:

- a. Comply with the State Open Meetings Law and local public notice requirements, such as Open Meetings Law, when implementing a public involvement / participation program;
- b. *Develop (for newly authorized MS4s)* and *implement* a public involvement/participation program that:
 - i. identifies key individuals and groups, public and private, who are interested in or affected by the *SWMP*;

(Part VII.A.2.b.)

- ii. identifies types of input the covered entity will seek from the key individuals and groups, public and private, to support development and implementation of the SWMP program and how the input will be used; and
- iii. describes the public involvement / participation activities the *covered entity* will undertake to provide program access to those who want it and to gather the needed input. The activities included, but are not limited to a water quality hotline (report spills, dumping, construction sites of concern, etc.), stewardship activities like stream cleanups, storm drain marking, and volunteer water quality monitoring;
- iv. provide the opportunity for the public to participate in the *development*, *implementation*, review, and revision of the *SWMP*.

c. Local stormwater public contact.

Identify a local point of contact for public concerns regarding *stormwater* management and compliance with this *SPDES general permit*. The name or title of this contact and the telephone number must be published in public outreach and public participation materials and kept updated with the *Department* on the MCC form;

d. Annual report presentation.

Below are the requirements for the annual report presentation:

- i. prior to submitting the final annual report to the *Department*, by June 1 of each reporting year (see Part V.C.), present the draft annual report in a format that is open to the public, where the public can ask questions about and make comments on the report. This can be done:
 - at a meeting that is open to the public, where the public attendees are able to ask questions about and make comments on the report. This may be a regular meeting of an existing board, such as planning, zoning or the town board. It may also be a separate meeting, specifically for stormwater. If multiple covered entities are working together, they may have a group meeting (refer to Part V.C.2); or
 - on the internet by:
 - making the annual report available to the public on a website;
 - providing the public the opportunity to provide comments on the internet or otherwise; and

(Part VII.A.2.d.i.)

- making available the opportunity for the public to request an open meeting to ask questions about and make comments on the report. If a public meeting is requested by 2 or more persons, the covered entity must hold such a meeting. However, the covered entity need only hold a public meeting once to satisfy this requirement.
- ii. provide public notice about the presentation, making public the following information when noticing the presentation in accordance with the local public notice requirements:
 - the placement of the annual report on the agenda of this meeting or location on the internet;
 - the opportunity for public comment. This SPDES general permit does not require a specified time frame for public comments, although it is recommended that covered entities do provide the public an opportunity to comment for a period after the meeting. Comments received after the final annual report is submitted shall be reported with the following year's annual report. Covered entities must take into account those comments in the following year;
 - the date and time of the meeting or the date the annual report becomes available on the internet; and
 - the availability of the draft report for prior review prior to the public meeting or duration of availability of annual report on the internet;
- iii. the Department recommends that announcements be sent directly to individuals (public and private) known to have a specific interest in the covered entity's SWMP;
- iv. include a summary of comments and (intended) responses with the final annual report. Changes made to the *SWMP* in response to comments should be described in the annual report; and
- v. ensure that a copy of the final report and, beginning in 2009, the SWMP plan are available for public inspection;
- e. Develop (for newly authorized MS4s), record, periodically assess and modify as needed measurable goals; and

(Part VII.A.2.)

f. Select and implement appropriate public involvement / participation *activities* and *measurable goals* to ensure the reduction of *POCs* in *stormwater discharges* to the *MEP*.

Required SWMP Reporting

- g. **Program** *implementation* reporting for continuing *covered entities* (MS4s covered for 3 or more years on the *reporting date*). At a minimum, the *covered entity* shall report on the items below:
 - i. annual report presentation information (date, time, attendees) or information about how the annual report was made available for comment;
 - ii. comments received and intended responses (as an attachment);
 - iii. public involvement / participation *activities* (for example stream cleanups including the number of people participating, the number of calls to a water quality hotline, the number and extent of storm drain stenciling); and
 - iv. report on effectiveness of program, BMP and measurable goal assessment.
- h. Reporting for **newly regulated** *covered entities* (MS4s covered for less than 3 years on the *reporting date*). At a minimum, the *covered entity* shall report on the items below:
 - i. program development deadlines and reporting:

Complete for Year 1, 2 and 3:

- annual report presentation information (date, time, attendees);
- comments received and intended responses (as an attachment);

Complete by end of Year 2 (report changes by end of Year 3 as needed):

- key stake holders identified;
- development of public involvement / participation plan based on the covered entity's needs, POCs, target audiences, geographic areas of concern, discharges to 303(d) / TMDL waterbodies; and
- development of public involvement / participation activities (for example stream cleanups including the number of people participating, the number of calls to a dumping / water quality hotline, the number or percent of storm drains stenciled);
- ii. **program** *implementation* **reporting**, as set forth in Part VII.A.2(g) above. Commence *implementation* reporting after three year *development* period. *Implementation* reporting may begin earlier if *implementation* begins during development period.

(Part VII.A.)

Illicit Discharge Detection and Elimination (IDDE) - SWMP Development / Implementation

At a minimum, all covered entities must:

- a. Develop (for newly authorized MS4s), implement and enforce a program to detect and eliminate illicit discharges (as defined at 40CFR 122.26(b)(2)) into the small MS4;
- b. Develop (for newly authorized MS4s) and maintain a map, at a minimum within the covered entity's jurisdiction in the urbanized area and additionally designated area, showing:
 - i. the location of all *outfalls* and the names and location of all *surface waters of the State* that receive *discharges* from those *outfalls*;
 - ii. by March 9, 2010, the preliminary boundaries of the *covered entity's storm* sewersheds have been determined using GIS or other tools, even if they extend outside of the *urbanized area* (to facilitate track down), and *additionally* designated area within the *covered entity's* jurisdiction; and
 - iii. when grant funds are made available or for sewer lines surveyed during an illicit discharge track down, the *covered entity's* storm sewer system in accordance with available *State* and EPA guidance;
- c. Field verify outfall locations;
- d. Conduct an outfall reconnaissance inventory, as described in the EPA publication entitled Illicit Discharge Detection and <a href="Illicit Discharge De
- e. Map new *outfalls* as they are constructed or newly discovered within the *urbanized* area and additionally designated area;
- f. Prohibit, through a law, ordinance, or other regulatory mechanism, *illicit discharges* into the *small MS4* and *implement* appropriate enforcement procedures and actions. This mechanism must be equivalent to the *State's* model IDDE local law "NYSDEC Model Local Law to Prohibit Illicit Discharges, Activities and Connections to Separate Storm Sewer Systems". The mechanism must be certified by the attorney representing the *small MS4* as being equivalent to the *State's* model illicit discharge local law. Laws adopted during the GP-02-02 permit cycle must also be attorney-certified as effectively assuring implementation of the *State's* model IDDE law;

(Part VII.A.3.)

- g. Develop (for newly authorized MS4s) and implement a program to detect and address non-stormwater discharges, including illegal dumping, to the small MS4 in accordance with current assistance and guidance documents from the State and EPA. The program must include: procedures for identifying priority areas of concern (geographic, audiences, or otherwise) for the IDDE program; description of priority areas of concern, available equipment, staff, funding, etc.; procedures for identifying and locating illicit discharges (trackdown); procedures for eliminating illicit discharges; and procedures for documenting actions;
- h. Inform public employees, businesses, and the general public of the hazards associated with illegal *discharges* and improper disposal of waste, and maintain records of notifications;
- i. Address the categories of non-stormwater *discharges* or flows listed in Part I.A.2 as necessary;
- j. Develop (for newly authorized MS4s), record, periodically assess, and modify as needed, measurable goals; and
- k. Select and implement appropriate IDDE *BMPs* and *measurable goals* to ensure the reduction of all *POCs* in *stormwater discharges* to the *MEP*.

Required SWMP Reporting

- I. Program implementation reporting for continuing covered entities (MS4s covered for 3 or more years on the reporting date). At a minimum, the covered entity shall report on the items below:
 - i. number and percent of outfalls mapped;
 - ii. number of illicit discharges detected and eliminated;
 - iii. percent of outfalls for which an outfall reconnaissance inventory has been performed.;
 - iv. status of system mapping;
 - v. activities in and results from informing public employees, businesses, and the general public of hazards associated with illegal *discharges* and improper disposal of waste;
 - vi. regulatory mechanism status certification that law is equivalent to the *State's* model IDDE law (if not already completed and submitted with an earlier annual report); and
 - vii. report on effectiveness of program, BMP and measurable goal assessment.

(Part VII.A.3.)

- m. Reporting for **newly regulated** *covered entities* (MS4s covered for less than 3 years on the *reporting date*). At a minimum, the *covered entity* shall report on the items below:
 - i. program development deadlines and reporting:

Complete in Year 1 (revise in Year 2 and 3 if changes are made):

- describe procedures for identifying priority areas of concern (geographic, audiences, or otherwise) for IDDE program;
- describe priority areas of concern, available equipment, staff, funding, etc.; Initiate by end of Year 1; complete by end of Year 2 (revise in Year 3 if changes are made):
- describe procedures for identifying and locating illicit discharges (trackdown);
- describe procedures for eliminating illicit discharges;
- describe procedures for enforcing against illicit dischargers;
- describe procedures for documenting actions;
- describe the program being developed for informing public employees, businesses, and the general public of hazards associated with illegal discharges and improper disposal of waste;

Initiate by end of Year 1; complete by end of Year 3:

regulatory mechanism status development and adoption - by end of Year 3
certify that regulatory mechanism is equivalent to the State's model IDDE law (if
not already completed and submitted with an earlier report);

Initiate by end of Year 2; complete by end of Year 3:

- number and percent of *outfalls* mapped; and Complete by Year 3:
- outfall map.
- ii. **program** *implementation* **reporting** as set forth in Part VIII.A.3(I) above. Commence *implementation* reporting after three year *development* period. *Implementation* reporting may begin earlier if *implementation* begins during development period.
- **4.** Construction Site Stormwater Runoff Control SWMP Development / Implementation At a minimum, all *covered entities* must:
 - a. Develop (for newly authorized MS4s), implement, and enforce a program that:

(Part VII.A.4.a.)

- provides equivalent protection to the NYS SPDES General Permit for Stormwater Discharges from Construction Activities (either GP-02-01, GP-0-08-001 or GP-0-15-002), unless more stringent requirements are contained within this SPDES general permit;
- ii. addresses *stormwater* runoff to the *small MS4* from *construction activities* that result in a land disturbance of greater than or equal to one acre. Control of *stormwater discharges* from *construction activity* disturbing less than one acre must be included in the program if:
 - that construction activity is part of a larger common plan of development or sale that would disturb one acre or more; or
 - if controlling such activities in a particular watershed is required by the Department;
- iii. includes a law, ordinance or other regulatory mechanism to require a *SWPPP* for each applicable land disturbing activity that includes erosion and sediment controls that meet the *State's* most current technical standards:
 - this mechanism must be equivalent to one of the versions of the "NYSDEC Sample Local Laws for Stormwater Management and Erosion and Sediment Control"; and
 - equivalence must be documented
 - -by adoption of one of the sample local laws without changes;
 - by using the NYSDEC Gap Analysis Workbook; or
 - by adoption of a modified version of the sample law, or an alternative law, and, in either scenario, certification by the attorney representing the small MS4 that the adopted law is equivalent to one of the sample local laws.
- iv. contains requirements for construction site operators to implement erosion and sediment control management practices;
- v. allows for sanctions to ensure compliance to the extent allowable by State law;
- vi. contains requirements for construction site operators to control waste such as discarded building materials, concrete truck washout, chemicals, litter, and sanitary waste at the construction site that may cause adverse impacts to water quality, pursuant to the requirement of construction permit;
- vii. describes procedures for *SWPPP* review with consideration of potential water quality impacts and review of individual *SWPPP*s to ensure consistency with *State* and local sediment and erosion control requirements;

(Part VII.A.4.a.vii.)

- ensure that the individuals performing the reviews are adequately trained and understand the *State* and local sediment and erosion control requirements;
- all SWPPPs must be reviewed for sites where the disturbance is one acre or greater; and
- after review of SWPPPs, the covered entity must utilize the "MS4 SWPPP Acceptance Form" created by the Department and required by the SPDES General Permit for Stormwater Discharges from Construction Activity when notifying construction site owner / operators that their plans have been accepted by the covered entity;
- viii. describes procedures for receipt and follow up on complaints or other information submitted by the public regarding construction site storm water runoff;
- ix. describes procedures for site inspections and enforcement of erosion and sediment control measures including steps to identify priority sites for inspection and enforcement based on the nature of the construction activity, topography, and the characteristics of soils and receiving water;
 - the covered entity must ensure that the individual(s) performing the
 inspections are adequately trained and understand the State and local
 sediment and erosion control requirements. Adequately trained means
 receiving inspector training by a Department sponsored or approved training;
 - all sites must be inspected where the disturbance is one acre or greater;
 - covered entities must determine that it is acceptable for the owner or operator of a construction project to submit the Notice of Termination (NOT) to the *Department* by performing a final site inspection themselves or by accepting the Qualified Inspector's final inspection certification(s) required by the SPDES General Permit for Stormwater Discharges from Construction Activity. The principal executive officer, ranking elected official, or duly authorized representative (see Part VI.J.) shall document their determination by signing the "MS4 Acceptance" statement on the NOT.
- x. educates construction site owner / operators, design engineers, municipal staff and other individuals to whom these regulations apply about the municipality's construction stormwater requirements, when construction stormwater requirements apply, to whom they apply, the procedures for submission of SWPPPs, construction site inspections, and other procedures associated with control of construction stormwater;

(Part VII.A.4.a.)

- xi. ensures that construction site operators have received erosion and sediment control training before they do work within the *covered entity's* jurisdiction and maintain records of that training. Small home site construction (construction where the Erosion and Sediment Control Plan is developed in accordance with Appendix E of the "New York Standards and Specifications for Erosion and Sediment Control") is exempt from the requirements below:
 - training may be provided by the *Department* or other qualified entities (such as Soil and Water Conservation Districts);
 - the *covered entity* is not expected to perform such training, but they may cosponsor training for construction site operators in their area;
 - the *covered entity* may ask for a certificate of completion or other such proof of training; and
 - the covered entity may provide notice of upcoming sediment and erosion control training by posting in the building department or distribute with building permit application;
- xii. establishes and maintains an inventory of active construction sites, including the location of the site, owner / operator contact information;
- xiii. develop (for newly authorized MS4s), record, periodically assess and modify as needed measurable goals; and
- xiv. select and appropriate construction *stormwater BMPs* and *measurable goals* to ensure the reduction of all *POCs* in *stormwater discharges* to the *MEP*.

Required SWMP Reporting

- b. **Program** *implementation* reporting for continuing *covered entities* (MS4s covered for 3 or more years on the *reporting date*). At a minimum, the *covered entity* shall report on the items below:
 - i. number of SWPPPs reviewed;
 - ii. number and type of enforcement actions;
 - iii. percent of active construction sites inspected once;
 - iv. percent of active construction sites inspected more than once;
 - v. number of construction sites authorized for disturbances of one acre or more; and
 - vi. report on effectiveness of program, BMP and measurable goal assessment.
- c. Reporting for **newly regulated** *covered entities* (MS4s covered for less than 3 years on the *reporting date*). At a minimum, the *covered entity* shall report on the items below:

(Part VII.A.4.c.)

i. program development deadlines and reporting:

Initiate by end of Year 1:

 procedures, activities and identify personnel to educate and train construction site operators about requirements to develop and implement a SWPPP and any other requirements that must be met within the MS4's jurisdiction;

Complete in Year 1 (revise in Year 2 and 3 if changes are made):

- describe procedures for the receipt and consideration of information submitted by the public. Identify the responsible personnel;

Initiate by end of Year 1; complete by end of Year 3:

regulatory mechanism development and adoption status - by end of Year 3
certify that regulatory mechanism is equivalent to one of the NYSDEC Sample
Local Laws for Stormwater Management and Erosion and Sediment Control (if
not already completed and submitted with an earlier report);

Initiate by end of Year 2; complete by end of Year 3:

- describe procedures for SWPPP review that incorporate consideration of potential water quality impacts and ensure consistency with local sediment and erosion control requirements;
- describe procedures for construction site inspections; and
- describe procedures for enforcement of control measures and sanctions to ensure compliance.
- ii. **program** *implementation* **reporting** as set forth in Part VII.A.4(b) above. Commence *implementation* reporting after three year *development* period. *Implementation* reporting may begin earlier if *implementation* begins during development period.
- **5.** Post-Construction Stormwater Management SWMP Development/Implementation At a minimum, all *covered entities* must:
 - a. Develop (for newly authorized MS4s), implement, and enforce a program that:
 - provides equivalent protection to the NYS SPDES General Permit for Stormwater Discharges from Construction Activities (either GP-02-01, GP-0-08-001, or GP-0-15-002), unless more stringent requirements are contained within this SPDES general permit;
 - ii. addresses *stormwater* runoff from new development and redevelopment projects to the *small MS4* from projects that result in a land disturbance of greater than or

(Part VII.A.5.a.ii.)

equal to one acre. Control of *stormwater discharges* from projects of less than one acre must be included in the program if:

- that project is part of a larger common plan of development or sale; or
- if controlling such activities in a particular watershed is required by the Department;
- iii. includes a law, ordinance or other regulatory mechanism to require post construction runoff controls from new development and re-development projects to the extent allowable under *State* law that meet the *State*'s most current technical standards:
 - the mechanism must be equivalent to one of the versions of the" NYSDEC
 Sample Local Laws for Stormwater Management and Erosion and Sediment
 Control"; and
 - equivalence must be documented
 - -by adoption of one of the sample local laws without changes;
 - by using the NYSDEC Gap Analysis Workbook; or
 - by adoption of a modified version of the sample law, or an alternative law, and, in either scenario and certification by the attorney representing the small MS4 that the adopted law is equivalent to one of the sample local laws;
- iv. includes a combination of structural or non-structural management practices (according to standards defined in the most current version of the NYS Stormwater management Design Manual) that will reduce the *discharge* of pollutants to the MEP. In the development of the watershed plans, municipal comprehensive plans, open space preservation programs, local law, ordinances and land use regulations, covered entities must consider principles of *Low Impact Development* (LID), *Better Site Design* (BSD), and other *Green Infrastructure* practices to the MEP. In the development of the watershed plans, municipal comprehensive plans, open space preservation programs, local law, ordinances and land use regulations, covered entities must consider smart growth principles, natural resource protection, impervious area reduction, maintaining natural hydrologic conditions in developments, riparian buffers or set back distances for protection of environmentally sensitive areas such as streams, wetlands, and erodible soils.
 - covered entities are required to review according to the Green Infrastructure
 practices defined in the Design Manual at a site level, and are encouraged to
 review, and revise where appropriate, local codes and laws that include
 provisions that preclude green infrastructure or construction techniques
 that minimize or reduce pollutant loadings.

(Part VII.A.5.a.iv.)

- if a stormwater management practice is designed and installed in accordance with the New York State Stormwater Management Design Manual or has been demonstrated to be equivalent and is properly operated and maintained, then MEP will be assumed to be met for post-construction stormwater discharged by the practice;
- v. describes procedures for *SWPPP* review with consideration of potential water quality impacts and review of individual *SWPPP*s to ensure consistency with state and local post-construction *stormwater* requirements;
 - ensure that the individuals performing the reviews are adequately trained and understand the *State* and local post construction *stormwater* requirements;
 - ensure that the individuals performing the reviews for SWPPPs that include post-construction stormwater management practices are *qualified* professionals or under the supervision of a *qualified professional*;
 - all *SWPPP*s must be reviewed for sites where the disturbance is one acre or greater;
 - after review of SWPPPs, the covered entity must utilize the "MS4 SWPPP Acceptance Form" created by the Department and required by the SPDES General Permit for Stormwater Discharges from Construction Activity (GP-0-15-002) when notifying construction site owner / operators that their plans have been accepted by the covered entity;
 - utilize available training from sources such as Soil and Water Conservation
 Districts, Planning Councils, The New York State Department of State, USEPA,
 and/or the *Department* to educate municipal boards and Planning and Zoning
 Boards on low impact development principles, better site design approach,
 and green infrastructure applications.
- vi. maintain an inventory of post-construction stormwater management practices within the *covered entities* jurisdiction. At a minimum, include practices discharging to the *small MS4* that have been installed since March 10, 2003, all practices owned by the *small MS4*, and those practices found to cause or contribute to water quality standard violations.
 - the inventory shall include at a minimum: location of practice (street address or coordinates); type of practice; maintenance needed per the NYS Stormwater Management Design Manual, SWPPP, or other provided documentation; and dates and type of maintenance performed; and

(Part VII.A.5.a.)

- vii. ensures adequate long-term operation and maintenance of management practices identified in Part VII.5.a.vi by trained staff, including inspection to ensure that practices are performing properly.
 - The inspection shall include inspection items identified in the maintenance requirements (NYS Stormwater Management Design Manual, *SWPPP*, or other maintenance information) for the practice. *Covered entities* are not required to collect *stormwater* samples and perform specific chemical analysis;
- viii. Covered entities may include in the SWMP Plan provisions for development of a banking and credit system. MS4s must have an existing watershed plan based on which offsite alternative stormwater management in lieu of or in addition to onsite stormwater management practices are evaluated. Redevelopment projects must be evaluated for pollutant reduction greater than required treatment by the state standards. The individual project must be reviewed and approved by the *Department*. Use of a banking and credit system for new development is only acceptable in the impaired watersheds to achieve the no net increase requirement and watershed improvement strategy areas to achieve pollutant reductions in accordance with watershed plan load reduction goals. A banking and credit system must at minimum include:
 - Ensure that offset exceeds a standard reduction by factor of at least 2
 - Offset is implemented within the same watershed
 - Proposed offset addresses the POC of the watershed
 - Tracking system is established for the watershed
 - Mitigation is applied for retrofit or redevelopment
 - Offset project is completed prior to beginning of the proposed construction
 - A legal mechanism is established to implement the banking and credit system
- Develop (for newly authorized MS4s), implement, and provide adequate resources for a program to inspect development and re-development sites by trained staff and to enforce and penalize violators;
- c. Develop (for newly authorized MS4s), record, annually assess and modify as needed measurable goals; and
- d. Select and implement appropriate post-construction *stormwater BMPs* and *measurable goals* to ensure the reduction of all *POCs* in *stormwater discharges* to the *MEP*.

(Part VII.A.5.)

Required SWMP Reporting

- e. **Program** *implementation* **reporting** for **continuing** *covered entities* (MS4s covered for 3 or more years on the *reporting date*). At a minimum, the *covered entity* shall report on the items below:
 - i. number of SWPPPs reviewed;
 - ii. number and type of enforcement actions;
 - iii. number and type of post-construction stormwater management practices inventoried;
 - iv. number and type of post-construction stormwater management practices inspected;
 - v. number and type of post-construction stormwater management practices maintained;
 - vi. regulatory mechanism status certification that regulatory mechanism is equivalent to one of the "NYSDEC Sample Local Laws for Stormwater Management and Erosion and Sediment Control" (if not already done); and
 - vii. report on effectiveness of program, BMP and measurable goal assessment, and implementation of a banking and credit system, if applicable;
- f. Reporting for **newly regulated** *covered entities* (MS4s covered for less than 3 years on the *reporting date*). At a minimum, the *covered entity* shall report on the items below:
 - i. program development deadlines and reporting:

Initiate by end of Year 1; complete by end of Year 3:

regulatory mechanism development and adoption status - by end of Year 3 certify that regulatory mechanism is equivalent to one of the NYSDEC Sample Local Laws for Stormwater Management and Erosion and Sediment Control (if not already completed and submitted with an earlier report);

Initiate by end of Year 2; complete by end of Year 3:

- procedures for SWPPP review to ensure that post-construction stormwater management practices meet the most current version of the state technical standards;
- procedures for inspection and maintenance of post-construction management practices;
- procedures for enforcement and penalization of violators; and

Complete by the end of year 3:

(Part VII.A.5.f.i.)

- provide resources for the program to inspect new and re-development sites and for the enforcement and penalization of violators.
- ii. **program** *implementation* **reporting** as set forth in Part VII.A.5(e) above. Commence *implementation* reporting after three year *development* period. *Implementation* reporting may begin earlier if *implementation* begins during *development* period.

6. Pollution Prevention/Good Housekeeping For Municipal Operations - SWMP Development / Implementation

At a minimum, all covered entities must:

- a. Develop (for newly authorized MS4s) and implement a pollution prevention / good housekeeping program for municipal operations and facilities that:
 - i. addresses municipal operations and facilities that contribute or potentially contribute POCs to the small MS4 system. The operations and facilities may include, but are not limited to: street and bridge maintenance; winter road maintenance; stormwater system maintenance; vehicle and fleet maintenance; park and open space maintenance; municipal building maintenance; solid waste management; new construction and land disturbances; right-of-way maintenance; marine operations; hydrologic habitat modification; or other;
 - ii. at a minimum frequency of once every three years, perform and document a self assessment of all municipal operations addressed by the SWMP to:
 - determine the sources of pollutants potentially generated by the *covered entity*'s operations and facilities; and
 - identify the municipal operations and facilities that will be addressed by the pollution prevention and good housekeeping program, if it is not done already;
 - iii. determines management practices, policies, procedures, etc. that will be developed and implemented to reduce or prevent the discharge of (potential) pollutants. Refer to management practices identified in the "NYS Pollution Prevention and Good Housekeeping Assistance Document" and other guidance materials available from the EPA, State, or other organizations;
 - iv. prioritizes pollution prevention and good housekeeping efforts based on geographic area, potential to improve water quality, facilities or operations most in need of modification or improvement, and *covered entity*'s capabilities;

(Part VII.A.6.a.)

- v. addresses pollution prevention and good housekeeping priorities;
- vi. includes an employee pollution prevention and good housekeeping training program and ensures that staff receive and utilize training;
- vii. requires third party entities performing contracted services, including but not limited to street sweeping, snow removal, lawn / grounds care, etc., to meet permit requirements as the requirements apply to the activity performed; and
- viii. requires *municipal* operations and facilities that would otherwise be subject to the NYS Multi-sector General Permit (MSGP, GP-0-12-001) for industrial stormwater discharges to prepare and *implement* provisions in the SWMP that comply with Parts III. A, C, D, J, K and L of the MSGP. The covered entity must also perform monitoring and record keeping in accordance with Part IV. of the MSGP. Discharge monitoring reports must be attached to the MS4 annual report. Those operations or facilities are not required to gain coverage under the MSGP. *Implementation* of the above noted provisions of the SWMP will ensure that MEP is met for discharges from those facilities;
- b. Consider and incorporate cost effective runoff reduction techniques and green infrastructure in the routine upgrade of the existing stormwater conveyance systems and municipal properties to the MEP. Some examples include replacement of closed drainage with grass swales, replacement of existing islands in parking lots with rain gardens, or curb cuts to route the flow through below grade infiltration areas or other low cost improvements that provide runoff treatment or reduction.
- c. Develop (for newly authorized MS4s), record, periodically assess and modify as needed measurable goals; and
- d. Select and implement appropriate pollution prevention and good housekeeping *BMPs* and *measurable goals* to ensure the reduction of all *POCs* in *stormwater discharges* to the *MEP*.
- e. Adopt techniques to reduce the use of fertilizers, pesticides, and herbicides, as well as potential impact to surface water.

Required SWMP Reporting

f. **Program** *implementation* reporting for continuing *covered entities* (MS4s covered for 3 or more years on the *reporting date*). *Covered entities* are required to report on

(Part VII.A.6.f.)

all municipal operations and facilities within their jurisdiction (urbanized area and additionally designated area) that their program is addressing. The covered entity shall report at a minimum on the items below:

- i. indicate the *municipal* operations and facilities that the pollution prevention and good housekeeping program assessed;
- ii. describe, if not done so already, the management practices, policies and procedures that have been developed, modified, and / or implemented and report, at a minimum, on the items below that the *covered entity's* pollution prevention and good housekeeping program addressed during the reporting year:
 - acres of parking lot swept;
 - miles of street swept;
 - number of catch basins inspected and, where necessary, cleaned;
 - post-construction control stormwater management practices inspected and, where necessary, cleaned;
 - pounds of phosphorus applied in chemical fertilizer
 - pounds of nitrogen applied in chemical fertilizer; and
 - acres of pesticides / herbicides applied.
- iii. staff training events and number of staff trained; and
- iv. report on effectiveness of program, *BMP* and *measurable goal* assessment. If the pollution prevention and good housekeeping program addresses other operations than what is listed above in Part VII.A.6.a(ii), the *covered entity* shall report on items that will demonstrate program effectiveness.
- g. Reporting for **newly regulated** *covered entities* (MS4s covered for less than 3 years on the *reporting date*). *Covered entities* are required to report on all *municipal* operations and facilities within their jurisdiction (*urbanized area* and *additionally designated area*) that their program is addressing. The *covered entity* shall report at a minimum on the items below:
 - i. program development deadlines and reporting (first three years after authorization is granted):

Complete by end of Year 1:

- identify the municipal operations and facilities that will be considered for inclusion in the pollution prevention and good housekeeping program;
- describe the pollution prevention and good housekeeping program priorities (geographic area, potential to improve water quality; facilities or operations most in need of modification or improvement);

(Part VII.A.6.g.i.)

- describe management practices, policies, procedures, etc. that will be developed or modified;
- identify the staff and equipment available;

Initiate by end of Year 2; complete by end of Year 3:

- describe employee pollution prevention and good housekeeping program training program and begin training, report on number of staff trained; and

Complete by end of Year 3:

- description of developed management practices.
- ii. **program** *implementation* **reporting** as set forth in Part VII.A.6.(d) above. Commence reporting after three year *development* permit. *Implementation* reporting may begin earlier if *implementation* begins during development period.

PART VIII. MINIMUM CONTROL MEASURES - TRADITIONAL NON-LAND USE CONTROL AND NON-TRADITIONAL MS4s

A. Traditional Non-Land Use Control and Non-traditional MS4 Minimum Control Measures (MCMs)

These MCMs apply to *traditional non-land use control MS4s* and *non-traditional MS4s*. The SWMP for these *small MS4s* must be comprised of the 6 MCMs below. It is recommended that covered entities refer to assistance and guidance documents available from the *State* and EPA.

Under this *SPDES general permit*, the continuing *covered entities* are required to implement their SWMP, including the MCM requirements below. Newly regulated covered entities are required to develop their SWMP, containing the MCM requirements below, within the first 3 years of coverage and then commence implementation.

The covered entity may develop (for newly authorized MS4s) and / or implement their SWMP within their jurisdiction on their own. The covered entity may also develop (for newly authorized MS4s) and / or implement part or all of their SWMP through an intermunicipal program with another covered entity(s) or through other cooperative or contractual agreements with third parties that provide services to the covered entity(s).

For each of the elements of the SWMP plan, the *covered entity* must identify (i) the agencies and/or offices that would be responsible for implementing the SWMP plan element and (ii) any protocols for coordination among such agencies and/or offices necessary for the implementation of the plan element.

To comply with the requirements of this *SPDES general permit*, the *traditional non-land use control MS4s* and *non-traditional MS4s* should consider their public to be the employee / user population, visitors, or contractors / developers. Examples of the public include, but are not limited to:

- transportation *covered entities* general public using or living along transportation systems, staff, contractors;
- educational covered entities faculty, other staff, students, visitors;
- other government *covered entities* staff, contractors, visitors.

Public Education and Outreach on Stormwater Impacts SWMP Development / Implementation

At a minimum, all covered entities must:

a. Identify *POC*s, waterbodies of concern, geographic areas of concern, target audiences;

(Part VIII.A.1.)

- b. Develop (for newly authorized MS4s) and implement an ongoing public education and outreach program designed to describe:
 - i. the impacts of stormwater discharges on waterbodies;
 - ii. *POCs* and their sources;
 - iii. steps that contributors of these pollutants can take to reduce pollutants in *stormwater* runoff; and
 - iv. steps that contributors of non-stormwater discharges can take to reduce pollutants (non-stormwater discharges are listed in Part I.A.2);
- c. Educational materials may be made available at, locations including, but not limited to:
 - i. at service areas, lobbies, or other locations where information is made available;
 - ii. at staff training;
 - iii. on covered entity's website;
 - iv. with pay checks; and
 - v. in employee break rooms;
- d. *Develop (for newly authorized MS4s)*, record, periodically assess and modify as needed *measurable goals*; and
- e. Select and implement appropriate education and outreach *activities* and *measurable goals* to ensure the reduction of all *POCs* in *stormwater discharges* to the *MEP*.

Required SWMP Reporting

- f. At a minimum, the *covered entity* shall report on the items below:
 - i. list education / outreach *activities* performed and provide any results (number of people attended, amount of materials distributed, etc.);
 - ii. education of the public about the hazards associated with illegal *discharges* and improper disposal of waste as required by Part VIII.A.3, may be reported in this section;
 - iii. covered entity's performing the education and outreach activities required by other MCMs (listed below), may report on those activities in MCM 1 and provide the following information applicable to their program:
 - IDDE education *activities* planned or completed for the public, as required by Part VIII.A.3;
 - construction site stormwater control training planned or completed, as required by Part VIII.A.4; and
 - employee pollution prevention / good housekeeping training planned or completed, as required by Part VIII.A.6;

To facilitate shared annual reporting, if the education and outreach activities

(Part VIII.A.1.f.iii.)

above are implemented by a third party, and the third party is completing the associated portions of the annual report, that third party may report on the education and outreach activities within MCM 1 of the annual report and not within the MCMs that the education and outreach activities are required by;

- iv. report on effectiveness of program, BMP and measurable goal assessment; and
- v. maintain records of all training activities
- g. Reporting for **newly regulated** *covered entities* (MS4s covered for less than 3 years on the *reporting date*). At a minimum, the *covered entity* shall report on the items below:
 - i. program development deadlines and reporting:

Complete in Year 1 (report changes in Year 2 and 3 as needed):

- list (and describe if necessary) POCs;
- development of education and outreach program and activities for the public that address POCs, geographic areas of concern, and / or discharges to 303(d) / TMDL waterbodies;
- covered entities developing education and outreach programs required by other MCMs (listed below), may report on development (and implementation of

those activities, if occurring during the three year development period) in MCM 1 and provide the following information applicable to their program:

- IDDE education *activities* planned or completed for the public, as required by Part VIII.A.3;
- construction site stormwater control training planned or completed, as required by Part VIII.A.4; and
- employee pollution prevention / good housekeeping training planned or completed, as required by Part VIII.A.6.

To facilitate shared annual reporting, if the education and outreach activities above are implemented by a third party, and the third party is completing the associated portions of the annual report, that third party may report on the education and outreach activities within MCM 1 of the annual report and not within the MCMs that the education and outreach activities are required by.

- ii. **Program** *implementation* **reporting** as set forth in Part VIII.A.1(f) above. Commence *implementation* reporting after three year *development* period. *Implementation* reporting may begin earlier if *implementation* begins during *development* period.
- **2.** Public Involvement/Participation SWMP Development / Implementation At a minimum, all *covered entities* must:

(Part VIII.A.2.)

- a. Comply with *State* and local public notice requirements identified below when implementing a public involvement / participation program:
 - i. traditional non-land use control MS4s shall comply with the State Open Meetings Law and local public notice requirements, such as Open Meetings Law; and
 - ii. traditional non-land use control MS4s and non-traditional MS4s may comply with this requirement by determining who their public is (staff, visitors, contractors, etc.) and posting notifications (as needed) in areas viewable by the public. Such areas include common areas, bulletin boards, agency/office web pages, etc. For small MS4s whose public are in multiple locations, notifications shall be made available to the public in all locations within the urbanized or additionally designated areas;
- b. Provide the opportunity for the public to participate in the *development*, *implementation*, review, and revision of the *SWMP*;

c. Local stormwater public contact.

Identify a local point of contact for public concerns regarding *stormwater* management and compliance with this *SPDES general permit*. The name or title of this contact and the telephone number must be published in public outreach and public participation materials and kept updated with the *Department* on the MCC form;

d. Annual report presentation.

Below are the requirements for the annual report presentation:

- i. prior to submitting the final annual report to the *Department*, by June 1 of each reporting year (see Part V.C.), present the draft annual report in a format that is open to the public, where the public can ask questions and make comments on the report. This can be done:
 - at a meeting that is open to the public, where the public attendees are able to ask questions about and make comments on the report. This may be a regular meeting of an existing board. It may also be a separate meeting, specifically for *stormwater*. If multiple *covered entities* are working together, they may have a group meeting (refer to Part V.C.2); or
 - on the internet by:
 - making the annual report available to the public on a website:
 - providing the public the opportunity to provide comments on the internet or otherwise; and

(Part VIII.A.2.d.i.)

- making available the opportunity for the public to request an open public meeting to ask questions about and make comments on the report;
- ii. traditional non-land use control MS4s must comply with Part VIII.A.2.(d)(i) above. If they choose to present the draft annual report at a meeting, it may be presented at an existing meeting (e.g. a meeting of the Environmental Management Council, Water Quality Coordinating Committee, other agencies, or a meeting specifically for stormwater), or made available for review on the internet. The covered entity must make public the following information when noticing the presentation in accordance with Open Meetings Law or other local public notice requirements:
 - the placement of the annual report on the agenda of this meeting or location on the internet:
 - the opportunity for public comment. This SPDES general permit does not require a specified time frame for public comments, although it is recommended that covered entities provide the public an opportunity to comment for a period after the meeting. Comments received after the final annual report is submitted shall be reported with the following year's annual report. Covered entities must take into account those comments in the following year;
 - the date and time of the meeting or date annual report becomes available on the internet; and
 - the availability of the draft report for review prior to the public meeting or duration of availability of the annual report on the internet;
- iii. *non-traditional MS4s* typically do not have regular meetings during which a presentation on the annual report can be made. Those *covered entities* may comply with this requirement by either:
 - noticing the availability of the report for public comment by posting a sign, posting on web site, or other methods with information about the availability and location where the public can view it and contact information for those that read the report to submit comments; or
 - following the internet presentation as explained in Part VIII.A.2(d)(i) above;
- iv. the *Department* recommends that announcements be sent directly to individuals (public and private interested parties) known to have a specific interest in the covered entity's *SWMP*;

(Part VIII.A.2.d.)

- v. include a summary of comments and intended responses with the final annual report. Changes made to the *SWMP* in response to comments should be described in the annual report; and
- vi. ensure that a copy of the final report and, beginning in 2009, the SWMP plan are available for public inspection;
- e. Develop (for newly authorized MS4s), record, periodically assess and modify as needed measurable goals; and
- f. Select and implement appropriate public involvement / participation *activities* and *measurable goals* to ensure the reduction of all of the *POCs* in *stormwater discharges* to the *MEP*.

Required SWMP Reporting

- g. **Program** *implementation* reporting for continuing *covered entities* (MS4s covered for 3 or more years on the *reporting date*). At a minimum, the *covered entity* shall report on the items below:
 - i. annual report presentation information (date, time, attendees) or information about how the annual report was made available for comment;
 - ii. comments received and intended responses (as an attachment); and
 - iii. report on effectiveness of program, BMP and measurable goal assessment;
- h. Reporting for **newly regulated** *covered entities* (MS4s covered for less than 3 years on the *reporting date*). At a minimum, the *covered entity* shall report on the items below:
 - i. program development deadlines and reporting: Complete for Year 1, 2, and 3:
 - annual report presentation information (date, time, attendees) or information about how the annual report was made available for comment; and
 - comments received and intended responses (as an attachment).
 - ii. **program** *implementation* **reporting** as set forth in Part VIII.A.2.g above. Commence *implementation* reporting after three year *development* period. *Implementation* reporting may begin earlier if *implementation* begins during development period.
- Illicit Discharge Detection and Elimination (IDDE) SWMP Development / Implementation

At a minimum, all covered entities must:

(Part VIII.A.3.)

- a. Develop (for newly authorized MS4s), implement and enforce a program to detect and eliminate illicit discharges (as defined at 40CFR 122.26(b)(2)) into the small MS4;
- b. Develop (for newly authorized MS4s) and maintain a map, at a minimum within the covered entity's jurisdiction in the urbanized area and additionally designated area, showing:
 - i. the location of all *outfalls* and the names and location of all *surface waters of the State* that receive *discharges* from those *outfalls*;
 - ii. by March 9, 2010, the preliminary boundaries of the *covered entity's storm* sewersheds determined using GIS or other tools, even if they extend outside of the *urbanized area* (to facilitate trackdown), and *additionally designated* area within the *covered entity's* jurisdiction; and
 - iii. when grant funds are made available or for sewer lines surveyed during an illicit discharge trackdown, the *covered entity's* storm sewer system in accordance with available *State* and EPA guidance;
- c. Field verify *outfall* locations;
- d. Conduct an outfall reconnaissance inventory, as described in the EPA publication entitled Illicit Discharge Detection and Elimination: A Guidance Manual for Program Development and Technical Assessment, addressing every outfall within the urbanized area and additionally designated area within the covered entity's jurisdiction at least once every five years, with reasonable progress each year;
- e. Map new *outfalls* as they are constructed or discovered within the *urbanized area* or *additionally designated* area;
- f. Prohibit *illicit discharges* into the *small MS4* and *implement* appropriate enforcement procedures and actions below, as applicable:
 - i. for traditional non-land use control MS4s:
 - effectively prohibit, through a law, ordinance, or other regulatory mechanism, illicit discharges into the small MS4 and implement appropriate enforcement procedures and actions; and
 - the law, ordinance, or other regulatory mechanism must be equivalent to the State's model IDDE local law "NYSDEC Model Local Law to Prohibit Illicit Discharges, Activities and Connections to Separate Storm Sewer Systems" developed by the State, as determined and certified to be equivalent by the attorney representing the small MS4; and

(Part VIII.A.3.f.)

- ii. for non-traditional MS4s:
 - prohibit and enforce against illicit discharges through available mechanisms
 (i.e. tenant lease agreements, bid specifications, requests for proposals,
 standard contract provisions, connection permits, maintenance directives /
 BMPS, access permits, consultant agreements, internal policies);
 - procedures or policies must be developed for implementation and enforcement of the mechanisms;
 - a written directive from the person authorized to sign the NOI stating that updated mechanisms must be used and who (position(s)) is responsible for ensuring compliance with and enforcing the mechanisms for the *covered* entity's IDDE program; and
 - the mechanisms and directive must be equivalent to the *State*'s model illicit discharge local law;
- g. Develop (for newly authorized MS4s) and implement a program to detect and address non-stormwater discharges, including illegal dumping, to the small MS4. The program must include: procedures for identifying priority areas of concern (geographic, audiences, or otherwise) for IDDE program; description of priority areas of concern, available equipment, staff, funding, etc.; procedures for identifying and locating illicit discharges (trackdown); procedures for eliminating illicit discharges; and procedures for documenting actions;
- h. Inform the public of the hazards associated with illegal *discharges* and the improper disposal of waste;
- i. Address the categories of non-stormwater *discharges* or flows listed in Part I.A.2 as necessary and maintain records of notification;
- j. Develop (for newly authorized MS4s), record, periodically assess, and modify as needed, measurable goals; and
- k. Select and implement appropriate IDDE *BMPs* and *measurable goals* to ensure the reduction of all *POCs* in *stormwater discharges* to the *MEP*

Required SWMP Reporting

- I. Program implementation reporting for continuing covered entities (MS4s covered for 3 or more years on the reporting date). At a minimum, the covered entity shall report on the items below:
 - i. number and percent of outfalls mapped;

(Part VIII.A.3.I.)

- ii. number of illicit discharges detected and eliminated;
- iii. percent of outfalls for which an outfall reconnaissance inventory has been performed.;
- iv. status of system mapping;
- v. activities to and results from informing the public of hazards associated with illegal *discharges* and improper disposal of waste;
- vi. for traditional non-land use control MS4s, regulatory mechanism status certification that law is equivalent to the *State*'s model *IDDE* local law (if not already completed and submitted with a prior annual report); and
- vii. report on effectiveness of program, BMP and measurable goal assessment.
- m. Required reporting for **newly authorized** *covered entities* (MS4s covered for less than 3 years on the *reporting date*). At a minimum, the *covered entity* shall report on the items below:
 - i. program development deadlines and reporting:

Initiate by end of Year 1; complete by end of Year 3:

- regulatory mechanism development and adoption - by end of Year 3 certify that regulatory mechanism is equivalent to the *State's* model *IDDE* local law (traditional non-land use control MS4s) or certification of equivalence may be accomplished as set forth in Part VIII.A.3(f)(ii).

Complete in Year 1 (revise in Year 2 and 3 if changes are made):

- describe procedures for identifying priority areas of concern (geographic, audiences, or otherwise) for IDDE program;
- describe priority areas of concern, available equipment, staff, funding, etc.;

Initiate by end of Year 1; complete by end of Year 2 (revise in Year 3 if changes are made):

- describe procedures for identifying and locating illicit discharges (trackdown);
- describe procedures for eliminating illicit discharges;
- describe procedures for enforcing against illicit dischargers;
- describe procedures for documenting actions;
- describe the program being developed for informing the public of hazards associated with illegal discharges and improper disposal of waste;

Initiate by end of Year 2; complete by end of Year 3:

- number and percent of *outfalls* mapped;

(Part VIII.A.3.m.i.)

Complete by Year 3:

- outfall map; and
- ii. **program** *implementation* **reporting** as set forth in Part VIII.A.3(I) above. Commence *implementation* reporting after three year *development* period. *Implementation* reporting may begin earlier if *implementation* begins during development period.
- **4.** Construction Site Stormwater Runoff Control SWMP Development / Implementation At a minimum, all *covered entities* must:
 - a. Develop (for newly authorized MS4s), implement, and enforce a program that:
 - i. provides equivalent protection to the NYS SPDES General Permit for Stormwater Discharges from Construction Activities, unless more stringent requirements are contained within this *SPDES general permit*;
 - ii. addresses *stormwater* runoff to the *small MS4* from *construction activities* that result in a land disturbance of greater than or equal to one acre. Control of *stormwater discharges* from *construction activity* disturbing less than one acre must be included in the program if:
 - that *construction activity* is part of a *larger common plan of development or* sale that would disturb one acre or more; or
 - if controlling such activities in a particular watershed is required by the Department;
 - iii. incorporates mechanisms for construction runoff requirements from new development and redevelopment projects to the extent allowable under *State* and local law that meet the *State*'s most current technical standards:
 - through available mechanisms (i.e. tenant lease agreements, bid specifications, requests for proposals, standard contract provisions, connection permits, maintenance directives / BMPS, access permits, consultant agreements, internal policies);
 - procedures or policies must be developed for implementation and enforcement of the mechanisms;
 - a written directive from the person authorized to sign the NOI stating that updated mechanisms must be used and who (position(s)) is responsible for ensuring compliance with and enforcing the mechanisms for construction projects that occur on property owned, under easement to, within the

(Part VIII.A.4.a.iii.)

right-of-way of, or under the maintenance jurisdiction by the *covered entity* or within the maintenance jurisdiction of the MS4; and

- the mechanisms and directive must be equivalent to the requirements of the NYS SPDES General Permit for Stormwater Discharges from Construction Activities.
- iv. allows for sanctions to ensure compliance to the extent allowable by State law;
- v. describes procedures for receipt and follow up on complaints or other information submitted by the public regarding construction site stormwater runoff;
- vi. educates construction site operators, design engineers, *municipal* staff and other individuals to whom these regulations apply about the construction requirements in the *covered entity's* jurisdiction, including the procedures for submission of *SWPPPs*, construction site inspections, and other procedures associated with control of construction stormwater;
- vii. Ensures that construction site contractors have received erosion and sediment control training, including the *trained contractors* as defined in the SPDES general permit for construction, before they do work within the *covered entity's* jurisdiction:
 - training may be provided by the *Department* or other qualified entities (such as Soil and Water Conservation Districts);
 - the *covered entity* is not expected to perform such training, but they may cosponsor training for construction site operators in their area;
 - the *covered entity* may ask for a certificate of completion or other such proof of training; and
 - the covered entity may provide notice of upcoming sediment and erosion control training by posting in the building department or distribute with building permit application.
- viii.establishes and maintains an inventory of active construction sites, including the location of the site, owner / operator contact information;
- ix. develop (for newly authorized MS4s), record, periodically assess and modify as needed measurable goals; and

(Part VIII.A.4.a.)

x. select and implement appropriate construction stormwater *BMPs* and *measurable goals* to ensure the reduction of all *POCs* in *stormwater discharges* to the *MEP*.

Required SWMP Reporting

- b. **Program** *implementation* reporting for continuing *covered entities* (MS4s covered for 3 or more years on the *reporting date*). At a minimum, the *covered entity* shall report on the items below:
 - i. number and type of sanctions employed;
 - ii. status of regulatory mechanism certify that mechanisms will assure compliance with the NYS SPDES General Permit for Stormwater Discharges from Construction Activities;
 - iii. number of construction sites authorized for disturbances of one acre or more;
 - iv. report on effectiveness of program, BMP and measurable goal assessment.
- c. Reporting for **newly regulated** *covered entities* (MS4s covered for less than 3 years on the *reporting date*). At a minimum, the *covered entity* shall report on the items below:
 - i. Program development deadlines and reporting: Initiate by end of Year 1:
 - procedures, activities and identify personnel to educate and train construction site operators about requirements to develop and implement a SWPPP and any other requirements that must be met within the MS4's jurisdiction;

Initiate by the end of Year 1; complete by the end of Year 3:

 status of mechanism for construction runoff requirements - by end of Year 3 certify that mechanisms will assure compliance with the NYS SPDES General Permit for Stormwater Discharges from Construction Activities; and

Complete in Year 1 (revise in Year 2 and 3 if changes are made):

- describe procedures for the receipt and consideration of information submitted by the public. Identify the responsible personnel.
- ii. Program implementation reporting as set forth in Part VIII.A.4(b) above. Commence *implementation* reporting after three year development period. *Implementation* reporting may begin earlier if *implementation* begins during development period.

(Part VIII.A.)

- **5.** Post-Construction Stormwater Management SWMP Development / Implementation At a minimum, all *covered entities* must:
 - a. Develop (for newly authorized MS4s), implement, and enforce a program that:
 - provides equivalent protection to the NYS SPDES General Permit for Stormwater Discharges from Construction Activities, unless more stringent requirements are contained within this SPDES general permit;
 - ii. addresses *stormwater* runoff from new development and redevelopment projects to the *small MS4* from projects that result in a land disturbance of greater than or equal to one acre. Control of *stormwater discharges* from projects of less than one acre must be included in the program if:
 - that project is part of a larger common plan of development or sale;
 - if controlling such activities in a particular watershed is required by the Department;
 - iii. incorporates enforceable mechanisms for post-construction runoff control from new development and re-development projects to the extent allowable under *State* or local law that meet the *State*'s most current technical standards:
 - through available mechanisms (i.e. tenant lease agreements, bid specifications, requests for proposals, standard contract provisions, connection permits, maintenance directives / BMPS, access permits, consultant agreements, internal policies);
 - procedures or policies must be developed for implementation and enforcement of the mechanisms;
 - a written directive from the person authorized to sign the NOI stating that updated mechanisms must be used and who (position(s)) is responsible for ensuring compliance with and enforcing the mechanisms for construction projects that occur on property owned by the *covered entity* or within the maintenance jurisdiction of the MS4; and
 - the mechanisms and directive must assure compliance with the requirements of the NYS SPDES General Permit for Stormwater Discharges from Construction Activities;
 - iv. includes a combination of structural or non-structural management practices (according to standards defined in the most current version of the NYS Stormwater management Design Manual) that will reduce the *discharge* of pollutants to the MEP. In the development of environmental plans such as watershed plans, open space preservation programs, local laws, and ordinances covered entities must incorporate principles of *Low Impact Development* (LID), *Better Site Design* (BSD) and other *Green Infrastructure* practices to the MEP.

(Part VIII.A.5.a.iv.)

Covered entities must consider natural resource protection, impervious area reduction, maintaining natural hydrologic condition in developments, buffers or set back distances for protection of environmentally sensitive areas such as streams, wetlands, and erodible soils in the development of environmental plans.

- if a stormwater management practice is designed and installed in accordance with the New York State Stormwater Management Design Manual or has been demonstrated to be equivalent and is properly operated and maintained, then MEP will be assumed to be met for the post construction stormwater discharged by the practice;
- v. establish and maintain an inventory of post-construction stormwater management practices to include at a minimum practices discharging to the *small MS4* that have been installed since March 10, 2003, those owned by the small MS4, and those found to cause water quality standard violations.
 - the inventory shall include, at a minimum: location of practice (street address or coordinates); type of practice; maintenance needed per the NYS Stormwater Management Design Manual, SWPPP, or other provided documentation; and dates and type of maintenance performed; and
- vi. ensures adequate long-term operation and maintenance of management practices by trained staff, including assessment to ensure that the practices are performing properly.
 - The assessment shall include the inspection items identified in the maintenance requirements (NYS Stormwater Management Design Manual, SWPPP, or other maintenance information) for the practice. Covered entities are not required to collect stormwater samples and perform specific chemical analysis;
- vii. Covered entities may include in the SWMP Plan provisions for development of a banking and credit system. MS4s must have an existing watershed plan based on which offsite alternative stormwater management in lieu of or in addition to onsite stormwater management practices are evaluated. Redevelopment projects must be evaluated for pollutant reduction greater than required treatment by the state standards. The individual project must be reviewed and approved by the *Department*. Use of a banking and credit system for new development is only acceptable in the impaired watersheds to achieve the no net increase requirement and watershed improvement strategy areas to achieve pollutant reductions in accordance with watershed plan load reduction goals. A banking and credit system must at minimum include:

(Part VIII.A.5.a.vii.)

- Ensures offset exceeds standard reduction by factor of at least 2
- Offset is implemented within the same watershed
- Proposed offset addresses the POC of the watershed
- Tracking system is established for the watershed
- Mitigation is applied for retrofit or redevelopment
- Offset project is completed prior to beginning the proposed construction
- A legal mechanism is established to implement the banking and credit system
- Develop (for newly authorized MS4s), implement, and provide adequate resources for a program to inspect development and re-development sites by trained staff and to enforce and employ sanctions;
- c. Develop (for newly authorized MS4s), record, annually assess and modify as needed measurable goals; and
- d. Select and implement appropriate post-construction *stormwater BMPs* and *measurable goals* to ensure the reduction of all *POCs* in *stormwater discharges* to the *MEP*.

Required SWMP Reporting

- e. Program *implementation* reporting for continuing *covered entities* (MS4s covered for 3 or more years on the *reporting date*). At a minimum, the *covered entity* shall report on the items below:
 - i. number and type of sanctions;
 - ii. number and type of post-construction stormwater management practices;
 - iii. number and type of post-construction stormwater management practices inspected;
 - iv. number and type of post-construction stormwater management practices maintained;
 - v. status of regulatory mechanism, equivalent mechanism, that regulatory mechanism is equivalent; and
 - vi. report on effectiveness of program, *BMP* and *measurable goal* assessment, and implementation of a banking and credit system, if applicable.
- f. Program reporting for **newly regulated** *covered entities* (MS4s covered for less than 3 years on the *reporting date*). At a minimum, the *covered entity* shall report on the items below:

(Part VIII.A.5.f.)

i. program development deadlines and reporting:

Initiate by end of Year 1; complete by end of Year 3:

 mechanism of post-construction stormwater management - by end of Year 3 certify that mechanisms will assure compliance with the NYS Construction General Permit (GP-0-15-002);

Initiate by end of Year 2; complete by end of Year 3:

- procedures for inspection and maintenance of post-construction management practices; and
- procedures for enforcement and penalization of violators;
- ii. **program** *implementation* **reporting** as set forth in Part VIII.A.5(e). Commence *implementation* reporting after three year development period. *Implementation* reporting may begin earlier if *implementation* begins during *development* period.

6. Pollution Prevention/Good Housekeeping For Municipal Operations SWMP Development / Implementation

At a minimum, all covered entities must:

- a. Develop (for newly authorized MS4s) and implement a pollution prevention / good housekeeping program for municipal operations and facilities that:
 - i. addresses municipal operations and facilities that contribute or potentially contribute POCs to the small MS4 system. The operations and facilities may include, but are not limited to: street and bridge maintenance; winter road maintenance; stormwater system maintenance; vehicle and fleet maintenance; park and open space maintenance; municipal building maintenance; solid waste management; new construction and land disturbances; right-of-way maintenance; marine operations; hydrologic habitat modification, or other;
 - ii. includes the performance and documentation of a self assessment of all municipal operations to:
 - determine the sources of pollutants potentially generated by the covered entity's operations and facilities; and
 - identify the municipal operations and facilities that will be addressed by the pollution prevention and good housekeeping program, if it is not done already;
 - iii. determines management practices, policies, procedures, etc. that will be developed and implemented to reduce or prevent the discharge of (potential)

(Part VIII.A.6.a.iii.)

- pollutants. Refer to *management practices* identified in the "NYS Pollution Prevention and Good Housekeeping Assistance Document" or other guidance materials available from the EPA, the *State*, or other organizations;
- iv. prioritizes pollution prevention and good housekeeping efforts based on geographic area, potential to improve water quality, facilities or operations most in need of modification or improvement, and *covered entity*'s capabilities;
- v. addresses pollution prevention and good housekeeping priorities;
- vi. includes an employee pollution prevention and good housekeeping training program and ensure that staff receive and utilize training;
- vii. requires third party entities performing contracted services, including but not limited to, street sweeping, snow removal, lawn / grounds care, etc., to make the necessary certification in Part IV.G; and
- viii. requires *municipal* operations and facilities that would otherwise be subject to the NYS Multisector General Permit (MSGP, GP-0-12-001) for industrial stormwater discharges to prepare and *implement* provisions in the SWMP that comply with Parts III. A, C, D, J, K and L of the MSGP. The covered entity must also perform monitoring and record keeping in accordance with Part IV. of the MSGP. Discharge monitoring reports must be attached to MS4 annual report. Those operations or facilities are not required to gain coverage under the MSGP. *Implementation* the above noted provisions of the SWMP will ensure that MEP is met for discharges from those facilities;
- b. Consider and incorporate cost effective runoff reduction techniques and green infrastructure in the routine upgrade of the existing stormwater conveyance systems and municipal properties to the MEP. Some examples include replacement of closed drainage with grass swales, replacement of the existing islands in parking lots with rain garden, or curb cuts to route the flow through below grade infiltration areas or other low cost improvements that provide runoff treatment or reduction.
- c. Develop (for newly authorized MS4s), record, periodically assess and modify as needed measurable goals; and

(Part VIII.A.6.)

- d. Select and implement appropriate pollution prevention and good housekeeping *BMPs* and *measurable goals* to ensure the reduction of all *POCs* in *stormwater discharges* to the *MEP*.
- e. Adopt techniques to reduce the use of fertilizers, pesticides, and herbicides, as well as potential impact to surface water.

Required SWMP Reporting

- f. **Program** *implementation* **reporting** for **continuing** *covered entities* (MS4s covered for 3 or more years on the *reporting date*). *Covered entities* are required to report on all *municipal* operations and facilities within their jurisdiction (*urbanized area* and *additionally designated area*) that their program is addressing. The *covered entity* shall report at a minimum on the items below:
 - i. indicate the *municipal* operations and facilities that the pollution prevention and good housekeeping program assessed;
 - ii. describe, if not done so already, the management practices, policies and procedures that have been developed, modified, and / or implemented and report, at a minimum, on the items below that the *covered entity's* pollution prevention and good housekeeping program addresses during the reporting year:
 - acres of parking lot swept;
 - miles of street swept;
 - number of catch basins inspected and, where necessary, cleaned;
 - post-construction control stormwater management practices inspected and, where necessary, cleaned;
 - pounds of phosphorus applied in chemical fertilizer
 - pounds of nitrogen applied in chemical fertilizer; and
 - acres of pesticides / herbicides applied.
 - iii. staff training events and number of staff trained; and
 - iv. report on effectiveness of program, *BMP* and *measurable goal* assessment. If the pollution prevention and good housekeeping program addresses other operations than what is listed above in Part VIII.A.6.a(ii), the *covered entity* shall report on items that will demonstrate program effectiveness.
- g. Reporting for **newly regulated** *covered entities* (MS4s covered for less than 3 years on the *reporting date*). *Covered entities* are required to report on all *municipal* operations and facilities within their jurisdiction (*urbanized area* and *additionally*

(Part VIII.A.6.g.)

designated area) that their program is addressing. The covered entity shall report at a minimum on the items below:

i. program development deadlines and reporting:

Complete by end of Year 1:

- identify the municipal operations and facilities that will be considered for inclusion in the pollution prevention and good housekeeping program;
- describe the pollution prevention and good housekeeping program priorities (geographic area, potential to improve water quality; facilities or operations most in need of modification or improvement);
- describe management practices, policies, procedures, etc. that will be developed or modified;
- identify the staff and equipment available;

Initiate by Year 2; complete Year 3:

- describe employee pollution prevention and good housekeeping program training program and begin training, report on number of staff trained;
 Complete by end of Year 3:
- description of developed management practices.

ii. **program** *implementation* **reporting** as set forth in Part VIII.A.6(d) above. Commence *implementation* reporting after three year *development* permit. *Implementation* reporting may begin earlier if *implementation* begins during *development* period.

Part IX. WATERSHED IMPROVEMENT STRATEGY REQUIREMENTS

The covered entities in the watershed improvement strategy areas must develop or modify their SWMP to address the additional watershed specific requirements to achieve the pollutant load reduction by the deadlines specified in Tables IX.A through D. The requirements contained in this Part are in addition to the applicable requirements in Part VII or VIII, depending on the type of MS4. The Pollutant Load Reductions are the reductions necessary from the discharge loads associated with MS4s that, when combined with reductions in the discharge loads from non-MS4s to the waterbody, will meet water quality standards. The calculated reductions are based on TMDL models and may be recalculated according to 40CFR Part 130.

The MS4 portion of the pollutant load reduction shall be achieved by implementation of BMPs required of all MS4s, reductions from implementation of additional BMPS for watershed improvement strategy areas including any retrofits required by this permit. These reductions are intended to be targeted and credited using models, loading factors and load reductions predicted based on the best scientific information available. In accordance with NYCRR Part 750-1.14, all covered entities that own or operate MS4s in the watershed improvement strategy areas shall submit to the Department progress reports, described in Part V.D, identifying the activities that have been performed during the period of March 10 through September 9 of each year, and demonstrating that progress is being made towards completion of the reduction requirements, as required by this Part.

The Pollutant Load Reduction Deadlines are deadlines by which the MS4 portion of the pollutant load reduction must be met. Watershed Improvement Strategy Deadlines are the deadlines by which the watershed improvement strategy requirements for addressing the POC are to be completed and implemented. Retrofit Plan Submission Deadlines are the deadlines by which the retrofit plan component of the watershed improvement strategies are submitted to the *Department* for review and approval.

Ultimately, the effectiveness of the load reductions in meeting water quality standards will be verified by ambient monitoring of the affected waterbody. Where ambient monitoring demonstrates consistent compliance with water quality standards, the covered entity may request that the *Department* suspend the additional BMP requirements to install stormwater retrofits.

(Part IX.)

A. New York City East of Hudson Watershed MS4s - (Mapped in Appendix 3)

Table IX.A - Pollutant Load Reduction and Timetable for New York City East of Hudson
Phosphorus Watershed Improvement Strategy Area

Watershed	Watershed	Retrofit Plan	Pollutant Load	Pollutant Load
	Improvement	Submission	Reduction	Reduction
	Strategy	Deadline	(Load	Deadline
	Deadline		Allocation)	
New York City	05/01/2011	03/09/ 2009	In accordance	03/09/2019
East of Hudson		(single) and	with the TMDL	(single)
Watershed		12/ 31/2009	Implementation	12/31/2019 (RSE)
		(RSE)	Plan	

By the deadlines specified in Table IX.A, covered entities that own or operate MS4s within the listed watershed shall develop and implement the following pollutant specific BMPs. Covered entities that own or operate MS4s in these watersheds shall also submit to the Department, progress reports as specified in Part V.D.

- **1. Public Education and Outreach on Stormwater Impacts** applicable to *traditional land use control*, *traditional non-land use control* and *non-traditional MS4s*.
 - a. Plan and conduct an ongoing public education and outreach program designed to describe the impacts of phosphorus (the *POC*) on waterbodies. The program must identify potential sources of phosphorus in *stormwater* runoff and describe steps that contributors can take to reduce the concentration of this *POC* in *stormwater* runoff. The program must also describe steps that contributors of non-*stormwater* discharges (Part I.A.2) can take to reduce phosphorus.
 - b. Develop, or acquire if currently available, specific educational material dealing with sources of phosphorus in *stormwater* and pollutant reduction practices. At a minimum, the educational material should address the following topics:
 - i. understanding the phosphorus issue;
 - ii. septic systems as a source of phosphorus;
 - iii. phosphorus concerns with fertilizer use;
 - iv. phosphorus concerns with grass clippings and leaves entering streets and storm sewers;
 - v. construction sites as a source of phosphorus; and

vi. phosphorus concerns with detergent use.

2. Public Involvement/ Participation

No additional requirements proposed for this permit term.

3. Illicit Discharge Detection and Elimination

a. Mapping - applicable to traditional land use control, traditional non-land use control and non-traditional MS4s.

Develop and maintain a map showing the entire *small MS4* conveyance system. The *covered entity* shall complete the mapping of approximately 20% of the system every year, with the entire system being mapped by January 8, 2013.

At a minimum, the map and/or supportive documentation for the conveyance system should include the following information:

- i. type of conveyance system closed pipe or open drainage;
- ii. for closed pipe systems pipe material, shape, and size;
- iii. for open drainage systems channel/ditch lining material, shape, and dimensions; location and dimensions of any culvert crossings;
- iv. drop inlet, catch basin, and manhole locations; and
- v. number and size of connections (inlets/outlets) to catch basins and manholes, direction of flow.

All information shall be prepared in digital format suitable for use in GIS software and in accordance with the *Department's* guidance on Illicit Discharge Detection and Elimination. The scale shall be 1:24,000 or better.

- b. On-site wastewater systems applicable to *traditional land use control* and *traditional non-land use control MS4s*.
- Develop, implement and enforce a program that ensures that on-site sanitary systems
 designed for less than 1000 gallons per day (septic systems, cesspools, including any
 installed absorption fields) are inspected at a minimum frequency of once every five
 years and, where necessary, maintained or rehabilitated. Regular field
 investigations/inspections should be done in accordance with the most current

version of the EPA publication entitled <u>Illicit Discharge Detection and Elimination: A Guidance Manual for Program Development and Technical Assessment</u>, to detect the presence of ongoing and/or intermittent on-site sanitary discharges to the storm sewer system. An advanced system inspection requiring completion by a certified professional is not required by this permit, but may be used where site specific conditions warrant. Program development shall include the establishment of the necessary legal authority to implement the program.

4. Construction Site Stormwater Runoff Control- applicable to *traditional land use control MS4s*.

- a. Develop, implement and enforce a program to reduce pollutants in stormwater runoff to the small MS4 from construction activities that result in a land disturbance of greater than or equal to five thousand (5000) square feet. At a minimum, the program must provide equivalent protection to the NYS DEC SPDES General Permit for Stormwater Discharges from Construction Activity and must include the development and implementation of:
 - i. by December 31, 2009, an ordinance or other regulatory mechanism that requires erosion and sediment controls designed in accordance with the most current version of the technical standard New York State Standards and Specifications for Erosion and Sediment Control for all construction activities that disturb between five thousand (5000) square feet and one acre of land. For construction activities that disturb between five thousand (5000) square feet and one (1) acre of land, one of the standard erosion and sediment control plans included in Appendix E (Erosion & Sediment Control Plan For Small Homesite Construction) of the New York Standards and Specifications for Erosion and Sediment Control may be used as the Stormwater Pollution Prevention Plan (SWPPP);
 - ii. policy and procedures for the *covered entity* to perform, or cause to be performed, compliance inspections at all sites with a disturbance of one (1) or more acres. By December 31, 2009, the *covered entity* shall have started performing, or cause to be performed, compliance inspections at all sites with a disturbance between five thousand (5000) square feet and one (1) acre of land;

5. Post-Construction Stormwater Management

a. Construction stormwater program - applicable to *traditional land use control*, *traditional non-land use control* and *non-traditional MS4s*.

(Part IX.A.5.a.)

Develop, *implement* and enforce a program to address post-construction *stormwater* runoff from new development and redevelopment projects that disturb greater than or equal to one (1) acre. This includes projects of less than one acre that are part of a larger common plan of development or sale. At a minimum, the program must provide equivalent protection to the NYS DEC SPDES General Permit for Stormwater Discharges from Construction Activity and must include the *development* and *implementation* of:

- i. a law or other mechanism that requires post-construction stormwater management controls designed in accordance with the most current version of the technical standards the New York State Stormwater Management Design Manual including the Enhanced Phosphorus Removal Design Standards. An MS4 must ensure that their ordinance or other mechanism requires post-construction stormwater management controls to be designed in accordance with the final version of the Enhanced Phosphorus Removal Design Standards by September 30, 2008.
- b. Retrofit program applicable to *traditional land use control*, *traditional non-land use control* and *non-traditional MS4s*.

Develop and commence implementation of a Retrofit Program that addresses runoff from sites to correct or reduce existing erosion and/or pollutant loading problems, with a particular emphasis placed on the pollutant phosphorus. At a minimum, the MS4 shall:

- establish procedures to identify sites with erosion and/or pollutant loading problems;
- ii. establish policy and procedures for project selection. Project selection should be based on the phosphorus reduction potential of the specific retrofit being constructed/installed; the ability to use standard, proven technologies; and the economic feasibility of constructing/installing the retrofit. As part of the project selection process, the covered entity should participate in locally based watershed planning efforts which involve the Department, other covered entities, stakeholders and other interested parties;
- iii. establish policy and procedures for project permitting, design, funding, construction and maintenance.

(Part IX.A.5.b.)

- iv. for covered entities that develop their own retrofit program, by March 9, 2009 develop and submit approvable plans with schedules for completing retrofit projects, including identification of funding sources. Upon DEC approval of those schedules, the plans and schedules shall become enforceable requirements of this permit.
- v. pursuant to Part IV. B (Cooperation Between Covered entities Encouraged), retrofit projects can be completed in cooperation with other covered entities in the East of Hudson Watershed through the formation of a cooperative entity with other MS4s. Participating MS4s shall work with the Department and other members of the cooperative entity in implementing the requirements of i, ii and iii above. In addition, each covered entity that becomes a member of the cooperative entity shall work closely with the Department and other members of the cooperative entity to, by December 31, 2009, develop and submit approvable plans and schedules for completing retrofit projects, including identification of funding sources. Upon DEC approval of those plans and schedules, the plans and schedules shall become enforceable requirements of this permit.
- **6. Pollution Prevention/Good Housekeeping For Municipal Operations** applicable to *traditional land use control, traditional non-land use control* and *non-traditional MS4s*.
 - a. By December 31, 2009, develop and implement a Stormwater Conveyance System inspection and maintenance program. At a minimum, the program shall include the following:
 - i. policy and procedures for the inspection and maintenance of catch basin and manhole sumps. Catch basin and manhole sumps should be inspected in the early spring and late fall for sediment and debris build-up. If sediment and debris fills greater than 50% of the sump volume, the sump should be cleaned. All sediment and debris removed from the catch basins and manholes shall be properly disposed of;
 - ii. policy and procedures for the inspection, maintenance and repair of conveyance system *outfalls*. Beginning June 30, 2008, the MS4 must inspect 20% of their *outfalls* each year and make repairs as necessary. All outfall protection and/or bank stability problems identified during the inspection shall be corrected in accordance with the New York Standards and Specifications for Erosion and Sediment Control;

(Part IX.A.6.a.)

- iii. policy and procedures for the inspection, maintenance and repair of a *covered* entity's stormwater management practices. The inspection and maintenance schedule for all stormwater management practices shall assure continued operation of stormwater management practices; and
- iv. develop a Corrective Action Plan for each Stormwater Conveyance System component that has been identified as needing repair. A file of all corrective actions implemented and *illicit discharges* detected and repaired should be maintained for a period of not less than five years.
- b. By December 31, 2010, develop and implement a turf management practices and procedures policy. The policy shall address the following:
 - procedures for proper fertilizer application on municipally-owned lands. The application of any phosphorus-containing fertilizer (as labeled) shall only be allowed following a proper soil test and analysis documenting that soil phosphorus concentrations are inadequate;
 - ii. procedures for the proper disposal of grass clippings from municipally-owned lawns where grass clipping collection equipment is used. Grass clippings shall be disposed of in a compost pile or a proper containment device so that they cannot enter the *small MS4* or surface waters;
 - iii. procedures for the proper disposal of leaves from municipally-owned lands where leaves are collected. Leaves shall be disposed of in a compost pile or a proper containment device so that they cannot enter *small MS4s* or surface waters;
 - iv. for municipalities with lawn waste collection programs, the development of a curbside lawn waste management policy which ensures that lawn waste does not decay and release phosphorus to the storm sewer system; and
 - v. the planting of wildflowers and other native plant material to lessen the frequency of mowing and the use of chemicals to control vegetation.

(Part IX.)

B. Other Phosphorus Watershed MS4s (Mapped in Appendices 4, 5, and 10)

Table IX.B - Pollutant Load Reduction and Timetable for Other Phosphorus Watershed Improvement Strategy Areas

Watershed	Watershed	Retrofit Plan	Pollutant Load	Pollutant
	Improvement	Submission	Reduction	Load
	Strategy	Deadline	(Waste Load	Reduction
	Deadline		Allocation %*)	Deadline
Greenwood Lake	05/01/2011	03/09/2011	43* (load allocation)	03/09/2011
Onondaga Lake	TMDL approval + 3	TMDL approval	TBD	TMDL approval
	years	+ 3 years		+ 13 years
Oscawana Lake	05/01/2013	Not Applicable	18	2020

By the deadlines specified in Table IX.B, covered entities that own or operate MS4s within the listed watersheds shall develop and implement the following pollutant specific BMPs for MS4 sewersheds discharging to the listed waterbody. Covered entities that own or operate MS4s in these watersheds shall also submit to the Department, progress reports as specified in Part V.D.

- **1. Public Education and Outreach on Stormwater Impacts** applicable to *traditional land use* control, *traditional non-land use control* and *non-traditional MS4s*.
 - a. Plan and conduct an ongoing public education and outreach program designed to describe the impacts of phosphorus (the POC) on waterbodies. The program must identify potential sources of Phosphorus in stormwater runoff and describe steps that contributors can take to reduce Phosphorus in stormwater runoff.
 - b. develop, or acquire if currently available, specific educational material dealing with sources of Phosphorus in stormwater and pollutant reduction practices. At a minimum, the educational material should address the following topics:
 - i. understanding the phosphorus issue;
 - ii. septic systems as a source of phosphorus; and
 - iii. phosphorus concerns with fertilizer use.

2. Public Involvement/ Participation

No additional requirements proposed for at this time.

- **3. Illicit Discharge Detection and Elimination** applicable to *traditional land use control* and *traditional non-land use control* MS4s, except within the Onondaga Lake Watershed.
 - a. Develop, implement and enforce a program that ensures that on-site sanitary systems designed for less than 1000 gallons per day (septic systems, cesspools, including any installed absorption fields) are inspected at a minimum frequency of once every five

years and, where necessary, maintained or rehabilitated. Conduct of regular field investigations/inspections should be done in accordance with the most current version of the EPA publication entitled <u>Illicit Discharge Detection and Elimination: A Guidance Manual for Program Development and Technical Assessment</u>, to detect the presence of ongoing and/or intermittent on-site sanitary discharges to the storm sewer system. An advanced system inspection requiring completion by a certified professional is not required by this permit, but may be used where site specific conditions warrant. Program development shall include the establishment of the necessary legal authority to implement the program.

4. Construction Site Stormwater Runoff Control

No additional requirements at this time.

- **5. Post-Construction Stormwater Management**, applicable to *traditional land use*, *traditional non-land use control* and *non-traditional MS4s*.
 - a. The *covered entity* must require the use of the "Enhanced Phosphorus Removal Design Standards" in accordance with NYS Stormwater Design Manual;
 - b. *Develop* and commence implementation of a Retrofit Program that addresses runoff from sites to correct or reduce existing erosion and/or pollutant loading problems, with a particular emphasis placed on the pollutant Phosphorus. At a minimum, the MS4 shall:
 - establish procedures to identify sites with erosion and/or pollutant loading problems;
 - ii. establish policy and procedures for project selection. Project selection should be based on the Phosphorus reduction potential of the specific retrofit being constructed/installed; the ability to use standard, proven technologies; and the economic feasibility of constructing/installing the retrofit. As part of the project selection process, the covered entity should participate in locally based watershed planning efforts which involve the Department, other covered entities, stakeholders and other interested parties;
 - iii. establish policy and procedures for project permitting, design, funding, construction and maintenance
 - iv. by the date specified for each watershed in the appropriate Watershed Improvement Strategy Requirement Table develop and submit approvable plans and schedules for completing retrofit projects, including identification of funding

sources. Upon DEC approval of those plans and schedules, the plans and schedules shall become enforceable requirements of this permit.

- **6. Pollution Prevention/Good Housekeeping For Municipal Operations** applicable to *traditional land use control, traditional non-land use control* and *non-traditional MS4s*.
 - a. Develop a turf management practices and procedures policy. The policy should address the following:
 - procedures for proper fertilizer application on municipally-owned lands. The application of any phosphorus-containing fertilizer (as labeled) shall only be allowed following a proper soil test and analysis documenting that soil phosphorus concentrations are inadequate; and
 - ii. the planting of native plant material to lessen the frequency of mowing and the use of chemicals to control vegetation.

(Part IX.)

C. Pathogen Impaired Watershed MS4s (Mapped in Appendix 6, 7 and 9)

Table IX.C - Pollutant Load Reduction and Timetable for Pathogen Impaired Watershed Improvement Strategy Areas

Watershed	Watershed	Retrofit Plan	Pollutant Load	Pollutant
	Improvement	Submission	Reduction	Load
	Strategy	Deadline	(Waste Load	Reduction
	Deadline		Allocation %)	Deadline
Budds Pond*	05/01/2013	09/30/2012	61	09/30/2022
Stirling Creek*	05/01/2013	09/30/2012	28	09/30/2022
Town & Jockey Creeks*	05/01/2013	09/30/2012	76	09/30/2022
Goose Creek*	05/01/2013	09/30/2012	70	09/30/2022
Hashamomuck Pond, Zone HP- 1*	05/01/2013	09/30/2012	77	09/30/2022
Hashamomuck Pond , Zone HP- 2*	05/01/2013	09/30/2012	43	09/30/2022
Richmond Creek*	05/01/2013	09/30/2012	71	09/30/2022
Deep Hole Creek*	05/01/2013	09/30/2012	29	09/30/2022
James Creek*	05/01/2013	09/30/2012	51	09/30/2022
Flanders Bay	05/01/2012	03/09/2012	98	03/09/2021
Reeves Bay	05/01/2012	03/09/2012	97	03/09/2021
Sebonac Creek	05/01/2012	03/09/2012	58	03/09/2021
North Sea Harbor, Zone NSH-1	05/01/2012	03/09/2012	97	03/09/2021
North Sea Harbor, Zone NSH-2	05/01/2012	03/09/2012	62	03/09/2021
North Sea Harbor, Zone NSH-3	05/01/2012	03/09/2012	99	03/09/2021
North Sea Harbor, Zone NSH-5	05/01/2012	03/09/2012	74	03/09/2021
Wooley Pond	05/01/2012	03/09/2012	97	03/09/2021
Noyac Creek, Zone NC-1	05/01/2012	03/09/2012	64	03/09/2021
Sag Harbor, Zone SH-2*	05/01/2013	09/30/2012	50	09/30/2022
Northwest Creek*	05/01/2013	09/30/2012	76	09/30/2022
Acabonac Harbor, Zone AH-2*	05/01/2013	09/30/2012	42	09/30/2022
Acabonac Harbor, Zone AH-3*	05/01/2013	09/30/2012	85	09/30/2022
Acabonac Harbor, Zone AH-4*	05/01/2013	09/30/2012	81	09/30/2022
Acabonac Harbor, Zone AH-5*	05/01/2013	09/30/2012	87	09/30/2022
Montauk Lake, Zone LM-1*	05/01/2013	09/30/2012	52	09/30/2022
Montauk Lake, Zone LM-2*	05/01/2013	09/30/2012	52	09/30/2022
Montauk Lake, Zone LM-3*	05/01/2013	09/30/2012	48	09/30/2022
Little Sebonac Creek	05/01/2012	03/09/2012	70	03/09/2021
Oyster Bay (Harbor 2)	05/01/2012	03/09/2012	20	03/09/2021
Oyster Bay (Harbor 3)	05/01/2012	03/09/2012	90	03/09/2021

^{*}Additionally Designated Area

Watershed	Watershed	First Retrofit	Pollutant	Pollutant
Watershea	Improvement	Plan Submission	Reduction	Load
	Strategy	Deadline	(Waste Load	Reduction
	Deadline		Allocation %)	Deadline
Hempstead Harbor, north,	05/01/2013	09/30/2012	95	09/30/2022
and tidal tributaries	, ,			
Cold Spring Harbor, and	05/01/2013	09/30/2012	95	09/30/2022
tidal tributaries, Inner	, ,			, ,
Cold Spring Harbor, Eel	05/01/2013	09/30/2012	90	09/30/2022
Creek				
Huntington Harbor	05/01/2013	09/30/2012	89	09/30/2022
Centerport Harbor	05/01/2013	09/30/2012	91	09/30/2022
·				
Northport Harbor	05/01/2013	09/30/2012	92	09/30/2022
·	, ,			, ,
Stony Brook Harbor and	05/01/2013	09/30/2012	99	09/30/2022
West Meadow Creek				
Stony Brook Creek	05/01/2013	09/30/2012	99	09/30/2022
,	, ,			
Stony Brook Yacht Club	05/01/2013	09/30/2012	48	09/30/2022
,				
Port Jefferson Harbor,	05/01/2013	09/30/2012	94	09/30/2022
North and tribs		55, 55, 55		33, 33, 332
Conscience Bay and tidal	05/01/2013	09/30/2012	99	09/30/2022
tribs	, ,			
Setaukut Harbor, Little	05/01/2013	09/30/2012	84	09/30/2022
Bay	, ,			, ,
Setauket Harbor, East	05/01/2013	09/30/2012	79	09/30/2022
Setauket				
Setauket Harbor, Poquot	05/01/2013	09/30/2012	100	09/30/2022
Mt. Sinai Harbor, Crystal	05/01/2013	09/30/2012	88	09/30/2022
Brook				
Mt. Sinai Harbor, Inner	05/01/2013	09/30/2012	96	09/30/2022
Harbor				
Mt. Sinai Harbor, Pipe	05/01/2013	09/30/2012	93	09/30/2022
Stave Hollow				
Mattituck Inlet/Creek,	05/01/2013	09/30/2012	64	09/30/2022
Low, and tidal tributaries				
Goldsmith Inlet	05/01/2013	09/30/2012	91	09/30/2022
West Harbor - Darby Cove	05/01/2013	09/30/2012	41	09/30/2022
Georgica Pond, Upper	05/01/2013	09/30/2012	93	09/30/2022

Georgica Pond, Lower	05/01/2013	09/30/2012	93	09/30/2022
Georgica Pond Cove	05/01/2013	09/30/2012	92	09/30/2022
Sagaponack Pond	05/01/2013	09/30/2012	88	09/30/2022
Mecox Bay and tributaries	05/01/2013	09/30/2012	89	09/30/2022
Heady Creek and tributaries	05/01/2013	09/30/2012	88	09/30/2022
Taylor Creek and tributaries	05/01/2013	09/30/2012	52	09/30/2022
Penny Pond	05/01/2013	09/30/2012	31	09/30/2022
Weesuck Creek and tidal tributaries	05/01/2013	09/30/2012	37	09/30/2022
Penniman Creek and tidal tributaries	05/01/2013	09/30/2012	32	09/30/2022
Ogden Pond	05/01/2013	09/30/2012	28	09/30/2022
Quantuck Bay-Quantuck Creek	05/01/2013	09/30/2012	91	09/30/2022
Quantuck Canal/Moneybogue Bay	05/01/2013	09/30/2012	62	09/30/2022
Seatuck Cove	05/01/2013	09/30/2012	94	09/30/2022
Harts Cove	05/01/2013	09/30/2012	12	09/30/2022
Narrow Bay	05/01/2013	09/30/2012	16	09/30/2022
Bellport Bay, Beaver Dam Creek	05/01/2013	09/30/2012	94	09/30/2022
Bellport Bay, West Cove	05/01/2013	09/30/2012	94	09/30/2022
Patchogue Bay, Swan River	05/01/2013	09/30/2012	90	09/30/2022
Patchogue Bay, Mud Creek	05/01/2013	09/30/2012	71	09/30/2022

By the deadlines specified in Table IX.C, covered entities that own or operate MS4s within the listed watersheds shall develop and implement the following pollutant specific BMPs in MS4 sewersheds discharging to the listed waters. Covered entities who own or operate MS4s within these watersheds shall also submit to the Department, progress reports as specified in Part V.D.

(Part IX.C)

- **1. Public Education and Outreach on Stormwater Impacts** applicable to *traditional land use control*, *traditional non-land use control* and *non-traditional MS4s*
 - a. Plan and conduct an ongoing public education and outreach program designed to describe the impacts of Pathogens (the *POC*) on waterbodies. The program must identify potential sources of Pathogens in *stormwater* runoff and describe steps that contributors can take to reduce the Pathogens in *stormwater* runoff. The program must also describe steps that contributors of non-*stormwater discharges* can take to reduce Pathogens.
 - b. *Develop*, or acquire if currently available, specific educational material dealing with sources of Pathogens in *stormwater* and pollutant reduction practices. At a minimum, the educational material should address the following topics:
 - i. where, why, and how Pathogens pose threats to the environment and to the community;
 - ii. septic systems, geese and pets as a source of pathogens;
 - iii. dissemination of educational materials / surveys to households/businesses in proximity to Pathogen *TMDL* waterbodies; and
 - iv. education for livestock / horse boarders regarding manure BMPs.

2. Public Involvement / Participation

No additional requirements proposed at this time.

- **3.** Illicit Discharge Detection and Elimination, SWMP Development / Implementation-Mapping applicable to *traditional land use* control and *traditional non-land use control MS4s*.
 - a. Develop, implement, and enforce a program to detect and eliminate discharges to the municipal separate storm sewer system from on-site sanitary systems in areas where factors such as shallow groundwater, low infiltrative soils, historical on-site sanitary system failures, or proximity to pathogen-impaired waterbodies, indicate a reasonable likelihood of system discharge.

In such areas, ensure that on-site sanitary systems designed for less than 1000 gallons per day (septic systems, cesspools, including any installed absorption fields) are inspected at a minimum frequency of once every five years and, where necessary, maintained or rehabilitated. Conduct regular field investigations/inspections in accordance with the most current version of the EPA publication entitled Illicit Discharge

(Part IX.C.3.a)

<u>Assessment</u>, to detect the presence of ongoing and/or intermittent on-site sanitary discharges to the storm sewer system. An advanced system inspection requiring completion by a certified professional is not required by this permit, but may be used where site specific conditions warrant.

On-site sanitary system IDDE program development shall include the establishment of the necessary legal authority (such as new or revised local laws) for implementation and enforcement.

- b. Develop and maintain a map showing the entire *small MS4* conveyance system. The *covered entity* shall complete the mapping of approximately 20% of the system every year, with the entire system being mapped by May 1, 2015. At a minimum, the map and/or supportive documentation for the conveyance system shall include the following information:
 - i. type of conveyance system closed pipe or open drainage;
 - ii. for closed pipe systems pipe material, shape, and size;
 - iii. for open drainage systems channel/ditch lining material, shape, and dimensions; location and dimensions of any culvert crossings;
 - iv. drop inlet, catch basin, and manhole locations; and
 - v. number and size of connections (inlets/outlets) to catch basins and manholes, direction of flow.

All information shall be prepared in digital format suitable for use in GIS software and in accordance with the *Department's* guidance on Illicit Discharge Detection and Elimination. The scale shall be 1:24000 or better.

4. Construction Site Stormwater Runoff Control

No additional requirements at this time.

5. Post-Construction Stormwater Management- applicable to *traditional land use control, traditional non-land use control* and *non-traditional MS4s*.

Develop and commence implementation of a Retrofit Program that addresses runoff from sites to correct or reduce pollutant loading problems, with a particular emphasis placed on the pollutant Pathogens. At a minimum, the MS4 shall:

a. establish procedures to identify sites with erosion and/or pollutant loading problems;

(Part IX.C.5.)

- b. establish policy and procedures for project selection. Project selection should be based on the Pathogen reduction potential of the specific retrofit being constructed/installed; the ability to use standard, proven technologies; and the economic feasibility of constructing/installing the retrofit. As part of the project selection process, the *covered entity* should participate in locally based watershed planning efforts which involve the *Department*, other *covered entities*, stakeholders and other interested parties;
- c. establish policy and procedures for project permitting, design, funding, construction and maintenance
- d. by March 9, 2011, develop and submit approvable plans and schedules for completing retrofit projects. Upon DEC approval of those plans and schedules and identification of funding sources, the plans and schedules shall become enforceable requirements of this permit.
- **6. Pollution Prevention/Good Housekeeping For Municipal Operations**, applicable to *traditional land use control* and traditional non-land use control MS4s.
 - a. *Develop*, enact and enforce a local law prohibiting pet waste on municipal properties and prohibiting goose feeding.
 - b. *Develop* and *implement* a pet waste bag program for collection and proper disposal of pet waste.
 - c. Develop a program to manage goose populations.

(Part IX.)

D. Nitrogen Watershed MS4s (Mapped in Appendix 8)

Table IX.D - Pollutant Load Reduction and Timetable for Nitrogen Watershed Improvement Strategy Area

Watershed	Watershed Improvement Strategy Deadline	Retrofit Plan Submission Deadline	Pollutant Reduction (Load Allocation %)	Pollutant Load Reduction Deadline
Lower Peconic River & Tidal Tributaries Western Flanders Bay & Lower Sawmill Creek	05/01/2011	03/09/2011	15	03/09/2021
Meetinghouse Creek	-			
Terrys Creek & Tributaries				

By the deadlines specified in Table IX.D, covered entities that own or operate MS4s within the listed watersheds shall develop and implement the following pollutant specific BMPs for MS4 sewersheds discharging to the listed waterbodies. Covered entities that own or operate MS4s within these watersheds shall also submit to the Department, progress reports as specified in Part V.D.

- **1. Public Education and Outreach on Stormwater Impacts** applicable to *traditional land use control*, *traditional non-land use control* and *non-traditional MS4s*.
 - a. Plan and conduct an ongoing public education and outreach program designed to describe the impacts of Nitrogen (the POC) on waterbodies. The program must identify potential sources of Nitrogen in stormwater runoff and describe steps that contributors can take to reduce the Nitrogen in stormwater runoff.
 - b. develop, or acquire if currently available, specific educational material dealing with sources of Nitrogen in stormwater and pollutant reduction practices. At a minimum, the educational material should address the following topics:
 - i. understanding the Nitrogen issue;
 - ii. septic systems as a source of Nitrogen; and

(Part IX.D.1.b)

iii. Nitrogen concerns with fertilizer use.

2. Public Involvement/ Participation

No additional requirements proposed for at this time.

- **3. Illicit Discharge Detection and Elimination** applicable to *traditional land use control* and *traditional non-land use control MS4s*
 - a. Develop and maintain a map showing the entire small MS4 conveyance system. The covered entity shall complete the mapping of approximately 20% of the system every year, with the entire system being mapped by May 1, 2015. At a minimum, the map and/or supportive documentation for the conveyance system shall include the following information:
 - i. type of conveyance system closed pipe or open drainage;
 - ii. for closed pipe systems pipe material, shape, and size;
 - iii. for open drainage systems channel/ditch lining material, shape, and dimensions; location and dimensions of any culvert crossings;
 - iv. drop inlet, catch basin, and manhole locations; and
 - v. number and size of connections (inlets/outlets) to catch basins and manholes, direction of flow.

All information shall be prepared in digital format suitable for use in GIS software and in accordance with the *Department's* guidance on Illicit Discharge Detection and Elimination. The scale shall be 1:24000 or better.

4. Construction Site Stormwater Runoff Control

No additional requirements at this time.

5. Post-Construction Stormwater Management - applicable to *traditional land use control, traditional non-land use control* and *non-traditional MS4s*.

Develop and commence implementation of a Retrofit Program that addresses runoff from sites to correct or reduce existing erosion and/or pollutant loading problems, with a particular emphasis placed on the pollutant Nitrogen. At a minimum, the MS4 shall:

a. establish procedures to identify sites with erosion and/or pollutant loading problems;

(Part IX.D.5)

- b. establish policy and procedures for project selection. Project selection should be based on the Nitrogen reduction potential of the specific retrofit being constructed/installed; the ability to use standard, proven technologies; and the economic feasibility of constructing/installing the retrofit. As part of the project selection process, the *covered entity* should participate in locally based watershed planning efforts which involve the *Department*, other *covered entities*, stakeholders and other interested parties;
- c. establish policy and procedures for project permitting, design, funding, construction and maintenance; and
- d. by March 9, 2011, develop and submit approvable plans and schedules for completing retrofit projects, including identification of funding sources. Upon DEC approval of those plans and schedules, the plans and schedules shall become enforceable requirements of this permit.
- **6. Pollution Prevention/Good Housekeeping For Municipal Operations** applicable to traditional land use control, traditional non-land use control and non-traditional MS4s.
 - a. Develop a turf management practices and procedures policy. The policy should address the following:
 - i. procedures for proper fertilizer application on municipally-owned lands. The application of any Nitrogen-containing fertilizer shall only be allowed under the supervision of a Certified Crop Advisor or Certified Landscape Architect; and
 - ii. the planting of native plant material to lessen the frequency of mowing and reduce the use of chemicals to control vegetation.

Part X. ACRONYMS AND DEFINITIONS

A. Acronym List

BMP - Best Management Practice

CFR - Code of Federal Regulations

CWA - Clean Water Act

ECL - Environmental Conservation Law

MCC - Municipal Compliance Certification

MCM - Minimum Control Measure

MEP - Maximum Extent Practicable

MS4 - Municipal Separate Storm Sewer System

NPDES - National Pollutant Discharge Elimination System

POC - Pollutant of Concern

SPDES - State Pollutant Discharge Elimination System

SWMP - Stormwater Management Program

SWMP Plan - Stormwater Management Program Plan

SWPPP - Stormwater Pollution Prevention Plan

TMDL - Total Maximum Daily Load

UA - Urbanized Area

B. Definitions

Activities - See best management practice

Additionally Designated Areas - EPA required the Department to develop a set of criteria for designating additional MS4 areas as subject to these regulations. The following criteria have been adopted to designate additional MS4s in New York State:

Criteria 1: MS4s discharging to waters for which and EPA-approved TMDL required reduction of a pollutant associated with stormwater beyond what can be achieved with existing programs (and the area is not already covered under automatic designation as UA).

Criteria 2: MS4s contiguous to automatically designated urbanized areas (town lines) that discharge to sensitive waters classified as AA Special (fresh surface waters), AA (fresh surface waters) with filtration avoidance determination or SA (saline surface waters).

Criterion 3: Automatically designated MS4 areas are extended to Town, Village or City boundaries, but only for Town, Village or City implementation of Minimum Control Measures (4) Construction Site Stormwater Runoff Control and (5) Post Construction Stormwater Management in Development and Redevelopment. This additional designation may be waived, by written request to the Department, where the automatically designated area is a small portion of the total area of the Town, Village or City (less than 15 %) and where there is

little or no construction activity in the area outside of the automatically designated area (less than 5 disturbed acres per year).

Best Management Practice - means schedules activities, prohibitions of practices, maintenance procedures, and other management practices to prevent or reduce the pollution of waters of the state. BMPs also include treatment requirements (if determined necessary by the covered entity), operating procedures, and practices to control runoff, spillage and leaks, sludge or waste disposal, or drainage from areas that could contribute pollutants to stormwater discharges. BMP is referred to in EPA's fact sheets and other materials. BMPs are also referred to as "activities" or "management practices" throughout this *SPDES general permit*.

Better Site Design (BSD) - Better Site Design incorporates non-structural and natural approaches to new and redevelopment projects to reduce impacts on watersheds by conserving natural areas, reducing impervious cover and better integrating stormwater treatment. Better site design is a form of Green Infrastructure and is similar to Low Impact Development (LID). See also Green Infrastructure and Low Impact Development.

Construction Activity(ies) - means any clearing, grading, excavation, demolition or stockpiling activities that result in soil disturbance. Clearing activities can include but are not limited to logging equipment operation, the cutting and skidding of trees, stump removal and/or brush root removal Construction activity does not include routine maintenance that is performed to maintain the original line and grade, hydraulic capacity, or original purpose of a facility.

Covered entity - means the holder of this *SPDES general permit* or an entity required to gain coverage under this *SPDES general permit*. The owner / operator of the small MS4.

Department - means the New York State Department of Environmental Conservation as well as meaning the Department 's designated agent.

Development - period after initial authorization under this *SPDES general permit* when the covered entity creates, designs or develops activities, BMPs, tasks or other measures to include in their SWMP

Discharge(s) - any addition of any pollutant to waters of the State through an outlet or point source.

Discharge Authorized by a SPDES Permit - means discharges of wastewater or stormwater from sources listed in the permit, that do not violate ECL Section 17-0501, that are through outfalls listed in the permit, and that are:

1. discharges within permit limitations of pollutants limited in the SPDES permit;

- 2. discharges within permit limitations of pollutants limited by an indicator limit in the SPDES permit;
- discharges of pollutants subject to action level requirements in the SPDES permit;
- 4. discharges of pollutants not explicitly listed in the SPDES permit, but reported in the SPDES permit application record as detected in the discharge or as something the covered entity knows or has reason to believe to be present in the discharge, provided the special conditions section of the applicable SPDES permit does not otherwise forbid such a discharge and provided that such discharge does not exceed, by an amount in excess of normal effluent variability, the level of discharge that may reasonably be expected for that pollutant from information provided in the SPDES permit application record;
- 5. discharges of pollutants not required to be reported on the appropriate and current New York State SPDES permit application; provided the special conditions section of the permit does not otherwise forbid such a discharge. The Department may, in accordance with law and regulation, modify the permit to include limits for any pollutant even if that pollutant is not required to be reported on the SPDES permit application; or
- 6. discharges from fire fighting activities; fire hydrant flushings; testing of fire fighting equipment, provided that such equipment is for water only fire suppression; potable water sources including waterline flushings; irrigation drainage; lawn watering; uncontaminated infiltration and inflow; leakage from raw water conveyance systems; routine external building washdown and vehicle washing which does not use detergents or other compounds; pavement washwaters where spills or leaks of toxic or hazardous materials, other than minor and routine releases from motor vehicles, have not occurred (unless such material has been removed) and where detergents are not used; air conditioning and steam condensate; springs; uncontaminated groundwater; and foundation or footing drains where flows are not contaminated with process materials such as solvents provided that the covered entity has implemented an effective plan for minimizing the discharge of pollutants from all of the sources listed in this subparagraph.

Environmental Conservation Law - means chapter 43-B of the Consolidated Laws of the State of New York, entitled the Environmental Conservation Law.

Green Infrastructure - Green infrastructure approaches essentially infiltrate, evapotranspirate or reuse stormwater, with significant utilization of soils and vegetation rather than traditional hardscape collection, conveyance and storage structures. Common green infrastructure approaches include green roofs, trees and tree boxes, rain gardens, vegetated swales, pocket wetlands, infiltration planters, vegetated median strips, reforestation, and protection and enhancement of riparian buffers and floodplains. See also Low Impact Development and Better Site Design.

Groundwater - means waters in the saturated zone. The saturated zone is a subsurface zone in which all the interstices are filled with water under pressure greater than that of the

atmosphere. Although the zone may contain gas-filled interstices or interstices filled with fluids other than water, it is still considered saturated.

Illicit Discharges - discharges not entirely composed of stormwater into the small MS4, except those identified in Part I.A.2. Examples of illicit discharges are non-permitted sanitary sewage, garage drain effluent, and waste motor oil. However, an illicit discharge could be any other non-permitted discharge which the covered entity or Department has determined to be a substantial contributor of pollutants to the small MS4.

Impaired Water - a water is impaired if it does not meet its designated use(s). For purposes of this permit 'impaired' refers to impaired waters for which TMDLs have been established, for which existing controls such as permits are expected to resolve the impairment, and those needing a TMDL. Impaired waters compilations are also sometimes referred to as 303(d) lists; 303(d) lists generally include only waters for which TMDLs have not yet been developed. States will generally have associated, but separate lists of impaired waters for which TMDLs have already been established.

Implementation - period after development of SWMP, where the covered entity puts into effect the practices, tasks and other activities in their SWMP.

Individual SPDES Permit - means a SPDES permit issued to a single facility in one location in accordance with this Part (as distinguished from a *SPDES general permit*).

Industrial Activity - as defined by the SPDES Multi-Sector General Permit (GP-0-12-001).

Larger Common Plan of Development or Sale - means a contiguous area where multiple separate and distinct construction activities are occurring, or will occur, under one plan. The term "plan" in "larger common plan of development or sale" is broadly defined as any announcement or piece of documentation (including a sign, public notice or hearing, sales pitch, advertisement, drawing, permit application, State Environmental Quality Review Act Application, zoning request, computer design, etc.) or physical demarcation (including boundary signs, lot stakes, surveyor markings, etc.) indicating that construction activities may occur on a specific plot.

For discrete construction projects that are located within a larger common plan of development or sale that are at least 1/4 mile apart, each project can be treated as a separate plan of development or sale provided any interconnecting road, pipeline or utility project that is part of the same "common plan" is not concurrently being disturbed.

Low Impact Development - is a site design strategy with a goal of maintaining or replicating the predevelopment hydrologic regime through the use of design techniques to create a functionally equivalent hydrologic landscape. Hydrologic functions of storage, infiltration,

and ground water recharge, as well as the volume and frequency of discharges are maintained through the use of integrated and distributed micro scale stormwater retention and detention areas, reduction of impervious surfaces, and the lengthening of flow paths and runoff time. Other strategies include the preservation/protection of environmentally sensitive site features such as riparian buffers, wetlands, steep slopes, valuable (mature) trees, flood plains, woodlands and highly permeable soils. LID principles are based on controlling stormwater at the source by the use of micro scale controls that are distributed throughout the site. This is unlike conventional approaches that typically convey and manage runoff in large facilities located at the base of drainage areas. See also Green Infrastructure and Better Site Design.

Management Practices - See best management practices

Maximum Extent Practicable - is a technology-based standard established by Congress in the Clean Water Act '402(p)(3)(B)(iii). Since no precise definition of MEP exists, it allows for maximum flexibility on the part of MS4 operators as they develop their programs. (40CFR 122.2 See also: Stormwater Phase II Compliance Assistance Guide EPA 833-R-00-002, March 2000). When trying to reduce pollutants to the MEP, there must be a serious attempt to comply, and practical solutions may not be lightly rejected. If a covered entity chooses only a few of the least expensive methods, it is likely that MEP has not been met. On the other hand, if a covered entity employs all applicable BMPs except those where it can be shown that they are not technically feasible in the locality, or whose cost would exceed any benefit to be derived, it would have met the standard. MEP required covered entities to choose effective BMPs, and to reject applicable BMPs only where other effective BMPs will serve the same purpose, the BMPs would not be technically feasible, or the cost would be prohibitive.

Measurable Goals - are the goals of the SWMP that should reflect the needs and characteristics of the covered entity and the areas served by its small MS4. Furthermore, the goals should be chosen using an integrated approach that fully addresses the requirements and intent of the MCM. The assumption is that the program schedules would be created over a 5 year period and goals would be integrated into that time frame. For example, a larger MS4 could do an outfall reconnaissance inventory for 20% of the collection system every year so that every outfall is inspected once within the permit cycle

Municipal / Municipalities - referred to in the federal rule that describes the Phase II stormwater program includes not only the State's municipal governments (cities, towns, villages and counties), but any publicly funded entity that owns or operates a separate storm sewer system. Examples of other public entities that are included in this program include the State Department of Transportation, State University Campuses, federal and State prisons, State and federal hospitals, Thruway and Dormitory Authorities, public housing authorities, school and other special districts.

Municipal Separate Storm Sewer System - a conveyance or system of conveyances (including roads with drainage systems, municipal streets, catch basins, curbs, gutters, ditches, man-made channels, or storm drains):

- 1. owned or operated by a State, city, town, village, borough, county, parish, district, association, or other public body (created by or pursuant to State law) having jurisdiction over disposal of sewage, industrial wastes, stormwater, or other wastes, including special districts under State law such as a sewer district, flood control district or drainage district, or similar entity, or an Indian tribe or an authorized Indian tribal organization, or a designated and approved management agency under section 208 of the CWA, that discharges to surface waters of the State;
- 2. designed or used for collecting or conveying stormwater;
- 3. which is not a combined sewer; and
- 4. which is not part of a Publicly Owned Treatment Works (POTW) as defined at 40 CFR 122.2.

National Pollutant Discharge Elimination System - means the national system for the issuance of wastewater and stormwater permits under the Federal Water Pollution Control Act (Clean Water Act).

Non-traditional MS4s - state and federal prisons, office complexes, hospitals; state: transportation agencies; university campuses, public housing authorities, schools, other special districts.

Open Meetings Law - per Public Officers Law, Article 7, Open Meetings Law, Section 104, Public notice:

- 1. Public notice of the time and place of a meeting scheduled at least one week prior thereto shall be given to the news media and shall be conspicuously posted in one or more designated public locations at least seventy two hours before such meeting.
- 2. Public notice of the time and place of every other meeting shall be given, to the extent practicable, to the news media and shall be conspicuously posted in one or more designated public locations at a reasonable time prior thereto.
- 3. The public notice provided for by this section shall not be construed to require publication as a legal notice.
- 4. If videoconferencing is used to conduct a meeting, the public notice for the meeting shall inform the public that videoconferencing will be used, identify the locations for the meeting, and state that the public has the right to attend the meeting at any of the locations.

Operator - the person, persons or legal entity that is responsible for the small MS4, as indicated by signing the NOI to gain coverage for the MS4 under this *SPDES general permit*.

Outfall - is defined as any point where a municipally owned and operated separate storm sewer system discharges to either surface waters of the State or to another MS4. Outfalls

include discharges from pipes, ditches, swales, and other points of concentrated flow. However, areas of non-concentrated (sheet) flow which drain to surface waters of the State or to another MS4's system are not considered outfalls and should not be identified as such on the system map.

Pollutants of Concern - there are POCs that are primary (comprise the majority) sources of stormwater pollutants and others that are secondary (less likely).

- The POCs that are primarily of concern are: nitrogen, phosphorus, silt and sediment, pathogens, flow, and floatables impacting impaired waterbodies listed on the Priority Waterbody List known to come in contact with stormwater that could be discharged to that water body.
- The POCs that are secondarily of concern include but are not limited to petroleum hydrocarbons, heavy metals, and polycyclic aromatic hydrocarbons (PAHs), where stormwater or runoff is listed as the source of this impairment.
- The primary and secondary POCs can also impair waters not on the 303(d) list. Thus, it is important for the covered entity to assess known and potential POCs within the area served by their small MS4. This will allow the covered entity to address POCs appropriate to their MS4.

Qualified Professional - means a person that is knowledgeable in the principles and practices of stormwater management and treatment, such as a licensed Professional Engineer, Registered Landscape Architect or other Department endorsed individual(s). Individuals preparing SWPPPs that require the post-construction stormwater management practice component must have an understanding of the principles of hydrology, water quality management practice design, water quantity control design, and, in many cases, the principles of hydraulics in order to prepare a SWPPP that conforms to the Department's technical standard. All components of the SWPPP that involve the practice of engineering, as defined by the NYS Education Law (see Article 145), shall be prepared by, or under the direct supervision of, a professional engineer <u>licensed to practice in the State of New York.</u>

Reporting Date – means the end of the annual reporting period, March 9, as indicated in Part V.C.1.

Retrofit - means modifying or adding to existing infrastructure for the purpose of reducing pollutant loadings. Examples, some of which may not be effective for all pollutants, include:

Better site design approaches such as roof top disconnection, diversion of runoff to infiltration areas, soil de-compaction, riparian buffers, rain gardens, cisterns

Rehabilitation of existing storm sewer system by installation of standard stormwater treatment systems (ponds, wetlands, filtering, infiltration) or proprietary practices

Stabilize dirt roads (gravel, stone, water bar, check dam, diversion)

Conversion of dirt parking lots to pervious pavement, grassed or stone cover

Conversion of dry detention ponds to extended detention or wetland treatment systems

Retrofit by converting abandoned buildings to stormwater treatment systems

Retrofit of abandoned building to open space

Retrofit road ditches to enhance open channel design

Control the downstream effects of runoff from existing paved surfaces resulting in flooding and erosion in receiving waters

Control stream erosion by plunge pool, velocity dissipaters, and flow control devices for discharges from conveyance systems

Upgrade of an existing conveyance system to provide water quality and /or quantity control within the drainage structure

Section 303(d) Listed Waters - Section 303(d) is part of the federal CWA that requires the Department to periodically to prepare a list of all surface waters in the State for which beneficial uses of the water – such as for drinking, recreation, aquatic habitat, and industrial use – are impaired by pollutants. These are water quality-limited estuaries, lakes, and streams that fall short of state surface water quality standards, and are not expected to improve within the next two years. Refer to impaired waters for more information.

Single entity - An entity, formed in accordance with the applicable state and/or local legislation, with a legal authority and capacity (financial, resources, etc...) that gains coverage under the MS4 general permit to implement all or parts of the MS4 program within a jurisdiction on behalf of multiple MS4s in that geographic area.

Small MS4 - MS4 system within an urbanized area or other areas designated by the State.

SPDES general permit - means a SPDES permit issued pursuant to 6 NYCRR Part 750-1.21 authorizing a category of discharges.

Staff - actual employees of the covered entity or contracted entity.

State - means the State of New York.

State Pollutant Discharge Elimination System - means the system established pursuant to Article 17 of the ECL and 6 NYCRR Part 750 for issuance of permits authorizing discharges to the waters of the state.

Stormwater - means that portion of precipitation that, once having fallen to the ground, is in excess of the evaporative or infiltrative capacity of soils, or the retentive capacity of surface features, which flows or will flow off the land by surface runoff to waters of the state.

Stormwater Management Program - the program implemented by the covered entity. Covered entities are required at a minimum to develop, implement and enforce a SWMP designed to address POCs and reduce the discharge of pollutants from the small MS4 to the MEP, to protect water quality, and to satisfy the appropriate water quality requirements of the *ECL* and Clean Water Act. The SWMP must address the MCM described in Part VIII.

The SWMP needs to include measurable goals for each of the BMPs. The measurable goals will help the covered entities assess the status and progress of their program. The SWMP should:

- 1. describe the BMP / measureable goal;
- 2. identify time lines / schedules and milestones for development and implementation;
- include quantifiable goals to assess progress over time; and
- 4. describe how the covered entity will address POCs.

Guidance on developing SWMPs is available from the Department on its website. Examples of successful SWMPs and suggested measurable goals are also provided in EPA's Menu of BMPs available from its website. Note that this information is for guidance purposes only. An MS4 may choose to develop or implement equivalent methods equivalent to those made available by the Department and EPA to demonstrate compliance with the MCMs.

When creating the *SWMP*, the *covered entities* should assess activities already being performed that could help meet, or be modified to meet, permit requirements and be included in the *SWMP*. *Covered entities* can create their *SWMP* individually, with a group of other individual *covered entities* or a coalition of *covered entities*, or through the work of a third party entity.

Stormwater Management Program Plan- used by the covered entity to document developed, planned and implemented SWMP elements. The *SWMP plan* must describe how pollutants in stormwater runoff will be controlled. For previously unauthorized *small MS4s* seeking coverage, information included in the NOI should be obtained from the *SWMP plan*.

The SWMP plan is a separate document from the NOI and should not be submitted with the NOI or any annual reports unless requested.

The SWMP plan should include a detailed written explanation of all management practices, activities and other techniques the covered entity has developed, planned and implemented for their SWMP to address POCs and reduce pollutant discharges from their small MS4 to the MEP. The SWMP plan shall be revised to incorporate any new or modified BMPs or measurable goals.

Covered entities can create their SWMP plan individually, with a group of other individual covered entities or a coalition of covered entities, or through the work of a third party entity.

Documents to include are: applicable local laws, inter-municipal agreements and other legal authorities; staffing and staff development programs and organization charts; program budget; policy, procedures, and materials for each minimum measure; outfall and small MS4 system maps; stormwater management practice selection and measurable goals; operation and maintenance schedules; documentation of public outreach efforts and public comments; submitted construction site SWPPPs and review letters and construction site inspection reports.

The SWMP plan shall be made readily available to the covered entity's staff and to the public and regulators, such as Department and EPA staff. Portions of the SWMP plan, primarily policies and procedures, must be available to the management and staff of a covered entity that will be called upon to use them. For example, the technical standards and associated technical assistance documents and manuals for stormwater controls should be available to code enforcement officers, review engineers and planning boards. The local laws should be readily available to the town board and planning board. An integrated pest management program would have to be available to the parks department and the stormwater outfall and available sewer system mapping and catch basin cleaning schedule would have to be available to the department of public works.

Storm sewershed - the catchment area that drains into the storm sewer system based on the surface topography in the area served by the stormsewer. Adjacent catchment areas that drain to adjacent outfalls are not separate storm sewersheds.

Surface Waters of the State - shall be construed to include lakes, bays, sounds, ponds, impounding reservoirs, springs, rivers, streams, creeks, estuaries, marshes, inlets, canals, the Atlantic ocean within the territorial seas of the state of New York and all other bodies of surface water, natural or artificial, inland or coastal, fresh or salt, public or private (except those private waters that do not combine or effect a junction with natural surface or underground waters), which are wholly or partially within or bordering the state or within its jurisdiction. Waters of the state are further defined in 6 NYCRR Parts 800 to 941.

Storm sewers are not waters of the state unless they are classified in 6 NYCRR Parts 800 to 941. Nonetheless, a discharge to a storm sewer shall be regulated as a discharge at the point where the storm sewer discharges to waters of the state. Waste treatment systems, including treatment ponds or lagoons designed to meet the requirements of the Act and Environmental Conservation Law (other than cooling ponds as defined in 40 CFR 423.11(m)(see section 750 - 1.24) which also meet the criteria of this definition are not waters of the state. This exclusion applies only to manmade bodies of water which neither were originally created in waters of the State (such as a disposal area in wetlands) nor resulted from impoundment of waters of the state.

SWPPP - as defined per the NYS DEC SPDES General Permit for Stormwater Discharges from Construction Activity or NYS DEC SPDES Multi-Sector General Permit for Stormwater Associated with Industrial Activity.

Total Maximum Daily Load - A TMDL is the sum of the allowable loads of a single pollutant from all contributing point and nonpoint sources. It is a calculation of the maximum amount of a pollutant that a waterbody can receive and still meet water quality standards, and an allocation of that amount to the pollutant's sources. A TMDL stipulates wasteload allocations for point source discharges, load allocations for nonpoint sources, and a margin of safety.

Traditional Land Use Control MS4s - means a city, town or village with land use control authority.

Traditional Non-land Use Control MS4s - means any county agency without land use control.

Urbanized Area - is a land area comprising one or more places (central place(s)) and the adjacent densely settled surrounding area (urban fringe) that together have a residential population of at least 50,000 and an overall population density of at least 1,000 people per square mile, as defined by the US Bureau of Census. Outlines the extent of automatically regulated areas, often do not extend to the political boundaries of a city, town, or village. SWMPs are only required within the UA. However, the Department encourages covered entities to voluntarily extend their SWMP programs at least to the extent of the storm sewershed that flows into the UA or extend further to their entire jurisdiction. For ease of creation and administration of local laws, ordinances or other regulatory mechanisms, these should be created to apply to the full jurisdictional boundary of municipalities.

Water Quality Standard - means such measures of purity or quality for any waters in relation to their reasonable and necessary use as promulgated in 6 NYCRR Part 700 et seq.

Part XI. RE-OPENER CLAUSE

If there is evidence indicating that the stormwater discharges authorized by this permit cause or have the reasonable potential to cause or contribute to a violation of a water quality standard, the covered entity may be required at the Department 's sole discretion to obtain an individual SPDES permit or an alternative *SPDES general permit* or the permit may be modified. In addition, coverage under this permit could terminate, meaning the discharge must cease.

APPENDICES

APPENDIX 1. LIST OF NYS DEC REGIONAL OFFICES

<u>Region</u>	COVERING THE FOLLOWING COUNTIES:	DIVISION OF ENVIRONMENTAL PERMITS (DEP) PERMIT ADMINISTRATORS	DIVISION OF WATER (DOW) WATER (SPDES) PROGRAM
1	NASSAU AND SUFFOLK	50 CIRCLE ROAD STONY BROOK, NY 11790 TEL. (631) 444-0365	50 CIRCLE ROAD STONY BROOK, NY 11790-3409 Tel. (631) 444-0405
2	BRONX, KINGS, NEW YORK, QUEENS AND RICHMOND	1 Hunters Point Plaza, 47-40 21st St. Long Island City, NY 11101-5407 Tel. (718) 482-4997	1 HUNTERS POINT PLAZA, 47-40 21st St. LONG ISLAND CITY, NY 11101-5407 TEL. (718) 482-4933
3	DUTCHESS, ORANGE, PUTNAM, ROCKLAND, SULLIVAN, ULSTER AND WESTCHESTER	21 SOUTH PUTT CORNERS ROAD NEW PALTZ, NY 12561-1696 TEL. (845) 256-3059	100 HILLSIDE AVENUE, SUITE 1W WHITE PLAINS, NY 10603 TEL. (914) 428 - 2505
4	Albany, Columbia, Delaware, Greene, Montgomery, Otsego, Rensselaer, Schenectady and Schoharie	1150 NORTH WESTCOTT ROAD SCHENECTADY, NY 12306-2014 Tel. (518) 357-2069	1130 NORTH WESTCOTT ROAD SCHENECTADY, NY 12306-2014 TEL. (518) 357-2045
5	CLINTON, ESSEX, FRANKLIN, FULTON, HAMILTON, SARATOGA, WARREN AND WASHINGTON	1115 STATE ROUTE 86, Po Box 296 Ray Brook, NY 12977-0296 Tel. (518) 897-1234	232 GOLF COURSE ROAD, PO BOX 220 WARRENSBURG, NY 12885-0220 TEL. (518) 623-1200
6	HERKIMER, JEFFERSON, LEWIS, ONEIDA AND ST. LAWRENCE	STATE OFFICE BUILDING 317 WASHINGTON STREET WATERTOWN, NY 13601-3787 TEL. (315) 785-2245	STATE OFFICE BUILDING 207 GENESEE STREET UTICA, NY 13501-2885 TEL. (315) 793-2554
7	BROOME, CAYUGA, CHENANGO, CORTLAND, MADISON, ONONDAGA, OSWEGO, TIOGA AND TOMPKINS	615 ERIE BLVD. WEST SYRACUSE, NY 13204-2400 TEL. (315) 426-7438	615 ERIE BLVD. WEST SYRACUSE, NY 13204-2400 TEL. (315) 426-7500
8	CHEMUNG, GENESEE, LIVINGSTON, MONROE, ONTARIO, ORLEANS, SCHUYLER, SENECA, STEUBEN, WAYNE AND YATES	6274 EAST AVON-LIMA ROAD AVON, NY 14414-9519 TEL. (585) 226-2466	6274 EAST AVON-LIMA RD. AVON, NY 14414-9519 TEL. (585) 226-2466
9	ALLEGANY, CATTARAUGUS, CHAUTAUQUA, ERIE, NIAGARA AND WYOMING	270 MICHIGAN AVENUE BUFFALO, NY 14203-2999 TEL. (716) 851-7165	270 MICHIGAN AVE. BUFFALO, NY 14203-2999 TEL. (716) 851-7070

APPENDIX 2. IMPAIRED SEGMENTS AND PRIMARY POLLUTANTS OF CONCERN

APPENDIX 2 (CONTINUED) IMPAIRED SEGMENTS AND SECONDARY POLLUTANTS OF CONCERN

Albany Ann Lee (Shakers) Pond, Stump Pond phosphorus Phosphorus Basic Creek Reservoir phosphorus Phosphorus Bronx Van Cortlandt Lake phosphorus Bronx Bronx River, Lower pathogens Bronx Bronx River, Lower floatables pathogens Bronx Bronx River, Middle, and tribs pathogens Bronx Bronx River, Middle, and tribs floatables Bronx Westchester Creek floatables Bronx Hutchinson River, Lower, and tribs floatables Bronx Hutchinson River, Lower, and tribs pathogens Bronx Hutchinson River, Lower, and tribs pathogens Broome Susquehanna River, Lower, Main Stem Pathogens Broome Whitney Point Lake/Reservoir phosphorus Broome Park Creek and tribs pathogens Broome Whitney Point Lake Reservoir phosphorus Broome Beaver Lake phosphorus Little Sodus Bay phosphorus Cayuga Little Sodus Bay phosphorus Dayaga, Tompkins Owasco Inlet, Upper, and tribs phosphorus Cayuga, Tompkins Owasco Inlet, Upper, and tribs phosphorus Chautauqua Lake Erie (Dunkirk Harbor) pathogens Chautauqua Chautauqua Lake, South phosphorus Chautauqua Lower Cassadaga Lake phosphorus Chautauqua Lower Cassadaga Lake phosphorus Chautauqua Hake Piridley Lake phosphorus Chautauqua Hake Champlain, Main Lake, Morth phosphorus Chautauqua Findley Lake Phosphorus Chautauqua Findley Lake phosphorus Chautauqua Kake, Orth phosphorus Chautauqua Kake Champlain, Main Lake, Middle phosphorus Clinton Lake Champlain, Main Lake, Middle phosphorus Columbia Robinson Pond phosphorus Dutchess Hilliside Lake phosphorus Phosphorus Dutchess Hilliside Lake phosphorus Silt/sediment Dutchess Hilliside Lake phosphorus Phosphorus Dutchess Hall kill and tribs phosphorus		Edividity AND SECONDAIN I OLLOTAINIS O	
Bronx Van Cortlandt Lake phosphorus Bronx Bronx River, Lower pathogens Bronx Bronx River, Lower floatables Bronx Bronx River, Lower floatables Bronx Bronx River, Middle, and tribs pathogens Bronx Bronx River, Middle, and tribs floatables Bronx Bronx River, Middle, and tribs floatables Bronx Bronx River, Middle, and tribs floatables Bronx Hutchinson River, Lower, and tribs Floatables Bronx Hutchinson River, Lower, Main Stem Pathogens Broome Susquehanna River, Lower, Main Stem Pathogens Broome Whitney Point Lake/Reservoir phosphorus Broome Park Creek and tribs pathogens Broome Beaver Lake phosphorus Broome White Birch Lake phosphorus Cayuga Little Sodus Bay phosphorus Cayuga Owasco Lake pathogens Cayuga, Tompkins Owasco Inlet, Upper, and tribs phosphorus Chautauqua Lake Erie (Dunkirk Harbor) pathogens Chautauqua Chautauqua Lake, South phosphorus Chautauqua Chautauqua Lake, North phosphorus Chautauqua Chautauqua Lake, North phosphorus Chautauqua Chautauqua Lake, North phosphorus Chautauqua Findley Lake phosphorus Chautauqua Findley Lake phosphorus Ciinton Lake Champlain, Main Lake, Middle phosphorus Ciinton Lake Champlain, Main Lake, Middle phosphorus Ciinton Lake Champlain, Main Lake, Middle phosphorus Clumbia Robinson Pond phosphorus Dutchess Hilliside Lake phosphorus Dutchess Pall Kill and tribs phosphorus	COUNTY	WATERBODY NAME	POLLUTANT
Bronx Bronx Bronx River, Lower pathogens Bronx Bronx River, Lower pathogens Bronx Bronx River, Lower floatables Bronx Bronx River, Middle, and tribs pathogens Bronx Bronx River, Middle, and tribs floatables Bronx Westchester Creek floatables Bronx Hutchinson River, Lower, and tribs Floatables Bronx Hutchinson River, Lower, and tribs pathogens Broome Susquehanna River, Lower, Main Stem Pathogens Broome Whitney Point Lake/Reservoir phosphorus Broome Park Creek and tribs pathogens Broome Beaver Lake phosphorus Broome Beaver Lake phosphorus Cayuga Little Sodus Bay phosphorus Cayuga Unittle Sodus Bay phosphorus Cayuga Owasco Lake pathogens Cayuga, Tompkins Owasco Inlet, Upper, and tribs phosphorus Chautauqua Lake Erie (Dunkirk Harbor) pathogens Chautauqua Chadakoin River and tribs phosphorus Chautauqua Chautauqua Lake, South phosphorus Chautauqua Chautauqua Lake, North phosphorus Chautauqua Bear Lake phosphorus Chautauqua Lower Cassadaga Lake phosphorus Chautauqua Findley Lake phosphorus Chautauqua Findley Lake phosphorus Chautauqua Findley Lake phosphorus Clinton Lake Champlain, Main Lake, North phosphorus Clinton Lake Champlain, Main Lake, North phosphorus Clinton Lake Champlain, Main Lake, Middle phosphorus Clinton Great Chazy River, Lower, Main Stem silt/sediment Columbia Robinson Pond phosphorus Dutchess Hilliside Lake phosphorus Dutchess Wappinger Lakes phosphorus Dutchess Pall Kill and tribs	Albany	Ann Lee (Shakers) Pond, Stump Pond	phosphorus
Bronx Bronx River, Lower pathogens Bronx Bronx River, Lower floatables Bronx Bronx River, Middle, and tribs pathogens Bronx Bronx River, Middle, and tribs floatables Bronx Bronx River, Middle, and tribs floatables Bronx Westchester Creek floatables Bronx Hutchinson River, Lower, and tribs Floatables Broome Susquehanna River, Lower, Main Stem Pathogens Broome Whitney Point Lake/Reservoir phosphorus Broome Park Creek and tribs pathogens Broome Beaver Lake phosphorus Broome White Birch Lake phosphorus Cayuga Little Sodus Bay phosphorus Cayuga Cowasco Lake pathogens Cayuga, Tompkins Owasco Inlet, Upper, and tribs phosphorus Chautauqua Lake Erie (Dunkirk Harbor) pathogens Chautauqua Chautauqua Lake, South phosphorus Chautauqua Chautauqua Lake, South phosphorus Chautauqua Chautauqua Lake, South phosphorus Chautauqua Chautauqua Lake, North phosphorus Chautauqua Bear Lake phosphorus Chautauqua Findley Lake phosphorus Clinton Lake Champlain, Main Lake, Morth phosphorus Clinton Lake Champlain, Main Lake, Middle phosphorus Clinton Lake Champlain, Main Lake, Middle phosphorus Clinton Great Chazy River, Lower, Main Stem silt/sediment Columbia Robinson Pond phosphorus Delaware Cannonsville Reservoir phosphorus Dutchess Hilliside Lake phosphorus Dutchess Pall Kill and tribs phosphorus	Albany	Basic Creek Reservoir	phosphorus
Bronx Bronx River, Lower floatables Bronx Bronx River, Middle, and tribs pathogens Bronx Bronx River, Middle, and tribs floatables Bronx Bronx River, Middle, and tribs floatables Bronx Westchester Creek floatables Bronx Hutchinson River, Lower, and tribs Floatables Brome Susquehanna River, Lower, Main Stem Pathogens Broome Whitney Point Lake/Reservoir phosphorus Broome Park Creek and tribs pathogens Broome Beaver Lake phosphorus Broome Beaver Lake phosphorus Broome White Birch Lake phosphorus Cayuga Little Sodus Bay phosphorus Cayuga Cayuga Owasco Lake pathogens Cayuga, Tompkins Owasco Inlet, Upper, and tribs phosphorus Chautauqua Lake Erie (Dunkirk Harbor) pathogens Chautauqua Chadakoin River and tribs phosphorus Chautauqua Chautauqua Lake, South phosphorus Chautauqua Chautauqua Lake, North phosphorus Chautauqua Bear Lake phosphorus Chautauqua Lower Cassadaga Lake phosphorus Chautauqua Findley Lake phosphorus Chautauqua Findley Lake phosphorus Chenango Unadilla River, Lower, Main Stem pathogens Clinton Lake Champlain, Main Lake, North phosphorus Clinton Great Chazy River, Lower, Main Stem sitt/sediment Columbia Robinson Pond phosphorus Delaware Cannonsville Reservoir phosphorus Dutchess Hillside Lake phosphorus Dutchess Wappinger Lakes sitt/sediment Dutchess Fall Kill and tribs phosphorus	Bronx	Van Cortlandt Lake	phosphorus
Bronx Bronx River, Middle, and tribs pathogens Bronx Bronx River, Middle, and tribs floatables Bronx Westchester Creek floatables Bronx Hutchinson River, Lower, and tribs Floatables Bronx Hutchinson River, Lower, and tribs Floatables Brome Susquehanna River, Lower, Main Stem Pathogens Broome Whitney Point Lake/Reservoir phosphorus Broome Park Creek and tribs pathogens Broome Beaver Lake phosphorus Broome White Birch Lake phosphorus Cayuga Little Sodus Bay phosphorus Cayuga Owasco Lake pathogens Cayuga, Tompkins Owasco Inlet, Upper, and tribs phosphorus Chautauqua Lake Erie (Dunkirk Harbor) pathogens Chautauqua Chautauqua Lake, South phosphorus Chautauqua Chautauqua Lake, North phosphorus Chautauqua Chautauqua Lake, North phosphorus Chautauqua Chautauqua Lake, North phosphorus Chautauqua Lower Cassadaga Lake phosphorus Chautauqua Findley Lake phosphorus Chautauqua Findley Lake phosphorus Chenango Unadilla River, Lower, Main Stem pathogens Clinton Lake Champlain, Main Lake, North phosphorus Clinton Great Chazy River, Lower, Main Stem silt/sediment Columbia Robinson Pond phosphorus Columbia Robinson Pond phosphorus Delaware Cannonsville Reservoir phosphorus Dutchess Wappinger Lakes silt/sediment Dutchess Wappinger Lakes silt/sediment Dutchess Fall Kill and tribs phosphorus	Bronx	Bronx River, Lower	pathogens
Bronx Bronx River, Middle, and tribs floatables Bronx Westchester Creek floatables Bronx Hutchinson River, Lower, and tribs Floatables Broome Susquehanna River, Lower, Main Stem Pathogens Broome Whitney Point Lake/Reservoir phosphorus Broome Park Creek and tribs pathogens Broome Beaver Lake phosphorus Broome White Birch Lake phosphorus Cayuga Little Sodus Bay phosphorus Cayuga Owasco Lake pathogens Cayuga, Tompkins Owasco Inlet, Upper, and tribs phosphorus Chautauqua Lake Erie (Dunkirk Harbor) pathogens Chautauqua Chautauqua Lake, South phosphorus Chautauqua Chautauqua Lake, North phosphorus Chautauqua Chautauqua Lake, North phosphorus Chautauqua Lower Cassadaga Lake phosphorus Chautauqua Findley Lake phosphorus Chautauqua Findley Lake phosphorus Chautauqua Findley Lake phosphorus Clinton Lake Champlain, Main Lake, North phosphorus Clinton Great Chazy River, Lower, Main Stem phosphorus Clinton Great Chazy River, Lower, Main Stem sit/sediment Columbia Robinson Pond Columbia Robinson Pond Columbia Robinson Pond Clintos Hilliside Lake phosphorus Dutchess Wappinger Lakes Sit/sediment Dutchess Fall Kill and tribs	Bronx	Bronx River, Lower	floatables
Bronx Hutchinson River, Lower, and tribs Floatables Brome Susquehanna River, Lower, Main Stem Pathogens Broome Whitney Point Lake/Reservoir phosphorus Broome Park Creek and tribs pathogens Broome Beaver Lake phosphorus Broome White Birch Lake phosphorus Cayuga Little Sodus Bay phosphorus Cayuga Owasco Lake pathogens Cayuga, Tompkins Owasco Inlet, Upper, and tribs phosphorus Chautauqua Lake Erie (Dunkirk Harbor) pathogens Chautauqua Chadakoin River and tribs phosphorus Chautauqua Chautauqua Lake, South phosphorus Chautauqua Chautauqua Lake, North phosphorus Chautauqua Chautauqua Lake, North phosphorus Chautauqua Lake Principal Lake phosphorus Chautauqua Chautauqua Lake, North phosphorus Chautauqua Chautauqua Lake, North phosphorus Chautauqua Lower Cassadaga Lake phosphorus Chautauqua Findley Lake phosphorus Chautauqua Findley Lake phosphorus Chenango Unadilla River, Lower, Main Stem pathogens Clinton Lake Champlain, Main Lake, North phosphorus Clinton Lake Champlain, Main Lake, Middle phosphorus Clinton Great Chazy River, Lower, Main Stem silt/sediment Columbia Robinson Pond phosphorus Delaware Cannonsville Reservoir phosphorus Dutchess Hillside Lake phosphorus Dutchess Wappinger Lakes silt/sediment Dutchess Fall Kill and tribs	Bronx	Bronx River, Middle, and tribs	pathogens
Bronx Hutchinson River, Lower, and tribs Floatables Broome Susquehanna River, Lower, Main Stem Pathogens Broome Whitney Point Lake/Reservoir phosphorus Broome Park Creek and tribs pathogens Broome Beaver Lake phosphorus Broome White Birch Lake phosphorus Cayuga Little Sodus Bay phosphorus Cayuga Owasco Lake pathogens Cayuga, Tompkins Owasco Inlet, Upper, and tribs phosphorus Chautauqua Lake Erie (Dunkirk Harbor) pathogens Chautauqua Chautauqua Lake, South phosphorus Chautauqua Chautauqua Lake, North phosphorus Chautauqua Elower Cassadaga Lake phosphorus Chautauqua Findley Lake phosphorus Chautauqua Findley Lake phosphorus Cheanago Unadilla River, Lower, Main Stem pathogens Clinton Lake Champlain, Main Lake, North phosphorus Clinton Lake Champlain, Main Lake, Middle phosphorus Clinton Great Chazy River, Lower, Main Stem silfsediment Columbia Robinson Pond phosphorus Cloumbia Robinson Pond phosphorus Delaware Cannonsville Reservoir phosphorus Dutchess Hillside Lake phosphorus Dutchess Wappinger Lakes silfsediment Dutchess Fall Kill and tribs	Bronx	Bronx River, Middle, and tribs	floatables
Broome Susquehanna River, Lower, Main Stem Pathogens Broome Whitney Point Lake/Reservoir phosphorus Broome Park Creek and tribs pathogens Broome Beaver Lake phosphorus Broome White Birch Lake phosphorus Cayuga Little Sodus Bay phosphorus Cayuga Owasco Lake pathogens Cayuga, Tompkins Owasco Inlet, Upper, and tribs phosphorus Chautauqua Lake Erie (Dunkirk Harbor) phosphorus Chautauqua Chadakoin River and tribs phosphorus Chautauqua Chautauqua Lake, South phosphorus Chautauqua Chautauqua Lake, North phosphorus Chautauqua Chautauqua Lake Phosphorus Chautauqua Lower Cassadaga Lake phosphorus Chautauqua Findley Lake phosphorus Chenango Unadilla River, Lower, Main Stem pathogens Clinton Lake Champlain, Main Lake, North phosphorus Clinton Casea Chautauqua phosphorus Clinton Lake Champlain, Main Lake, North phosphorus Clinton Careat Chazy River, Lower, Main Stem silt/sediment Columbia Robinson Pond phosphorus Clolumbia Kinderhook Lake phosphorus Delaware Cannonsville Reservoir phosphorus Dutchess Hillside Lake silt/sediment Dutchess Wappinger Lakes phosphorus Dutchess Fall Kill and tribs	Bronx	Westchester Creek	floatables
Broome Whitney Point Lake/Reservoir phosphorus Broome Park Creek and tribs pathogens Broome Beaver Lake phosphorus Broome White Birch Lake phosphorus Cayuga Little Sodus Bay phosphorus Cayuga Owasco Lake pathogens Cayuga, Tompkins Owasco Inlet, Upper, and tribs phosphorus Chautauqua Lake Erie (Dunkirk Harbor) pathogens Chautauqua Chautauqua Lake, South phosphorus Chautauqua Chautauqua Lake, South phosphorus Chautauqua Chautauqua Lake, North phosphorus Chautauqua Bear Lake phosphorus Chautauqua Lower Cassadaga Lake phosphorus Chautauqua Findley Lake phosphorus Chautauqua Findley Lake phosphorus Clinton Lake Champlain, Main Lake, North phosphorus Clinton Great Chazy River, Lower, Main Stem silt/sediment Columbia Robinson Pond phosphorus Delaware Cannonsville Reservoir phosphorus Dutchess Wappinger Lakes Dutchess Dutchess Fall Kill and tribs Dutchess Fall Kill and tribs	Bronx	Hutchinson River, Lower, and tribs	Floatables
Broome Park Creek and tribs pathogens Broome Beaver Lake phosphorus Broome White Birch Lake phosphorus Cayuga Little Sodus Bay phosphorus Cayuga Owasco Lake pathogens Cayuga, Tompkins Owasco Inlet, Upper, and tribs phosphorus Chautauqua Lake Erie (Dunkirk Harbor) pathogens Chautauqua Chadakoin River and tribs phosphorus Chautauqua Chautauqua Lake, South phosphorus Chautauqua Chautauqua Lake, North phosphorus Chautauqua Chautauqua Lake, North phosphorus Chautauqua Chautauqua Lake phosphorus Chautauqua Chautauqua Lake phosphorus Chautauqua Bear Lake phosphorus Chautauqua Lower Cassadaga Lake phosphorus Chautauqua Findley Lake phosphorus Chautauqua Findley Lake phosphorus Clainton Lake Champlain, Main Lake, North phosphorus Clinton Lake Champlain, Main Lake, Middle phosphorus Clinton Great Chazy River, Lower, Main Stem silt/sediment Columbia Robinson Pond phosphorus Delaware Cannonsville Reservoir phosphorus Dutchess Hillside Lake phosphorus Dutchess Wappinger Lakes silt/sediment Dutchess Wappinger Lakes silt/sediment Dutchess Silt/sediment Dutchess Fall Kill and tribs	Broome	Susquehanna River, Lower, Main Stem	Pathogens
Broome Beaver Lake phosphorus Broome White Birch Lake phosphorus Cayuga Little Sodus Bay phosphorus Cayuga Owasco Lake pathogens Cayuga, Tompkins Owasco Inlet, Upper, and tribs phosphorus Chautauqua Lake Erie (Dunkirk Harbor) pathogens Chautauqua Chadakoin River and tribs phosphorus Chautauqua Chautauqua Lake, South phosphorus Chautauqua Chautauqua Lake, North phosphorus Chautauqua Bear Lake phosphorus Chautauqua Lower Cassadaga Lake phosphorus Chautauqua Findley Lake phosphorus Chautauqua Findley Lake phosphorus Chenango Unadilla River, Lower, Main Stem pathogens Clinton Lake Champlain, Main Lake, North phosphorus Clinton Great Chazy River, Lower, Main Stem silt/sediment Columbia Robinson Pond phosphorus Delaware Cannonsville Reservoir phosphorus Dutchess Wappinger Lakes Dutchess Wappinger Lakes Dutchess Fall Kill and tribs	Broome	Whitney Point Lake/Reservoir	phosphorus
Broome White Birch Lake phosphorus Cayuga Little Sodus Bay phosphorus Cayuga Owasco Lake pathogens Cayuga, Tompkins Owasco Inlet, Upper, and tribs phosphorus Chautauqua Lake Erie (Dunkirk Harbor) pathogens Chautauqua Chadakoin River and tribs phosphorus Chautauqua Chautauqua Lake, South phosphorus Chautauqua Chautauqua Lake, North phosphorus Chautauqua Bear Lake phosphorus Chautauqua Lower Cassadaga Lake phosphorus Chautauqua Middle Cassadaga Lake phosphorus Chautauqua Findley Lake phosphorus Chenango Unadilla River, Lower, Main Stem pathogens Clinton Lake Champlain, Main Lake, North phosphorus Clinton Great Chazy River, Lower, Main Stem silt/sediment Columbia Robinson Pond phosphorus Columbia Kinderhook Lake phosphorus Delaware Cannonsville Reservoir phosphorus Dutchess Wappinger Lakes phosphorus Dutchess Wappinger Lakes silt/sediment Dutchess Fall Kill and tribs	Broome	Park Creek and tribs	pathogens
Cayuga Little Sodus Bay phosphorus Cayuga Owasco Lake pathogens Cayuga, Tompkins Owasco Inlet, Upper, and tribs phosphorus Chautauqua Lake Erie (Dunkirk Harbor) pathogens Chautauqua Chadakoin River and tribs phosphorus Chautauqua Chautauqua Lake, South phosphorus Chautauqua Chautauqua Lake, North phosphorus Chautauqua Bear Lake phosphorus Chautauqua Lower Cassadaga Lake phosphorus Chautauqua Middle Cassadaga Lake phosphorus Chautauqua Findley Lake phosphorus Chautauqua Findley Lake phosphorus Cheanago Unadilla River, Lower, Main Stem pathogens Clinton Lake Champlain, Main Lake, North phosphorus Clinton Great Chazy River, Lower, Main Stem silt/sediment Columbia Robinson Pond phosphorus Columbia Kinderhook Lake phosphorus Delaware Cannonsville Reservoir phosphorus Dutchess Wappinger Lakes phosphorus Dutchess Wappinger Lakes silt/sediment Dutchess Fall Kill and tribs	Broome	Beaver Lake	phosphorus
Cayuga, Tompkins Owasco Inlet, Upper, and tribs phosphorus Chautauqua Lake Erie (Dunkirk Harbor) pathogens Chautauqua Chadakoin River and tribs phosphorus Chautauqua Chautauqua Lake, South Chautauqua Chautauqua Lake, North phosphorus Chautauqua Chautauqua Lake, North phosphorus Chautauqua Chautauqua Lake Chautauqua Lower Cassadaga Lake phosphorus Chautauqua Middle Cassadaga Lake phosphorus Chautauqua Findley Lake Chenango Unadilla River, Lower, Main Stem Clinton Lake Champlain, Main Lake, North phosphorus Clinton Clinton Clinton Great Chazy River, Lower, Main Stem silt/sediment Columbia Robinson Pond Phosphorus Columbia Robinson Pond Phosphorus Delaware Cannonsville Reservoir Dutchess Wappinger Lakes Dutchess Wappinger Lakes Silt/sediment Dutchess Fall Kill and tribs	Broome	White Birch Lake	phosphorus
Cayuga, Tompkins Owasco Inlet, Upper, and tribs phosphorus Chautauqua Lake Erie (Dunkirk Harbor) pathogens Chautauqua Chadakoin River and tribs phosphorus Chautauqua Chautauqua Lake, South phosphorus Chautauqua Chautauqua Lake, North phosphorus Chautauqua Bear Lake phosphorus Chautauqua Lower Cassadaga Lake phosphorus Chautauqua Middle Cassadaga Lake phosphorus Chautauqua Findley Lake phosphorus Chenango Unadilla River, Lower, Main Stem pathogens Clinton Lake Champlain, Main Lake, North phosphorus Clinton Great Chazy River, Lower, Main Stem silt/sediment Columbia Robinson Pond phosphorus Columbia Kinderhook Lake phosphorus Delaware Cannonsville Reservoir phosphorus Dutchess Wappinger Lakes phosphorus Dutchess Wappinger Lakes silt/sediment Dutchess Fall Kill and tribs	Cayuga	Little Sodus Bay	phosphorus
Chautauqua Lake Erie (Dunkirk Harbor) pathogens Chautauqua Chadakoin River and tribs phosphorus Chautauqua Chautauqua Lake, South phosphorus Chautauqua Chautauqua Lake, North phosphorus Chautauqua Bear Lake phosphorus Chautauqua Lower Cassadaga Lake phosphorus Chautauqua Middle Cassadaga Lake phosphorus Chautauqua Findley Lake phosphorus Chautauqua Findley Lake phosphorus Chenango Unadilla River, Lower, Main Stem pathogens Clinton Lake Champlain, Main Lake, North phosphorus Clinton Great Chazy River, Lower, Main Stem silt/sediment Columbia Robinson Pond phosphorus Columbia Kinderhook Lake phosphorus Delaware Cannonsville Reservoir phosphorus Dutchess Hillside Lake phosphorus Dutchess Wappinger Lakes phosphorus Dutchess Wappinger Lakes silt/sediment Dutchess Fall Kill and tribs	Cayuga	Owasco Lake	pathogens
Chautauqua Chadakoin River and tribs phosphorus Chautauqua Chautauqua Lake, South phosphorus Chautauqua Chautauqua Lake, North phosphorus Chautauqua Bear Lake phosphorus Chautauqua Lower Cassadaga Lake phosphorus Chautauqua Middle Cassadaga Lake phosphorus Chautauqua Findley Lake phosphorus Chautauqua Findley Lake phosphorus Chenango Unadilla River, Lower, Main Stem pathogens Clinton Lake Champlain, Main Lake, North phosphorus Clinton Great Chazy River, Lower, Main Stem silt/sediment Columbia Robinson Pond phosphorus Columbia Kinderhook Lake phosphorus Delaware Cannonsville Reservoir phosphorus Dutchess Hillside Lake phosphorus Dutchess Wappinger Lakes phosphorus Dutchess Fall Kill and tribs phosphorus	Cayuga, Tompkins	Owasco Inlet, Upper, and tribs	phosphorus
Chautauqua Chautauqua Lake, South phosphorus Chautauqua Chautauqua Lake, North phosphorus Chautauqua Bear Lake phosphorus Chautauqua Lower Cassadaga Lake phosphorus Chautauqua Middle Cassadaga Lake phosphorus Chautauqua Findley Lake phosphorus Chautauqua Findley Lake phosphorus Chenango Unadilla River, Lower, Main Stem pathogens Clinton Lake Champlain, Main Lake, North phosphorus Clinton Lake Champlain, Main Lake, Middle phosphorus Clinton Great Chazy River, Lower, Main Stem silt/sediment Columbia Robinson Pond phosphorus Columbia Kinderhook Lake phosphorus Delaware Cannonsville Reservoir phosphorus Dutchess Hillside Lake phosphorus Dutchess Wappinger Lakes phosphorus Dutchess Wappinger Lakes silt/sediment Dutchess Fall Kill and tribs phosphorus	Chautauqua	Lake Erie (Dunkirk Harbor)	pathogens
Chautauqua Chautauqua Lake, North phosphorus Chautauqua Bear Lake phosphorus Chautauqua Lower Cassadaga Lake phosphorus Chautauqua Middle Cassadaga Lake phosphorus Chautauqua Findley Lake phosphorus Chenango Unadilla River, Lower, Main Stem pathogens Clinton Lake Champlain, Main Lake, North phosphorus Clinton Lake Champlain, Main Lake, Middle phosphorus Clinton Great Chazy River, Lower, Main Stem silt/sediment Columbia Robinson Pond phosphorus Columbia Kinderhook Lake phosphorus Delaware Cannonsville Reservoir phosphorus Dutchess Hillside Lake phosphorus Dutchess Wappinger Lakes phosphorus Dutchess Wappinger Lakes silt/sediment Dutchess Fall Kill and tribs phosphorus	Chautauqua	Chadakoin River and tribs	phosphorus
ChautauquaBear LakephosphorusChautauquaLower Cassadaga LakephosphorusChautauquaMiddle Cassadaga LakephosphorusChautauquaFindley LakephosphorusChenangoUnadilla River, Lower, Main StempathogensClintonLake Champlain, Main Lake, NorthphosphorusClintonLake Champlain, Main Lake, MiddlephosphorusClintonGreat Chazy River, Lower, Main Stemsilt/sedimentColumbiaRobinson PondphosphorusColumbiaKinderhook LakephosphorusDelawareCannonsville ReservoirphosphorusDutchessHillside LakephosphorusDutchessWappinger LakesphosphorusDutchessWappinger Lakessilt/sedimentDutchessFall Kill and tribsphosphorus	Chautauqua	Chautauqua Lake, South	phosphorus
Chautauqua Lower Cassadaga Lake phosphorus Chautauqua Middle Cassadaga Lake phosphorus Chautauqua Findley Lake phosphorus Chenango Unadilla River, Lower, Main Stem pathogens Clinton Lake Champlain, Main Lake, North phosphorus Clinton Lake Champlain, Main Lake, Middle phosphorus Clinton Great Chazy River, Lower, Main Stem silt/sediment Columbia Robinson Pond phosphorus Columbia Kinderhook Lake phosphorus Delaware Cannonsville Reservoir phosphorus Dutchess Hillside Lake phosphorus Dutchess Wappinger Lakes phosphorus Dutchess Fall Kill and tribs phosphorus	Chautauqua	Chautauqua Lake, North	phosphorus
ChautauquaMiddle Cassadaga LakephosphorusChautauquaFindley LakephosphorusChenangoUnadilla River, Lower, Main StempathogensClintonLake Champlain, Main Lake, NorthphosphorusClintonLake Champlain, Main Lake, MiddlephosphorusClintonGreat Chazy River, Lower, Main Stemsilt/sedimentColumbiaRobinson PondphosphorusColumbiaKinderhook LakephosphorusDelawareCannonsville ReservoirphosphorusDutchessHillside LakephosphorusDutchessWappinger LakesphosphorusDutchessWappinger Lakessilt/sedimentDutchessFall Kill and tribsphosphorus	Chautauqua	Bear Lake	phosphorus
Chautauqua Findley Lake phosphorus Chenango Unadilla River, Lower, Main Stem pathogens Clinton Lake Champlain, Main Lake, North phosphorus Clinton Lake Champlain, Main Lake, Middle phosphorus Clinton Great Chazy River, Lower, Main Stem silt/sediment Columbia Robinson Pond phosphorus Columbia Kinderhook Lake phosphorus Delaware Cannonsville Reservoir phosphorus Dutchess Hillside Lake phosphorus Dutchess Wappinger Lakes phosphorus Dutchess Wappinger Lakes silt/sediment Dutchess Fall Kill and tribs phosphorus	Chautauqua	Lower Cassadaga Lake	phosphorus
Chenango Unadilla River, Lower, Main Stem pathogens Clinton Lake Champlain, Main Lake, North phosphorus Clinton Lake Champlain, Main Lake, Middle phosphorus Clinton Great Chazy River, Lower, Main Stem silt/sediment Columbia Robinson Pond phosphorus Columbia Kinderhook Lake phosphorus Delaware Cannonsville Reservoir phosphorus Dutchess Hillside Lake phosphorus Dutchess Wappinger Lakes phosphorus Dutchess Silt/sediment Dutchess Fall Kill and tribs phosphorus	Chautauqua	Middle Cassadaga Lake	phosphorus
Clinton Lake Champlain, Main Lake, North phosphorus Clinton Lake Champlain, Main Lake, Middle phosphorus Clinton Great Chazy River, Lower, Main Stem silt/sediment Columbia Robinson Pond phosphorus Columbia Kinderhook Lake phosphorus Delaware Cannonsville Reservoir phosphorus Dutchess Hillside Lake phosphorus Dutchess Wappinger Lakes phosphorus Dutchess Fall Kill and tribs phosphorus	Chautauqua	Findley Lake	phosphorus
Clinton Lake Champlain, Main Lake, Middle phosphorus Clinton Great Chazy River, Lower, Main Stem silt/sediment Columbia Robinson Pond phosphorus Columbia Kinderhook Lake phosphorus Delaware Cannonsville Reservoir phosphorus Dutchess Hillside Lake phosphorus Dutchess Wappinger Lakes phosphorus Dutchess Wappinger Lakes silt/sediment Dutchess Fall Kill and tribs phosphorus	Chenango	Unadilla River, Lower, Main Stem	pathogens
Clinton Great Chazy River, Lower, Main Stem silt/sediment Columbia Robinson Pond phosphorus Columbia Kinderhook Lake phosphorus Delaware Cannonsville Reservoir phosphorus Dutchess Hillside Lake phosphorus Dutchess Wappinger Lakes phosphorus Dutchess Fall Kill and tribs phosphorus	Clinton	Lake Champlain, Main Lake, North	phosphorus
Columbia Robinson Pond phosphorus Columbia Kinderhook Lake phosphorus Delaware Cannonsville Reservoir phosphorus Dutchess Hillside Lake phosphorus Dutchess Wappinger Lakes phosphorus Dutchess Wappinger Lakes silt/sediment Dutchess Fall Kill and tribs phosphorus	Clinton	Lake Champlain, Main Lake, Middle	phosphorus
Columbia Kinderhook Lake phosphorus Delaware Cannonsville Reservoir phosphorus Dutchess Hillside Lake phosphorus Dutchess Wappinger Lakes phosphorus Dutchess Wappinger Lakes silt/sediment Dutchess Fall Kill and tribs phosphorus	Clinton	Great Chazy River, Lower, Main Stem	silt/sediment
Delaware Cannonsville Reservoir phosphorus Dutchess Hillside Lake phosphorus Dutchess Wappinger Lakes phosphorus Dutchess Wappinger Lakes silt/sediment Dutchess Fall Kill and tribs phosphorus	Columbia	Robinson Pond	phosphorus
Dutchess Hillside Lake phosphorus Dutchess Wappinger Lakes phosphorus Dutchess Wappinger Lakes silt/sediment Dutchess Fall Kill and tribs phosphorus	Columbia	Kinderhook Lake	phosphorus
Dutchess Wappinger Lakes phosphorus Dutchess Wappinger Lakes silt/sediment Dutchess Fall Kill and tribs phosphorus	Delaware	Cannonsville Reservoir	phosphorus
Dutchess Wappinger Lakes silt/sediment Dutchess Fall Kill and tribs phosphorus	Dutchess	Hillside Lake	phosphorus
Dutchess Fall Kill and tribs phosphorus	Dutchess	Wappinger Lakes	phosphorus
	Dutchess	Wappinger Lakes	silt/sediment
Dutchess Rudd Pond phosphorus	Dutchess	Fall Kill and tribs	phosphorus
	Dutchess	Rudd Pond	phosphorus

COUNTY	WATERBODY NAME	POLLUTANT
Erie	Ellicott Creek, Lower, and tribs	phosphorus
Erie	Ellicott Creek, Lower, and tribs	silt/sediment
Erie	Ransom Creek, Lower, and tribs	pathogens
Erie	Ransom Creek, Upper, and tribs	pathogens
Erie	Beeman Creek and tribs	phosphorus
Erie	Beeman Creek and tribs	pathogens
Erie	Murder Creek, Lower, and tribs	phosphorus
Erie	Murder Creek, Lower, and tribs	pathogens
Erie	Two Mile Creek and tribs	pathogens
Erie	Two Mile Creek and tribs	floatables
Erie	Scajaquada Creek, Lower, and tribs	floatables
Erie	Scajaquada Creek, Lower, and tribs	pathogens
Erie	South Branch Smoke Cr, Lower, and tribs	phosphorus
Erie	South Branch Smoke Cr, Lower, and tribs	silt/sediment
Erie	Rush Creek and tribs	pathogens
Erie	Rush Creek and tribs	phosphorus
Erie	Little Sister Creek, Lower, and tribs	phosphorus
Erie	Little Sister Creek, Lower, and tribs	pathogens
Essex	Lake Champlain, Main Lake, South	phosphorus
Essex	Lake Champlain, South Lake	phosphorus
Genesee	Tonawanda Creek, Middle, Main Stem	phosphorus
Genesee	Tonawanda Creek, Middle, Main Stem	silt/sediment
Genesee	Tonawanda Creek, Upper, and minor tribs	silt/sediment
Genesee	Bowen Brook and tribs	phosphorus
Genesee	Little Tonawanda Creek, Lower, and tribs	silt/sediment
Genesee	Oak Orchard Cr, Upper, and tribs	phosphorus
Genesee	Black Creek, Upper, and minor tribs	phosphorus
Genesee	Bigelow Creek and tribs	phosphorus
Greene	Schoharie Reservoir	silt/sediment
Greene	Shingle Kill and tribs	pathogens
Greene	Sleepy Hollow Lake	silt/sediment
Herkimer	Unadilla River, Middle, and minor tribs	pathogens
Herkimer	Mohawk River, Main Stem	pathogens
Herkimer	Mohawk River, Main Stem	floatables
Herkimer	Steele Creek tribs	phosphorus
Herkimer	Steele Creek tribs	silt/sediment
Jefferson	Moon Lake	phosphorus
Kings	Coney Island Creek	pathogens
Kings	Coney Island Creek	floatables
Kings	Gowanus Canal	floatables
Kings	Hendrix Creek	nitrogen
Kings	Hendrix Creek	pathogens

COUNTY	WATERBODY NAME	POLLUTANT
Kings	Hendrix Creek	floatables
Kings	Paerdegat Basin	floatables
Kings	Mill Basin and tidal tribs	floatables
Lewis	Beaver River, Lower, and tribs	pathogens
Lewis	Beaver River, Lower, and tribs	floatables
Lewis	Mill Creek/South Branch, and tribs	phosphorus
Lewis	Mill Creek/South Branch, and tribs	pathogens
Livingston	Conesus Lake	phosphorus
Livingston	Jaycox Creek and tribs	phosphorus
Livingston	Jaycox Creek and tribs	silt/sediment
Livingston	Mill Creek and minor tribs	silt/sediment
Madison	Canastota Creek, Lower, and tribs	pathogens
Monroe	Rochester Embayment - West	pathogens
Monroe	Mill Creek and tribs	phosphorus
Monroe	Mill Creek and tribs	pathogens
Monroe	Shipbuilders Creek and tribs	phosphorus
Monroe	Shipbuilders Creek and tribs	pathogens
Monroe	Minor Tribs to Irondequoit Bay	phosphorus
Monroe	Minor Tribs to Irondequoit Bay	pathogens
Monroe	Thomas Creek/White Brook and tribs	phosphorus
Monroe	Buck Pond	phosphorus
Monroe	Long Pond	phosphorus
Monroe	Cranberry Pond	phosphorus
Monroe	Genesee River, Lower, Main Stem	phosphorus
Monroe	Genesee River, Lower, Main Stem	pathogens
Monroe	Genesee River, Lower, Main Stem	silt/sediment
Monroe	Genesee River, Middle, Main Stem	phosphorus
Monroe	Black Creek, Lower, and minor tribs	phosphorus
Nassau	Long Island Sound, Nassau County	pathogens
Nassau	Long Island Sound, Nassau County	nitrogen
Nassau	Manhasset Bay, and tidal tribs	pathogens
Nassau	Manhasset Bay, and tidal tribs	pathogens
Nassau	Hempstead Harbor, south, and tidal tribs	pathogens
Nassau	Glen Cove Creek, Lower, and tribs	pathogens
Nassau	Glen Cove Creek, Lower, and tribs	silt/sediment
Nassau	Dosoris Pond	pathogens
Nassau	Mill Neck Creek and tidal tribs	pathogens
Nassau	South Oyster Bay	pathogens
Nassau	East Bay	pathogens
Nassau	LI Tribs (fresh) to East Bay	phosphorus
Nassau	LI Tribs (fresh) to East Bay	silt/sediment
Nassau	Middle Bay	pathogens

COUNTY	WATERBODY NAME	POLLUTANT
Nassau	East Rockaway Inlet	pathogens
Nassau	Reynolds Channel, east	pathogens
Nassau	East Meadow Brook, Upper, and tribs	silt/sediment
Nassau	Hempstead Bay	
	† · · · · · · · · · · · · · · · · · · ·	Nitrogen
Nassau	Hempstead Bay	Pathogens
Nassau	Hempstead Lake	Phosphorus
Nassau	Grant Park Pond	Phosphorus
Nassau	Woodmere Channel	Pathogens
New York	East River, Lower	Floatables
New York	Harlem River	Floatables
Niagara	Bergholtz Creek and tribs	Phosphorus
Niagara	Bergholtz Creek and tribs	Pathogens
Oneida	Utica Harbor	Pathogens
Oneida	Utica Harbor	Floatables
Oneida	Mohawk River, Main Stem	Pathogens
Oneida	Mohawk River, Main Stem	Floatables
Oneida	Mohawk River, Main Stem	Pathogens
Oneida	Mohawk River, Main Stem	Floatables
Oneida	Ballou, Nail Creeks and tribs	Phosphorus
Oneida	Ninemile Creek, Lower, and tribs	Pathogens
Onondaga	Limestone Creek, Lower, and minor tribs	Pathogens
Onondaga	Seneca River, Lower, Main Stem	Pathogens
Onondaga	Onondaga Lake, northern end	Phosphorus
Onondaga	Onondaga Lake, southern end	pathogens
Onondaga	Onondaga Lake, southern end	phosphorus
Onondaga	Minor Tribs to Onondaga Lake	phosphorus
Onondaga	Minor Tribs to Onondaga Lake	pathogens
Onondaga	Bloody Brook and tribs	pathogens
Onondaga	Ley Creek and tribs	pathogens
Onondaga	Ley Creek and tribs	phosphorus
Onondaga	Onondaga Creek, Lower, and tribs	phosphorus
Onondaga	Onondaga Creek, Lower, and tribs	pathogens
Onondaga	Onondaga Creek, Middle, and tribs	silt/sediment
Onondaga	Onondaga Creek, Middle, and tribs	phosphorus
Onondaga	Onondaga Creek, Middle, and tribs	pathogens
Onondaga	Onondaga Creek, Upper, and minor tribs	silt/sediment
Onondaga	Harbor Brook, Lower, and tribs	phosphorus
Onondaga	Harbor Brook, Lower, and tribs	pathogens
Onondaga	Ninemile Creek, Lower, and tribs	phosphorus
Onondaga	Ninemile Creek, Lower, and tribs	pathogens
Ontario	Hemlock Lake Outlet and minor tribs	phosphorus
Ontario	Hemlock Lake Outlet and minor tribs	pathogens
		1 3

COUNTY	WATERBODY NAME	POLLUTANT
Ontario	Honeoye Lake	phosphorus
Ontario	Great Brook and minor tribs	phosphorus
Ontario	Great Brook and minor tribs	silt/sediment
Orange	Greenwood Lake	phosphorus
Oswego	Lake Neatahwanta	phosphorus
Otsego	Susquehanna River, Main Stem	pathogens
Putnam	Croton Falls Reservoir	phosphorus
Putnam	West Branch Reservoir	phosphorus
Putnam	Boyd Corners Reservoir	phosphorus
Putnam	Middle Branch Reservoir	phosphorus
Putnam	Lake Carmel	phosphorus
Putnam	Diverting Reservoir	phosphorus
Putnam	East Branch Reservoir	phosphorus
Putnam	Bog Brook Reservoir	phosphorus
Putnam	Oscawana Lake	phosphorus
Queens	Newtown Creek and tidal tribs	floatables
Queens	East River, Upper	floatables
Queens	East River, Upper	floatables
Queens	Flushing Creek/Bay	nitrogen
Queens	Flushing Creek/Bay	floatables
Queens	Little Neck Bay	pathogens
Queens	Alley Creek/Little Neck Bay Trib	floatables
Queens	Jamaica Bay, Eastern, and tribs	nitrogen
Queens	Jamaica Bay, Eastern, and tribs	pathogens
Queens	Jamaica Bay, Eastern, and tribs	floatables
Queens	Thurston Basin	floatables
Queens	Bergen Basin	Nitrogen
Queens	Bergen Basin	pathogens
Queens	Bergen Basin	floatables
Queens	Shellbank Basin	nitrogen
Queens	Spring Creek and tribs	pathogens
Queens	Spring Creek and tribs	floatables
Rensselaer	Snyders Lake	phosphorus
Richmond	Raritan Bay (Class SA)	pathogens
Richmond	Arthur Kill (Class I) and minor tribs	floatables
Richmond	Newark Bay	floatables
Richmond	Kill Van Kull	floatables
Richmond	Grasmere, Arbutus and Wolfes Lakes	phosphorus
Saratoga	Dwaas Kill and tribs	Phosphorus
Saratoga	Dwaas Kill and tribs	silt/sediment
Saratoga	Schuyler Creek and tribs	phosphorus
Saratoga	Schuyler Creek and tribs	pathogens

COUNTY	WATERBODY NAME	POLLUTANT
Saratoga	Lake Lonely	phosphorus
Saratoga	Tribs to Lake Lonely	Phosphorus
Saratoga	Tribs to Lake Lonely	pathogens
Schenectady	Collins Lake	phosphorus
Schoharie	Cobleskill Creek, Lower, and tribs	pathogens
Schoharie	Engleville Pond	phosphorus
Schoharie	Summit Lake	phosphorus
St.Lawrence	Black Lake Outlet/Black Lake	phosphorus
Steuben	Lake Salubria	phosphorus
Steuben	Smith Pond	phosphorus
Suffolk	Millers Pond	phosphorus
Suffolk	Beach/Island Ponds, Fishers Island	pathogens
Suffolk	Dering Harbor	pathogens
Suffolk	Tidal Tribs to Gr Peconic Bay, Northshr	pathogens
Suffolk	Mattituck (Marratooka) Pond	phosphorus
Suffolk	Mattituck (Marratooka) Pond	pathogens
Suffolk	Flanders Bay, West/Lower Sawmill	nitrogen
Suffolk	Meetinghouse/Terrys Creeks and tribs	nitrogen
Suffolk	Meetinghouse/Terrys Creeks and tribs	pathogens
Suffolk	Peconic River, Lower, and tidal tribs	nitrogen
Suffolk	Peconic River, Lower, and tidal tribs	pathogens
Suffolk	Scallop Pond	pathogens
Suffolk	Oyster Pond/Lake Munchogue	pathogens
Suffolk	Phillips Creek, Lower, and tidal tribs	pathogens
Suffolk	Quogue Canal	pathogens
Suffolk	Forge River, Lower and Cove	pathogens
Suffolk	Tidal tribs to West Moriches Bay	Nitrogen
Suffolk	Tidal tribs to West Moriches Bay	pathogens
Suffolk	Canaan Lake	silt/sediment
Suffolk	Canaan Lake	phosphorus
Suffolk	Nicoll Bay	pathogens
Suffolk	Lake Ronkonkoma	phosphorus
Suffolk	Lake Ronkonkoma	pathogens
Suffolk	Great Cove	pathogens
Tompkins	Cayuga Lake, Southern End	phosphorus
Tompkins	Cayuga Lake, Southern End	silt/sediment
Tompkins	Cayuga Lake, Southern End	pathogens
Ulster	Ashokan Reservoir	silt/sediment
Ulster	Esopus Creek, Upper, and minor tribs	silt/sediment
Warren	Lake George	silt/sediment
Warren	Tribs to L.George, Village of L George	silt/sediment
Warren	Huddle/Finkle Brooks and tribs	silt/sediment

COUNTY	WATERBODY NAME	POLLUTANT
Warren	Indian Brook and tribs	silt/sediment
Warren	Hague Brook and tribs	silt/sediment
Washington	Lake Champlain, South Bay	phosphorus
Washington	Tribs to L.George, East Shore	silt/sediment
Washington	Cossayuna Lake	phosphorus
Wayne	Blind Sodus Bay	phosphorus
Wayne	Port Bay	phosphorus
Westchester	Saw Mill River, Lower, and tribs	floatables
Westchester	New Croton Reservoir	phosphorus
Westchester	Upper New Croton/Muscoot Reservoir	phosphorus
Westchester	Amawalk Reservoir	phosphorus
Westchester	Lake Lincolndale	phosphorus
Westchester	Peach Lake	pathogens
Westchester	Peach Lake	phosphorus
Westchester	Titicus Reservoir	phosphorus
Westchester	Cross River Reservoir	phosphorus
Westchester	Lake Meahaugh	phosphorus
Westchester	Bronx River, Upper, and tribs	pathogens
Westchester	New Rochelle Harbor	pathogens
Westchester	New Rochelle Harbor	floatables
Westchester	Long Island Sound, Westchester Co	pathogens
Westchester	Long Island Sound, Westchester Co	nitrogen
Westchester	Larchmont Harbor	pathogens
Westchester	Larchmont Harbor	floatables
Westchester	Hutchinson River, Middle, and tribs	pathogens
Westchester	Mamaroneck Harbor	pathogens
Westchester	Mamaroneck Harbor	floatables
Westchester	Mamaroneck River, Lower	silt/sediment
Westchester	Mamaroneck River, Upper, and minor	silt/sediment
Westchester	Sheldrake River and tribs	phosphorus
Westchester	Sheldrake River and tribs	silt/sediment
Westchester	Milton Harbor	pathogens
Westchester	Milton Harbor	floatables
Westchester	Blind Brook, Lower	silt/sediment
Westchester	Blind Brook, Upper, and tribs	silt/sediment
Westchester	Port Chester Harbor	pathogens
Westchester	Port Chester Harbor	floatables
Westchester	Byram River, Lower	pathogens
Wyoming	Java Lake	phosphorus
Wyoming	Silver Lake	phosphorus
Oneida	Mohawk River, Main Stem	Copper
Westchester	Hutchinson River, Middle and tribs	Oil and Grease

APPENDIX 3. NEW YORK CITY WATERSHED EAST OF THE HUDSON RIVER WATERSHED MAP

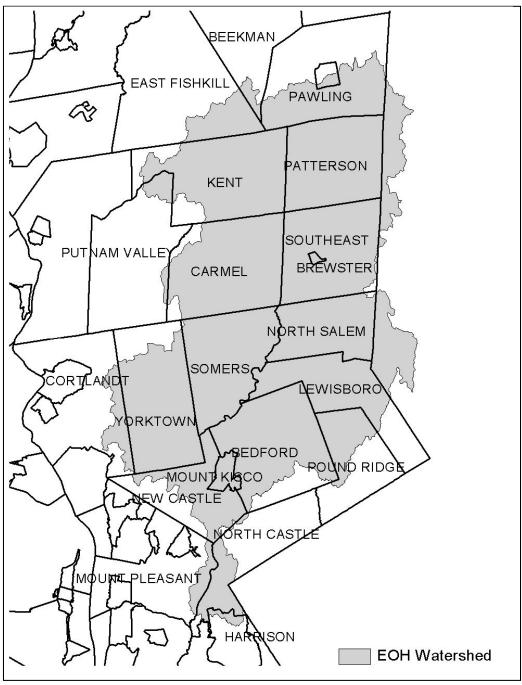


Figure 1. The requirements of watershed improvement strategies apply to the sewersheds within the shaded areas.

APPENDIX 4. ONONDAGA LAKE WATERSHED MAP CLAY CICERO NORTH SYRAGUSE, VAN BUREN LIVERPOOL SALINA MANIZUS EAST SYRACUSE SOLVA CAMIZZUS GEDDES SYRACUŞÉ ELBRIDGE **DEWITT** SKANÉATELES ONONDAGA LAFAYET)E OTISCO SPAFFORD TULLY Phosphorus Watershed PREBLE

Figure 2. The requirements of watershed improvement strategies apply to the sewersheds within the shaded areas.

APPENDIX 5. GREENWOOD LAKE WATERSHED MAP

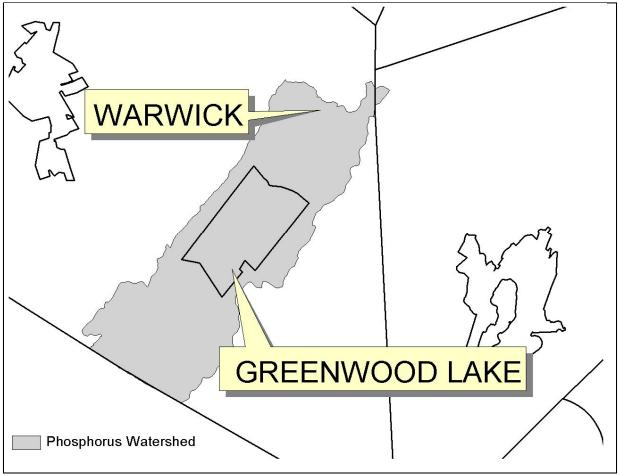


Figure 3. The requirements of watershed improvement strategies apply to the sewersheds within the shaded areas.

APPENDIX 6. OYSTER BAY WATERSHED MAP

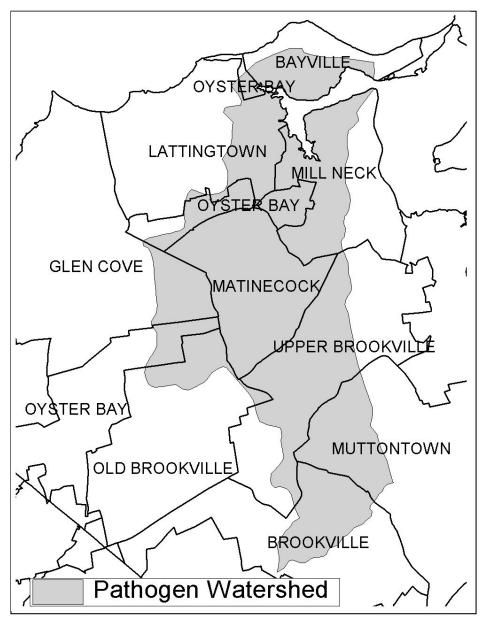


Figure 4. The requirements of watershed improvement strategies apply to the sewersheds within the shaded areas.

APPENDIX 7. PECONIC ESTUARY PATHOGEN WATERSHED MAP

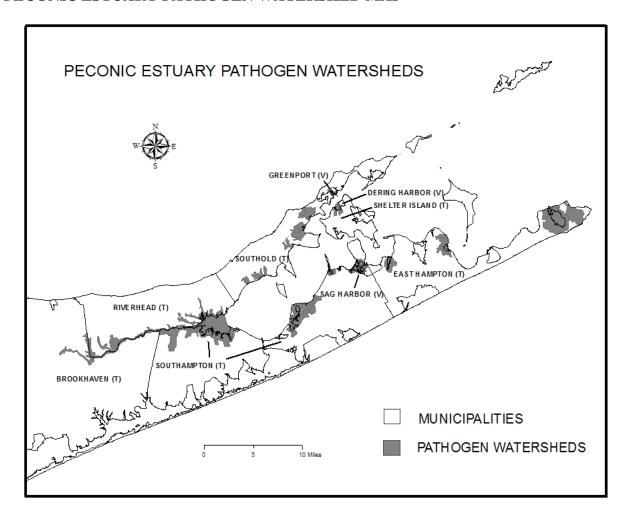


Figure 5. The requirements of watershed improvement strategies apply to the sewersheds within the shaded areas.

APPENDIX 8. PECONIC ESTUARY NITROGEN WATERSHED MAP

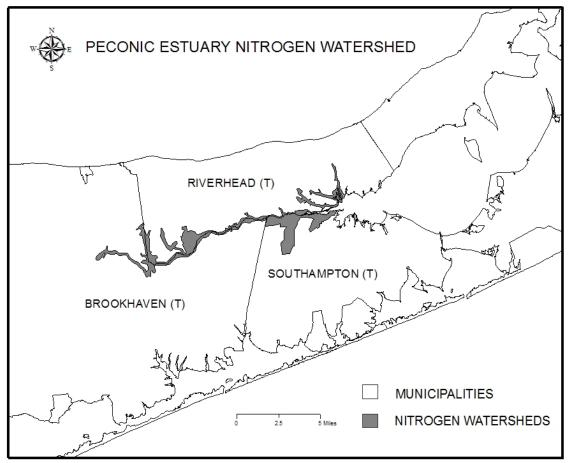


Figure 6. The requirements of watershed improvement strategies apply to the sewersheds within the shaded areas.

APPENDIX 9. THE 27 LONG ISLAND SHELLFISHING IMAPIRED EMBAYMENT MAP

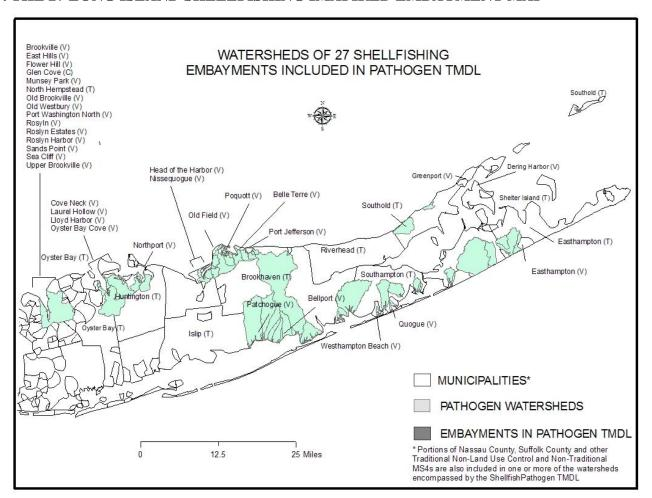


Figure 7. The requirements of watershed improvement strategies apply to the sewersheds within the shaded areas.

APPENDIX 10. LAKE OSCAWANA WATERSHED MAP

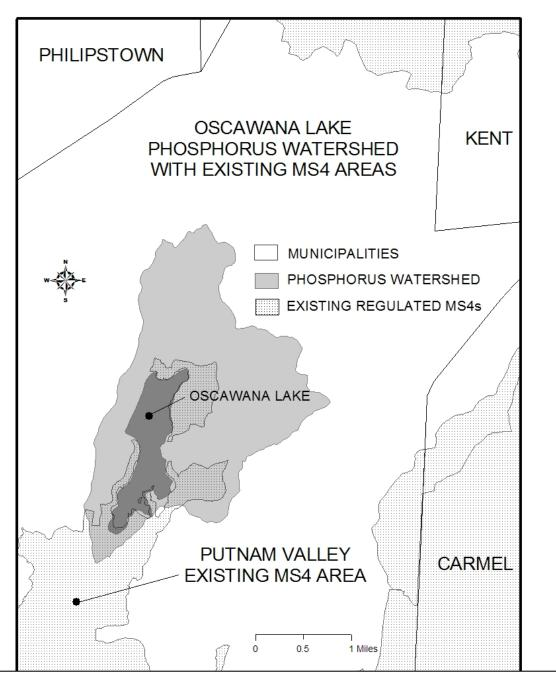


Figure 8. The requirements of watershed improvement strategies apply to the sewersheds within the shaded areas.